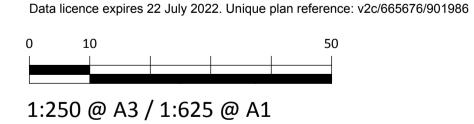
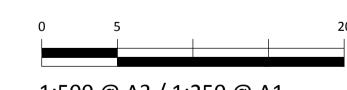


Produced on 22 July 2021 from the Ordnance Survey National Geographic Database and incorporating surveyed revision available at this date. This map shows the area bounded by 531273 181791,531415 181791,531415 181933,531273 181933,531273 181791 Reproduction in whole or part is prohibited without the prior permission of Ordnance Survey.

Crown copyright 2021. Supplied by copla ltd trading as UKPlanningMaps.com a licensed Ordnance Survey partner (100054135).







1:500 @ A3 / 1:250 @ A1

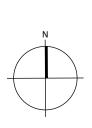
4 S A

KEY

Land within applicant ownership

Application site

info@4sarchitecture.co.uk www.4sarchitecture.co.uk



IVE VISIOII	Date	Description
-	10/09/2021	For Planning Approval
-	-	-
-	-	-
_	_	_

Status:	Planning
---------	----------

All dimensions in mm unless otherwise stated	
This drawing is to be read in conjunction with all relevant contract documents &	
engineer's drawings	
Do not scale from this drawing	
Report any errors, contradictions, & omissions to the architect as soon as possible	

This drawing and design work therein are the copyright of 4S Architecture Ltd.

Hatton Garden	21-02
Site Location Plan	P001
and Proposed Site Plan	
and Proposed Site Plan	PC
Scale : Varies	