

ADDTIONAL PHOTOS oF SITE AND SURROUNDINGS



Looking along side gap (north-west) between ground floor unit and boundary ball



Looking along side gap (south east)between ground floor unit and boundary ball

(boundary wall is on right)




(boundary wall is on left)



Looking on to rear elevation of Coach House (rear of street building) in residential use. Application site to left of page

Looking on to rear elevation of Coach House (rear of street building) in residential use. Application site to left of page



Gap behind rear elevation (North east elevation)