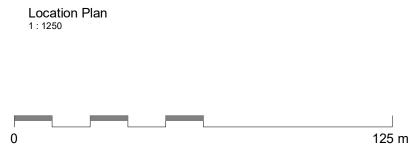
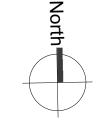


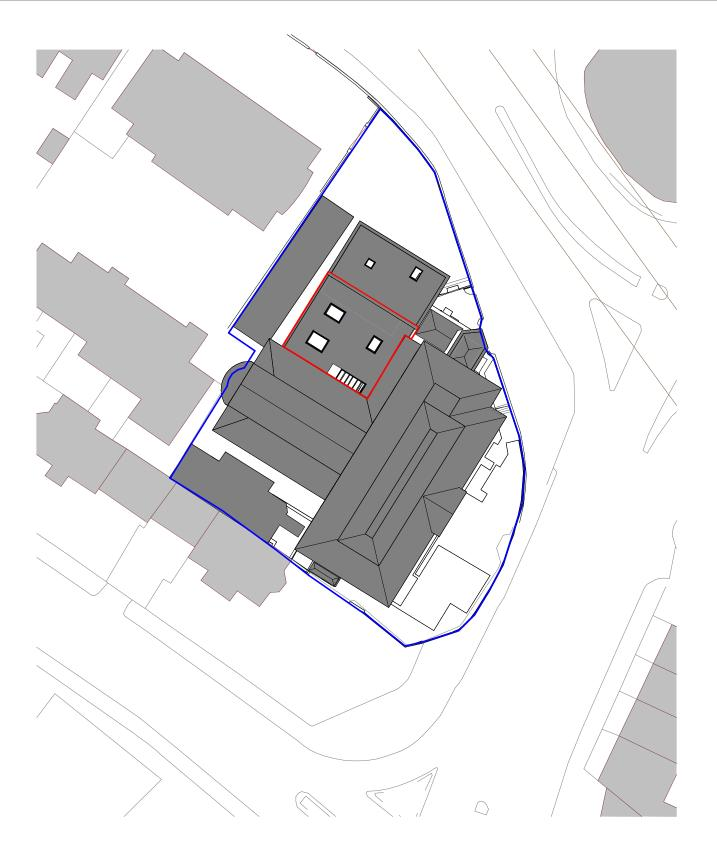
Ordnance Survey, (c) Crown Copyright 2021. All rights reserved. Licence number 100022432











date rev note

2120 Northbridge Prep School

Site ownership boundary

Site of proposal

Status:	Planning
Client:	Cognita
First Issue Date:	22/12/2021

Drawing: Block and Location Plan

Drawing Notes

Drawing Notes

Do not scale this drawing.

All dimensions must be checked on site discrepancies verified with the architect.

discrepancies verified with the architect.

3. Unless shown otherwise, all dimensions are I structural surfaces.

4. All work must comply with relevant building Stendards and Building Regulations requirement.

 All work must comply with relevant building Standards and Building Regulations requirem Drawing errors and omissions to be reported to architect.

THIS IS NOT A CONSTRUCTION DRAWING, IT IS UNSUITABLE FOR THE PURPOSE OF CONSTRUCTION AND MUST ON NO ACCOUNT BE USED AS SUCH.



MAP Architecture 144 Cambridge Heath Road London, E1 5QJ

As indicated @ A3

www.map-architecture.co.uk / tel: 020 7096 5007 email: studio@map-architecture.co.uk