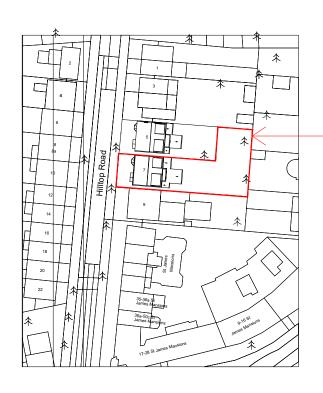

## OS MAP 1:1250 SCALE

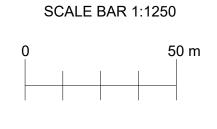


LAND LOCATION

Do not scale this drawing. All drawings are to	be
read in conjunction with a Measured Survey.	ı
Any discrepancies between these documents	
shall be brought to the attention of the archite	ct.
Drawings as instruments of service remain the	e
property of architect and are protected under	
common law copyright provisions.	
13 0 1	

эе	Rev	Date	Com
ct.	00	DEC 2020	
, L.			





Antonio Romeo
Architect
RAE, Ltd
72 Crowndale Road
London NW11TP
email: antonio@r-ae.com
Mobile: 07599 863122

Project title: Creation of external access steps in association with the approved Certificate of Lawful Development for Creation of a porch to the front elevation at 7 Hilltop Road, London NW6 2QA (Ref. CLD 2020/5166/P)

Drawing title: Land Location				
Client:	Mr Patel	Scale: 1:100 @A3		
Dwg no:	PA_039_01_A	Date: 12/2020		