Camden Planning Guidance

Design

March 2019



CPG Design

1	Introduction	3
2	Design Excellence	5
3	Heritage	17
4	Landscape and public realm	33
5	Alterations and extensions in non-residential development	51
6	Shopfronts	56
7	Designing safer environments	72
8	Storage and collection of recycling and waste	85
9	Building services equipment	93

1. Introduction

What is Camden Planning Guidance?

- 1.1 The Council has prepared this Camden Planning Guidance (CPG) on Design to support the policies in the Camden Local Plan 2017. This guidance is therefore consistent with the Local Plan and forms a Supplementary Planning Document (SPD) which is an additional "material consideration" in planning decisions.
- 1.2 This document should be read in conjunction with and within the context of the relevant policies in Camden's Local Plan, other Local Plan documents and other Camden Planning Guidance documents.
- 1.3 The Camden Planning Guidance covers a range of topics (such as housing, sustainability, amenity and planning obligations) and so all of the sections should be read in conjunction, and within the context of Camden's Local Plan.

Design quality in Camden

- 1.4 Camden is a diverse and dynamic borough with many attractive and historic neighbourhoods as well as both traditional and modern buildings of the highest quality. These are a significant reason that the borough is such a popular place to live, work and visit.
- 1.5 The borough has a rich architectural heritage, with a large proportion of the borough designated for its historic importance via 40 Conservation areas. Over 5,600 buildings and structures in Camden are nationally listed for their special historic interest and 53 of the Borough's squares are protected by the London Squares Preservation Act. Nearly 400 buildings are also locally listed.
- 1.6 It is important that new developments respond positively to the historic environment in Camden to contribute to its sense of place.
- 1.7 As well as conserving our rich heritage we should also contribute towards it by ensuring that we create equally high quality buildings and spaces in the borough which will be appreciated by future generations.
- 1.8 Camden's Local Plan policies D1 and D2 set out the need for and expectation for excellence in architecture and design in the borough, to maintain and secure a high quality environment.
- 1.9 The borough is home to several award-winning developments. Thus we expect development to be of the highest quality. Many of Camden's major developments have been nominated for awards. For recent best practice examples see Camden Design Awards.
- 1.10 This objective of achieving high quality design does not just concern new development or large-scale schemes, but also includes the replacement, extension or conversion of existing buildings. The detailed guidance contained within this section therefore considers a range of design related issues for both residential and commercial property and the

- spaces around them. For specific guidance on residential extensions see **CPG Altering and Extending your home.**
- 1.11 Furthermore Camden's Local plan policies also require high quality design in the borough to promote sustainability, inclusivity and health and wellbeing. Well-designed places can support and enable healthier lifestyles.

What does this guidance cover?

- 1.12 This guidance provides information on all types of detailed design issues within the borough and includes the following sections:
 - Introduction
 - Design excellence
 - Heritage
 - Extending and altering
 - Landscape design and public realm
 - Shopfronts
 - Designing safer environments
 - · Waste and recyclables storage
 - Building services equipment and plant
- 1.13 This guidance supports the following Local Plan policies:
 - · G1 Delivery and location of growth
 - C1 Health and wellbeing
 - C5 Safety and security
 - C6 Access for all
 - A1 Managing the impact of development
 - A2 Open space
 - A3 Biodiversity
 - D1 Design
 - D2 Heritage
 - D3 Shopfronts
 - T1 Prioritising walking, cycling and public transport
 - CC2 Adapting to climate change
 - CC5 Waste
- 1.14 It should be noted that the guidance covered in this section only forms part of the range of considerations that you should address when proposing new development. In addition to these specific design matters you should also consider wider issues such as cycle storage, residential space standards, wheelchair housing, designing in sustainability measures and impacts on neighbours. Further guidance on these, and other issues, can be found in Camden's Local Plan and associated Camden Planning Guidance.

2. Design Excellence

KEY MESSAGES

Camden is committed to excellence in design and schemes should consider:

- The context of a development and its surrounding area;
- · The design of the building itself
- The use and function of buildings;
- · Using good quality sustainable materials;
- Creating well connected public spaces and good quality public realm
- Opportunities for promoting health and wellbeing
- Opportunities for improving the character and quality of an area
- 2.1 High quality design makes a significant contribution to the success of a development, of a place and the community in which it is located. The design of the built environment affects many things including the way we use spaces and interact with each other, comfort and enjoyment, safety and security, our sense of inclusion and our health and well-being. In addition, high quality design across the borough contributes to achieving, a high-quality, sustainable environment for all in the community to live, work, play and relax.
- 2.2 The purpose of this guidance is to promote design excellence and to outline the ways in which developments can achieve high quality design.
- 2.3 This guidance primarily relates to Camden Local Plan policies D1
 Design and D2 Heritage. In accordance with these policies, high quality
 design and preserving and enhancing Camden's rich heritage should be
 at the heart of all development in the borough. This guidance provides
 further information on achieving high quality design. In accordance with
 Policy D1 of the Camden Local Plan, the Council will resist development
 of poor design that fails to take the opportunities available for improving
 the character and quality of an area and the way it functions.



When does this section apply?

- 2.4 This guidance applies to all development, whether involving new build, conversions, refurbishments, extensions or alterations. However, the implications for a proposal will vary greatly depending on the nature of the site, the proposed use, the scale of development, its interaction with surrounding sites, and existing buildings and structures on the site, including listed buildings.
- 2.5 Other sections in this Guidance relate to specific types of developments and relevant design matters, designing safer environments; extensions, including upward extensions; alterations and conversions; heritage; and shopfronts.

Promoting and achieving design excellence

- 2.6 Camden is committed to excellence in design. The Council is working with its partners to promote design excellence and improve public buildings, landscaping, open spaces and the street environment. Camden's commitment to seeking the highest design quality has resulted in a number of developments being recognised both nationally and London wide in design award schemes.
- 2.7 The borough contains many special and unique places, many of which are protected by conservation area status. Local Plan Policy D2 (Heritage) requires development schemes to improve the quality of buildings, landscaping and public spaces and the Council will not approve design which is inappropriate to its context or fails to improve the character of an area.
- 2.8 The Council's commitment to design is promoted through the bi-annual Camden Design Awards which acknowledge high quality and innovative design. We are also a promoter of the national Civic Trust Awards which are awarded to buildings judged to have made a positive cultural, social or economic contribution to the local community. More information on the Civic Trust Awards and the Camden Design Awards can be found at the following links: https://www.civictrustawards.org.uk/ and at www.camden.gov.uk

- 2.9 In order to achieve high quality design in the borough we require applicants to consider buildings in terms of:
 - context
 - height
 - accessibility
 - orientation
 - scale and massing
 - siting
 - · functionality and layout
 - detailing
 - materials

These issues apply to all aspects of a development, including buildings and other structures (e.g. substations, refuse or cycle storage), outdoor spaces, landscaping and access points and should be considered at an early stage of design, as these elements are often difficult to change at later stages.





Principles of high-quality design

2.10 Development should seek to achieve these principles of high-quality design:

Context and character

- Development should respond positively and sensitively to the existing context
- Development should integrate well with the existing character of a place, building and its surroundings

Accessible	Places should be accessible to all and easy to get to and move through (permeable)
	Development should connect well with existing places
Legible	New development and places should provide recognizable routes and promote active wayfinding
	New development should be legible and enable connectivity and effective movement between sites
Adaptable	Development should promote adaptability by being responsive to changing social, technological and economic conditions and community needs
	Development should be adaptable to future needs and responsive to use
Liveable	Development should be compatible with the surrounding area and be able to accommodate uses that work together and create viable places that respond to local needs
	Development should promote health and well- being
	Good design should contribute to making places better for people
	Good design should create safe environments
Sustainable	Development should promote sustainability and efficient resource consumption
	Development should make efficient use of the site
	Development should make use of good quality durable materials
High quality public realm	Public spaces should be designed to be attractive, safe, secure, uncluttered and accessible to all
Safe and secure	Developments should enable and support opportunities for passive surveillance

Developments should seek to create a sense of place and community

Understanding and responding to context

- 2.11 Good design should respond appropriately to the existing context by:
 - ensuring the scale of the proposal overall integrates well with the surrounding area
 - carefully responding to the scale, massing and height of adjoining buildings, the general pattern of heights in the surrounding area
 - positively integrating with and enhancing the character, history, archaeology and nature of existing buildings on the site and other buildings immediately adjacent and in the surrounding area, and any strategic or local views, vistas and landmarks. This is particularly important in conservation areas;
 - respecting and sensitively responding to the natural and physical features, both on and off the site. Movement of earth to and from and the around the site should be minimized to prevent any negative impact.
 - Natural features and site constraints to be considered when responding to context include, but are not limited to:
 - slope and topography
 - vegetation
 - biodiversity
 - habitats
 - waterways and drainage
 - wind, sunlight and shade, and
 - local pollutant sources
 - flood risk
 - slope instability
 - consider and achieve good connectivity to, from, around and through the site for people using all modes of transport, including pedestrians, cyclists, wheelchair users, those with visual impairments, people with pushchairs, and motorised vehicles.

Urban layout and townscape

- 2.12 The design of a building and/or groups of buildings should carefully consider accessibility and permeability between the development site and its surroundings:
 - new development should be designed to integrate well with the existing surrounding layout to create well connected places and spaces that complement one another
 - development should be designed to connect well with existing routes

- development layout should be designed to be flexible and adaptable for future uses
- the layout of places whether new or existing should be designed to respond positively to or improve where possible the prevailing layout
- development form and layout must also be appropriately designed to respond sensitively to the surrounding area with regard to density, scale and massing
- The layout of places whether existing or new should be considered in relation to:
 - Adjoining buildings
 - Streets and spaces
 - The topography
 - The general pattern of building heights in the surrounding area
 - Views
 - Vistas and landmarks into and outside of the development site

Building design: form, function, layout and detailed design

- 2.13 In addition to considering context, the design of a building and/or groups of buildings should:
 - take into account the proposed use, and the needs of the expected occupants of the buildings and other users of the site and development; and
 - provide clear indication of the proposed use/s. It is noted, however, that reuse of existing buildings, as well as the accommodation of possible future changes of use, can make this difficult; nevertheless buildings should be designed to be adaptable and flexible.
 - take into account both local and London wide strategic views, and particularly where the site is within a recognised strategic viewing corridor (as shown on the Policies Map):
 - consider the degree of openness of an area and open spaces, including gardens and views in and out of these spaces
 - seek to contribute to the character;
 - seek to provide visual interest for onlookers, from all aspects and distances. This will involve attention given to both form and detail;
 - consider opportunities for overlooking of the street and, where appropriate, provide windows, doors and other 'active' features at ground floor; and
 - carefully incorporate external facilities, such as renewable energy installations, access ramps, plant and machinery, waste storage facilities and shading devices into the design of the development. Careful consideration must be given to ensure that the facility does not harm the built environment.

Materials: contextual, durable and sustainable

- 2.14 Materials should form an integral part of the design process and should:
 - Be contextual the texture, colour, pattern and patina of materials can influence the impact and experience of buildings for users and the wider townscape. The quality of a well-designed building can easily be reduced by the use of poor quality or an unsympathetic palette of materials. Decisons on the materials used in a development scheme should be informed by those used in the local area.
 - Respond to existing heritage assets and features by relating to the character and appearance of the area, particularly in conservation areas or within the setting of listed buildings.
 - Be durable and fit for purpose it is important that robust materials that will weather well are used.
 - Be sustainable and environmentally friendly. We will encourage the use of re-used and recycled materials where possible and appropriate. Further guidance on the sustainable of use of materials is contained within CPG Energy efficiency and adaptation.

Sustainable design

- 2.15 The Council expects development to be sustainable in design and construction:
 - Development should seek to be durable and adaptable to reduce resource use over time to include effective layout of infrastructure servicing development.
 - The layout and design of buildings and planting can reduce energy and water use and mitigate against flooding, pollution and overheating.
 - Development should be durable and robust in construction to enable where appropriate, flexibility and adaptability over time to accommodate a range of uses.
 - Environmentally friendly materials, and well-designed building patterns and/or building forms that facilitate sustainable resource use and enable climate change mitigation are encouraged. Further details can be found in CPG Energy efficiency and adaptation.

Inclusive design

- 2.16 The Council will require that all development in the borough is inclusive and accessible for all:
 - Be contextual and respond to existing heritage assets and features by relating to the character and appearance of the area, particularly in conservation areas or within the setting of listed buildings
 - See CPG Access for further detailed guidance on achieving development that is inclusive and accessible for all.

Tall buildings

- 2.17 Camden does not allocate areas for tall buildings because of the borough's diverse and rich historical and architectural context. Tall buildings in Camden (i.e. those which are substantially taller than their neighbours and/or which significantly change the skyline) will be assessed against a range of design issues, including:
 - how the building relates to its surroundings, both in terms of how the base of the building fits in with the streetscape, and how the top of a tall building affects the skyline;
 - the contribution a building makes to pedestrian permeability and improved public accessibility;
 - the relationship between the building and hills and views;
 - the degree to which the building overshadows public spaces, especially open spaces and watercourses; and
 - the historic context of the building's surroundings.
- 2.18 What might be considered a tall building will vary according to the nature of the local area. For example, a ten storey building in a mainly two storey neighbourhood will be thought of as a tall building by those affected' (Historic England Advice Note 4, Tall Buildings, 2015)
- 2.19 Most of the tall buildings in the Borough are located within the Central Activity Zone (CAZ), covering the area immediately north of Euston Road southwards to Tottenham Court Road and Covent Garden. Outside of this area most of the tall buildings are confined to social housing estates built during the 1960s and 1970s with a few notable exceptions such as the Royal Hospital, Pond Street and Centre Heights, Finchley Road. Due to the prevalence of the Borough's heritage assets, all of Camden is considered to be sensitive to the development of tall buildings.
- 2.20 Policy D1 sets out the criteria against which proposals for tall buildings will be assessed. Key considerations relate to the integration of a building into its immediate context and impact on the public realm.
- 2.21 When integrating tall buildings, particularly those with a tower component, into existing or proposed new streets, the base of a building formed by a podium should relate to the prevailing height of other buildings forming the street frontage.
- 2.22 In addition to making a positive contribution to the public realm through the design of the base of the building, particular care should be taken to ensure that the design of upper parts of tall buildings minimise any impacts on local microclimates in terms of potential increases in wind speeds, wind turbulence and overshadowing. Furthermore careful consideration must be given to the impact of a proposal on the sky view and skyline from the public realm.
- 2.23 The Council will seek to maximise active frontages and the visual richness of the design of the base of any proposed tall building and how it integrates with the streetscape. Proposals should seek to provide

legible entrances and minimise the impact of any dead or blank frontages. Careful consideration should be given to the location of loading bays, vehicular entrances and servicing requirements on the public realm.

Designing and maintaining a high-quality public realm

- 2.24 The design of public spaces, and the materials used, is very important. The size, layout and materials used in the spaces around buildings will influence how people use them, and help to create spaces that are welcoming, attractive, safe and useful. They can also contribute to other objectives such as reducing the impact of climate change (e.g. the use of trees and planters to reduce run-off and provide shading), biodiversity, local food production and Sustainable Urban Drainage Systems (SUDs), and provide useful amenity space. In Conservation Areas there may be particular traditional approaches to landscaping/boundary treatments that should be respected in new designs.
- 2.25 The spaces around new developments should be considered at the same time as the developments themselves and hard / soft landscaping and boundary treatments should be considered as part of wider cohesive design. The landscaping and trees chapter in this CPG, and individual Conservation Area Appraisals, provide further guidance on this issue.
- 2.26 Public art can be a catalyst for improved environmental quality by upgrading and animating public space and enhancing local character and identity through helping create a sense of place. The Council will therefore encourage the provision of art and decorative features as an integral part of public spaces, where they are appropriate to their location and enhance the character and environment.
- 2.27 Public art can also serve as an emblem of civic pride or corporate image. It can further improve the marketability of a property and add to the process of urban regeneration. In this sense public art can be seen, both in the short and long term, to add value to a development and to enhance the visual quality of an area.
- 2.28 A new development, particularly one which is large enough to attract significant numbers of visitors or to change its context, may be expected to incorporate public art as part of the necessary measures proposed to enhance public spaces and the surrounding townscape. Public art initiatives may more appropriately be an integral part of the design and commissioning process for new development or through the creative management and use of spaces and facilities. Exceptionally they may need to be provided or funded either through the use of section 106 agreements or planning conditions. For further guidance on the use of public art in the urban design process please see CPG Artworks, statues and memorials available on the Council website.
- 2.29 It is important that public spaces and streets are maintained to a high standard and so, in line with the Local Implementation Plan, the Council will continue to undertake public space enhancement works through specifically targeted programmes. The Designing safer environments

chapter in this CPG provides more detailed guidance on the incorporation of safety and security considerations in public spaces.

Independent design review: building in design excellence


- 2.30 In accordance with Policies D1 and D2 of the Camden Local Plan, the Council expects and encourages design excellence in architecture and design within the Borough. Securing high quality development requires rigorous, early and effective dialogue between all those involved in the development process. Design review provides additional expert advice to inform the planning process. In line with the NPPF and in dialogue with design professionals, the Council aims to strengthen and expand the capacity for independent expert design review as part of the design process, via its Design Review Panel.
- 2.31 Developers and landowners will be encouraged to use design review as a useful mechanism for supporting the process of securing high quality design. This will be expected for development at all scales where appropriate. For more information about the Camden Design Review Panel please see the Council's website:

 https://www.camden.gov.uk/ccm/navigation/environment/planning-and-built-environment/camden-design-review-panel/
- 2.32 The Council recognises that in addition to its own review panel there are other design review services that developers may use, including (but not exclusive to):
 - In-house review panels
 - Design Council CABE

Ensuring high quality detailed design

- 2.33 In accordance with the National Planning Policy Framework and Policy D1, the Council is committed to securing high quality design. Good design is essential to creating successful places and this is indivisible from good planning. It is important that the design quality of a development is retained through to completion. In line with Council Policy and the London Plan, the Council will consider a number of mechanisms to facilitate design quality through the planning process which include:
 - the use of architect retention clauses in legal agreements where appropriate
 - requiring a sufficient level of design information, including key construction details provided as part of planning applications to ensure the quality of design can be maintained if a permitted scheme is subject to subsequent minor amendments
 - ensuring the wording of any planning permission granted, and associated conditions and/or legal agreement, provide clarity regarding the quality of design expected
 - detailed design sections and supporting information where appropriate will be required to illustrate a proposal

- what we expect to support applications
- getting detailed design upfront
- townscape experts on applications for major development



Design and Access Statements

- 2.34 Design and Access Statements are documents that explain the design ideas and rationale behind a scheme. They should show that you have thought carefully about how everyone, including disabled people, older people and children, will be able to use the places you want to build.
- 2.35 Design and Access Statements should include a written description and justification of the planning application and sometimes photos, maps and drawings may be useful to further illustrate the points made. The length and detail of a Design and Access Statement should be related to the related to the size and complexity of the scheme. A statement for a major development is likely to be much longer than one for a small scheme.
- 2.36 Design and Access Statements are required to accompany all planning, conservation and listed building applications, except in certain circumstances as set out on our website www.camden.gov.uk/planning. Our website also provides a template for Design and Access Statements and lists the information that each statement should contain. Further guidance on Access Statements in provided in CPG4 Protecting and improving quality of life (Access for all chapter).

Further supporting information – detailed design

- 2.37 Careful detailed design and details determine the success of buildings. Therefore, for new buildings, we will require supporting information on detailed design to ensure design quality (where appropriate and consistent with the scale and significance of the proposal) for example:
 - Details of specific building features e.g. window reveals, spandrels
 - Verified views
 - CGI's (supporting Computer Generated Imagery)
 - Visualisations

Further information

General	By Design: Urban Design in the Planning System – Towards Better Practice, DETR/CABE, 2000 Design and Access Statements; how to read, write and use them, CABE, 2007
Tall Buildings	Guidance on tall buildings, Historic England, 2015
Historic Environment	Understanding Place: Historic Area Assessments 2017; and Building in Context, English Heritage/CABE, 2002.
Streets and public realm	Manual for Streets, 2, 2010. Tfl Healthy Streets for London, 2017
Other	Landscape Institute Royal Institute of British Architects (RIBA); and Royal Institute of Chartered Surveyors (RICS).

3. Heritage

KEY MESSAGES

- Camden has a rich architectural heritage and we have a responsibility to preserve, and where possible, enhance these areas and buildings.
- The Council will only permit development within conservation areas that preserves and where possible enhances the character and appearance of the area.
- Our conservation area statements, appraisals and management plans contain further information and guidance on all the conservation areas.
- Most works to alter a listed building are likely to require listed building consent.
- The significance of 'Non-Designated Heritage Assets' (NDHAs) will be taken into account in decision-making.
- Historic buildings can and should address sustainability and accessibility.
- Heritage assets play an important role in the health and wellbeing of communities.
- 3.1 This section provides guidance on Camden's heritage assets (which include conservation areas, listed buildings and locally listed buildings), including what they are and the implications of their status and designation. This section also sets out details on how historic buildings can address sustainability and access for all.
- This section sets out further guidance on how we will apply Camden Local Plan Policy D1 Design and Policy D2 Heritage in order to protect and enhance the borough's heritage assets.

When does this section apply?

3.3 This guidance applies to all applications that may affect any element of the historic environment and therefore may require planning permission



or listed building consent.

General principles for the protection of heritage assets

Heritage asset: The National Planning Policy Framework defines a heritage asset as: "A building, monument, site, place, area or landscape identified as having a degree of significance meriting consideration in planning decisions, because of its heritage interest. It includes designated heritage assets and assets identified by the local planning authority (including local listing)."

3.4 As outlined in the NPPF, local planning authorities should not permit the loss of the whole or part of a heritage asset without taking all reasonable steps to ensure the new development will proceed after the loss has occurred. The Council will take a similar approach with regard to the protection of non-designated heritage assets. Non-designated heritage assets refer to heritage assets identified by the local planning authority on their Local List or during the planning process.

THE COUNCIL - will make a balanced judgment having regard to the scale of any harm or loss and the significance of the asset/s affected. We will take account of:

- The desirability of sustaining and enhancing the significance of any heritage asset/s and putting them to viable uses consistent with their conservation;
- The positive contribution that the conservation of heritage assets can make to sustainable communities including their economic vitality and health and wellbeing;
- The desirability of new development that affects heritage assets to preserve and enhance local character and distinctiveness.

APPLICANTS - will need to show how the significance of a heritage asset, including any contribution made by their setting, has been taken into consideration in the design of the proposed works. The level of detail required will be proportionate to the asset/s importance and no more than is sufficient to understand the potential impact of the proposal on the significance of the asset/s affected.

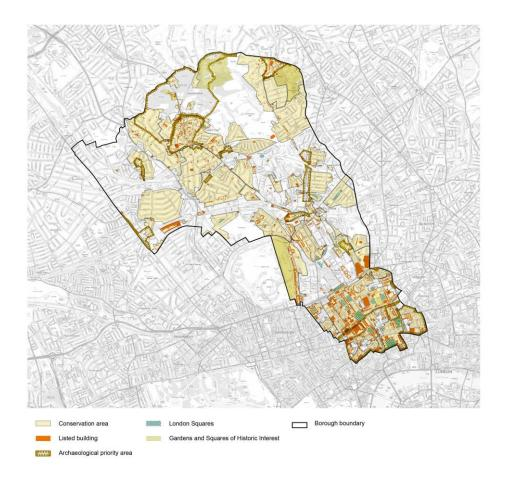
Conservation Areas

What is a conservation area?

3.5 A conservation area is defined in the Planning (Listed Buildings and Conservation Areas) Act 1990 as an area of special architectural or historic interest, the character or appearance of which it is desirable to preserve and, where possible, enhance. The National Planning Policy Framework (NPPF) identifies conservation areas as "heritage assets" and requires that proposals in conservation areas are assessed for their impacts on their historic significance. There are 40 conservation areas in Camden, which vary greatly in appearance, size, character and style

and these are identified on the <u>Camden Local Plan Policies Map</u> and shown on Figure 1 below.

Figure 1. Heritage and archaeological sites showing Conservation Areas



- 3.6 Conservation area designation is a way to recognise the importance of the quality of an area as a whole, as well as giving some protection to individual buildings within it. Conservation areas are not designated to stop all future development or change but to ensure that change is managed to conserve and where possible enhance the historic significance of the area as a whole.
- 3.7 Features that can contribute to an area's special character, quality, heritage value and interest and Conservation area status include:
 - · the architectural design and uses of the buildings
 - the layout and arrangement of buildings
 - the quality of open space and trees in the area
 - the street pattern
 - individual buildings of significance
 - street furniture

3.8 Further information on heritage is available on the 'Conservation and Design' section of the Council's website www.camden.gov.uk and on Historic England's website https://historicengland.org.uk/.

Effects of conservation area status

- 3.9 The Council will only permit development within conservation areas, and development affecting the setting of conservation areas, that preserves and where possible enhances the character and appearance of the area in lien with Local Plan policy D2 and the NPPF.
- 3.10 The Council has greater control over building work in conservation areas, including demolition, materials and detailed design. Planning permission may be required for alterations or extensions that would not normally need planning permission elsewhere, such as minor roof alterations, dormer windows, renewable energy installations or installation of a satellite dish. For more information on energy efficiency in buildings please see CPG Energy Efficiency and Adaptation.

Renewable energy technology: Renewable energy technologies generate energy from natural resources such as sunlight, wind, rain and heat in the ground, which are naturally replenished.

Demolition in conservation areas

3.11 When determining an application the Council will consider Policy D2
Heritage, the NPPF and our conservation area statements, appraisals
and management plans (see below). It is an offence to totally or
substantially demolish a building or structure in a conservation area
without first getting consent from the Council and we would not normally
allow their demolition without substantial justification, in accordance with
criteria set out in government policy and guidance including the NPPF, in
particular paragraphs 195-196 and 201.

Trees

3.12 Planning legislation makes special provision for trees in conservation areas. Prior to pruning or felling a tree in a conservation area you must provide the Council six weeks notice in writing. All trees that contribute to the character and appearance of a conservation area should be retained and protected. For further information on trees, please see our **CPG on Trees**.

Archaeology

3.13 Camden Local Plan policy D2 states that the Council will protect remains of archaeological importance by ensuring measures are taken to preserve them and their setting, proportionate to their significance. 13 archaeological priority areas are shown on Local Plan Map 4 and on the Policies Map adopted alongside the Plan. The Plan notes that these areas provide a general guide to locations of archaeological remains, but do not indicate every find site in the borough and therefore finds are likely both within and outside these areas.

3.14 As anticipated in the Local Plan, the archaeological priority areas have been reviewed and updated and the London Borough of Camden Archaeological Priority Areas Appraisal Study is due to be published by Historic England / the Greater London Archaeology Advisory Service (GLAAS) at the start of April 2019. Therefore applicants should refer to the updated study when undertaking archaeological assessments and refer to the Local Plan for the Council's approach to the protection of the



archaeological priority areas and archaeological finds in other parts of the borough.

Article 4 directions

- 3.15 A range of minor changes can be made to buildings without the need to apply for planning permission as these have a general permission through planning legislation. These changes are known as 'permitted development'. However, the character of a conservation area depends on the presence of specific original details and where these are lost the historic interest and attractive character of the area deteriorates.
- 3.16 In these situations the Council can issue a direction through Article 4 of the Town and Country Planning (General Permitted Development) Order 2015 (as amended).
- 3.17 An Article 4 Direction removes permitted development rights for a specific property or area and means a planning application has to be made for minor works that would not otherwise need one. The Council has introduced a number of Article 4 Directions, to protect Camden's heritage and important historic features.
- 3.18 Further information on Article 4 directions, including where they apply in Camden, is available on the 'Advice and help with planning applications' section of the Council's website www.camden.gov.uk and Historic England has some guidance on Article 4 Directions and Heritage, available at

https://historicengland.org.uk/advice/hpg/historicenvironment/article4directions/

Conservation area statements, appraisals and management plans

- 3.19 The Council has published a series of conservation area statements, appraisals and management plans that describe and set out our approach to preserving and enhancing the historic significance of each individual conservation area. These are available for download on our website <a href="https://example.com/here-new-management-plans-that-based-
- 3.20 Conservation area statements, appraisals and management plans help guide the design of development in conservation areas and the Council will take these into account when we assess planning applications in conservation areas.
- 3.21 Each conservation area statement, appraisal or management plan contains the following:
 - A summary of the location and the historical development of an area;
 - A description of its character;
 - An outline of the key issues and development pressures that are currently of concern;
 - The key policy framework for that particular conservation area, and specific guidance for it;
 - Identification of heritage assets and elements of the wider historic environment which give an area its historic significance; and
 - Identification of sites and features that have a negative impact on the conservation area, and
 - Identification of opportunities for enhancement of the area by redevelopment of a building or site.



Listed buildings

What is a listed building?

- 3.22 A listed building is defined in the Planning (Listed Buildings and Conservation Areas) Act 1990 as a structure or building of special architectural or historic interest. These are included along with nationally protected sites on the National Heritage List for England (NHLE) managed by Historic England. An online searchable database of the NHLE is available on the Historic England website at www.historicengland.org.uk. Listed buildings are identified as heritage assets within the Camden Local Plan and the Council is required to assess the impact that proposals to a listed building, or within their setting, may have on the historic significance of the building.
- 3.23 Listed buildings are graded according to their relative importance as either Grade I, Grade II* or Grade II. Grades I and II* are considered of outstanding architectural or historic interest and are of particularly great importance to the nation's heritage. The majority of listed buildings (about 94% nationally) are Grade II. However, the statutory controls on alterations apply equally to all listed buildings irrespective of their grade and cover the interior as well as the exterior and any object or structure fixed to or within their curtilage.

Listing description: The listing description contains details of a listed building's address, history, appearance and significance. These may help to identify what it is about the building that gives it its special historic interest.

3.24 Further information on listed buildings in Camden is available on our website www.camden.gov.uk

Alterations to listed buildings

- 3.25 Most works to alter a listed building are likely to require listed building consent and this is assessed on a case by case basis, taking into account the individual features of a building, its historic significance and the cumulative impact of small alterations. The listing description is not intended to be exhaustive and the absence of any particular feature in the description does not imply that it is not of significance, or that it can be removed or altered without consent. However, some more recent list descriptions do specifically mention items which are not part of the listing. Listed status also extends to any object or structure fixed to the listed building, and any object or structure within its curtilage which forms part of the land. You should contact the Council at the earliest opportunity to discuss proposals and to establish whether listed building consent is required.
- 3.26 Some 'like for like' repairs and maintenance do not require listed building consent. However, where these would involve the removal of historic

- materials or architectural features, or would have an impact on the special architectural or historic interest of a building, consent will be required. If in doubt applicants should contact the Council's duty planning service on tel: 0207 974 4444 for advice.
- 3.27 In assessing applications for listed building consent the Council has a statutory duty to have special regard to the desirability of preserving the building or its setting or any features of special architectural or historic interest which it possesses. We will consider the impact of proposals on the historic significance of the building, including its features, such as:
 - original and historic materials and architectural features;
 - original layout of rooms;
 - · structural integrity; and
 - character and appearance.
- 3.28 We will expect original or historic features to be retained and repairs to be in matching material. Proposals should seek to respond to the special historic and architectural constraints of the listed building, rather than significantly change them.
- 3.29 Applications for listed building consent should be fully justified and should demonstrate how proposals would affect the significance of a listed building and why the works or changes are desirable or necessary. In addition to listed building consent, some proposals may also require planning permission. These applications should be submitted together and will be assessed concurrently.
- 3.30 It is a criminal offence to undertake unauthorised works to a listed building, even if you are not aware the building is listed, and it could result in prosecution and a fine or imprisonment (or both).
- 3.31 Some works that are required in order to comply with the Building Regulations (e.g. inclusive access, energy efficiency) may have an impact on the historic significance of a listed building and will require listed building consent.

Inclusive access to listed buildings

- 3.32 It is important that everyone should have dignified and easy access to and within historic buildings, regardless of their level of mobility. With sensitive design, listed buildings can often be made more accessible, while still preserving and enhancing the character of the building.
- 3.33 For listed buildings and other heritage assets, the Council will balance the requirement to provide access with the interests of conservation and preservation. Sensitive design solutions that achieve access for all, to and within listed buildings, should be sought where it is practicable to do so. Further guidance is available in CPG Access and in the Historic England publication "Easy Access to Historic Buildings".

3.34 In order to support access for all, there are ways in which access can be provided to listed buildings that avoid removing features that contribute to their heritage significance and therefore their listing. Where features are retrofitted to a listed building in order to improve accessibility, care should be taken to ensure that any potential harm is appropriately prevented or mitigated.



Preventing harm to heritage assets

- 3.35 In accordance with Camden Local Plan policy H2 and the National Planning Policy Framework (NPPF) the Council will not permit the loss of or substantial harm to a designated heritage asset unless it can be demonstrated that the substantial harm or loss is necessary to achieve substantial public benefits that outweigh that harm or loss, or particular circumstances apply.
- 3.36 The Council will not permit development that results in harm that is less than substantial to the significance of a designated heritage asset unless the public benefits of the proposal outweigh that harm.

Harm

Historic England (in Conservation Principles, Policies and Guidance, 2008) define harm as:

Change for the worse, here primarily referring to the effect of inappropriate interventions on the heritage value of a place.

- 3.37 Substantial harm is a high test which may arise in a number of cases. In those cases where harm or loss is considered likely to be substantial, the Council will consider the relevant NPPF tests on levels of harm, heritage conservation as a public benefit in itself, optimum viable use, levels of harm and mitigating harm.
- 3.38 When considering the impact of a proposed development on the significance of a designated heritage asset, great weight should be given

- to the asset's conservation (and the more important the asset, the greater the weight should be). This is irrespective of whether any potential harm amounts to substantial harm, total loss or less than substantial harm to its significance.
- 3.39 Where there is evidence of deliberate neglect of, or damage to, a heritage asset, the deteriorated state of the heritage asset should not be taken into account in any decision.
- 3.40 Development permitted in a particular location or in close proximity to a proposed application site will not be considered to form a precedent for similar development elsewhere or in a similar location. Each heritage asset has its own special significance and therefore each application or assessment of a proposal will be based on its own merit.
- 3.41 As outlined by <u>Historic England Advice Note 1</u>, (Conservation Area Appraisal, Designation and Management, second edition, 2018) harm could include severing the last link to part of the history of an asset or between the asset and its original setting. Conversely, positive change could include the restoration of a building's plan form or an original designed landscape.

Consideration of cumulative impact

- 3.42 In assessing applications that affect heritage assets, the Council will, in addition to considering proposals on an individual basis, also consider whether changes could cumulatively cause harm to the overall heritage value and/or integrity of the relevant Conservation Area, Listed building or heritage asset.
- 3.43 As set out in <u>Historic England Advice Note 1</u> (second edition, 2018) the cumulative impact of incremental small-scale changes on a particular heritage asset may have as great an effect on its significance as a larger scale change. Where the significance of a heritage asset has been compromised in the past by unsympathetic development to the asset itself or its setting, the Council will consider whether additional change will further detract from, or can enhance, the significance of the asset in order to accord with the approach set out in the NPPF.
- 3.44 The Council recognises that changes to individual buildings, as well as groups of buildings such as terraces, can cumulatively cause harm to the character of conservation areas. We will therefore take cumulative impact into account when assessing a scheme's impact on conservation areas.

Integrating new development with heritage assets

- 3.45 It is important that all development proposed to a heritage asset or in close proximity to a heritage asset is informed by a thorough understanding of its sensitive context, the historic environment and the significance of the heritage asset and its setting.
- 3.46 The Council expects that development not only conserves and avoids harm but also takes opportunities to enhance or better reveal the

- significance of heritage assets and their settings. Development must respect local character and context and seek to enhance the character of an area where possible.
- 3.47 The Council has published a series of conservation area statements, appraisals, management plans and character studies that provide useful information and guidance on heritage assets, local context and how to achieve appropriate development in a historic context.

Non-Designated Heritage Assets (NDHAs)

- 3.48 Camden has a high quality historic environment which includes listed buildings, conservation areas, parks and gardens recognised for their important architectural or historic interest and many formal squares protected under the London Squares Preservation Act 1931. The Borough also has many attractive, historic, locally significant buildings and features which contribute to the distinctiveness of local areas, but which are not formally designated. The National Planning Policy Framework (NPPF) identifies these features as non-designated heritage assets (NDHAs).
- 3.49 Buildings make up the majority of these NDHAs, but street furniture, such as civil parish boundary markers, post boxes or cobbles, and historic natural landscape features such as green spaces, gardens and parks, can also be considered NDHAs. Often it is the commonplace things that give character to an area, but they may be overlooked because of their familiarity. Pubs, shops, places of meeting, places of worship, benches, statues, whether subtle or idiosyncratic, all contribute to the particular character of a place. They add depth of meaning and make a place special for local people, by acting as a visual marker for the local history, traditions, stories and memories that survive into the present day.

Identification of Non-designated Heritage Assets (NDHAs)

- 3.50 Non-designated heritage assets may either be identified as part of the planning process (e.g. pre-application process) or on Camden's Local List.
- 3.51 Assets of Community Value (ACVs) are not a heritage designation. However, an ACV listing does, nevertheless, give communities an increased chance to prevent the loss of a valued community asset such as a public house for example or other local facilities. This relates to the protection of a building, building use, structure or open space considered to have social and cultural significance.

Camden's Local List

3.52 Camden's Local List identifies non-designated heritage assets within the borough, providing information about their architectural, historic, townscape and / or social significance. It acts as a valuable resource to residents, developers and other interested parties alike, helping to ensure that the significance of any asset deemed a non-designated heritage asset is carefully considered by the Council in decision making.

3.53 In order to ensure that the identification of non-designated heritage assets is consistent and that their significance is properly considered, the selection criteria, set out below, were developed and adopted by the Council in November 2012.

Local List Criteria

To be considered for inclusion on the Local List nominations should satisfy a minimum of two criteria with at least one of them being either criteria 1 or 2.

CRITERION 1 - ARCHITECTURAL SIGNIFICANCE this includes assets that:

- a) demonstrate distinctive artistic, craftsmanship, design or landscaping qualities of merit (e.g. form, layout, proportions, materials, decoration); and/or
- are attributed to a locally known, architect, designer, gardener or craftsman and demonstrates quality of design, execution, and innovation; and/or
- c) exemplify a rare type or function which survives in anything like its original condition and form.

CRITERION 2 - HISTORICAL SIGNIFICANCE this includes assets that:

- a) demonstrate rare evidence of a particular phase or period of the area's history; and/or
- b) are associated with a locally important historic person, family or group; and/or
- c) are associated with a notable local historic event or movement.

Nominations under this criteria should retain physical attributes which are of key importance to their historical significance.

CRITERION 3 - TOWNSCAPE SIGNIFICANCE

This includes assets which play a key part in supporting the distinctive character of the local neighbourhood either as a landmark, for their aesthetic qualities, through promoting collective identity or group value.

CRITERION 4 - SOCIAL SIGNIFICANCE

- a) are associated with distinctive communal, commemorative, symbolic or spiritual significance; and/or
- b) are associated with locally distinctive literature, theatre, music or film etc.;

which have support from and are valued by a wider community or society. Nominations under this criteria should retain physical attributes which are of key importance to their social significance.

3.54 Camden's Local List can accessed online via the Local List webpage www.camden.gov.uk/locallist

3.55 The Local List will be periodically reviewed and updated, e.g. as new non-designated heritage assets are identified, or new information requires an existing item on the Local List to be amended.

Implications of being a non-designated heritage asset (NDHA)

3.56 Unlike proposals that will affect designated assets (such as statutorily Listed Buildings) being identified as a non-designated heritage asset (either identified on the Local List or as part of the planning process) does not automatically affect your permitted development rights. However if planning permission is required for any proposal that would either directly or indirectly affect the significance of a non-designated heritage asset (either on the Local List or not) then the Council will treat the significance of that asset as a material consideration when determining the application.

The Council will seek to protect non-designated heritage assets (NDHA). The effect of a proposal on the significance of a NDHA will be weighed against the public benefits of the proposal, balancing the scale of any harm or loss and the significance of the heritage asset, including guidance set out in section 3.4 of this document.

3.57 The use of Article 4 Direction/s to remove specific permitted development rights from buildings/features identified as non-designated heritage assets will be considered where it is deemed necessary and appropriate.

Non-designated heritage assets and Conservation Areas

- 3.58 The identification of NDHAs and the process of local heritage listing aims to focus attention on buildings/features which are considered to be locally significant but whose architectural and historic value is not formally recognised (and therefore do not currently benefit from protection as part of the planning process).
- 3.59 For this reason the focus of Camden's Local List is largely with buildings/features located outside designated conservation areas and does not include buildings that are identified as making a positive contribution to the character of a conservation area. However there may be exceptional circumstances where a building, landscape or feature is located within a conservation area but can still be considered for inclusion on the local list. An example might be a building which does not relate to the character or appearance of a conservation area but is of significance in its own right.
- 3.60 For information on conservation areas please refer to the section 3.16 in



this section and conservation area appraisals which are available on the Council's website.

Addressing sustainability in historic buildings

- 3.61 The Council recognises that the historic environment can play a role in reducing the impact of climate change. For example, reusing existing buildings can avoid the material and energy cost of new development. There are many ways to improve the efficiency and environmental impact of historic buildings, for example improving insulation, draught-proofing and integrating new energy-saving and renewable-energy technologies. We will seek to balance achieving higher environmental standards with protecting Camden's unique built environment (in accordance with Local Plan Policies CC1 Climate change adaptation and CC2 Adapting to climate change through promoting higher environmental standards and D2 Heritage.
- 3.62 More detailed guidance on how to modify buildings without compromising their significance is contained within CPG Energy Efficiency and Adaptation and CPG Water and Flooding. For further information see the links at the end of this chapter.

Heritage and health and wellbeing

- 3.63 Heritage plays an important part in our wellbeing and quality of life. Historic England promotes the positive impact that local heritage has on people's quality of life.
- 3.64 Heritage supports social cohesion and inclusion. People can develop much stronger, long-lasting connections with their communities through heritage conservation work.
- 3.65 Heritage improves places and local heritage makes areas a better place for people to live, work, learn and play.
- 3.66 For further information on Heritage and health and wellbeing see Historic England document, Heritage Counts, 2017.

Planning obligations relating to heritage assets

- 3.67 Many of the potential impacts of development on historic buildings and in archaeological priority and conservation areas can be covered through design and by conditions on the planning permission, for example the need to carry out surveys or the storage and restoration of artefacts. However, some objectives for building and area conservation or archaeology are unlikely to be satisfactorily controlled through a condition. In such cases, and where impacts are off-site or involve a particularly sensitive or a complex programme of works involving phasing, the Council may require implementation of these measures through a Section 106 Agreement. This should be in accordance with Policies D1 and D2 of the Local Plan.
- 3.68 Depending on the nature of the scheme, the Council may require a developer to:

- put measures in place so that work can be stopped if the developer finds some archaeological artefacts during construction;
- provide, implement and maintain a suitable historic landscape management plan;
- draw up a listed building or conservation maintenance, repair and/or management plan;
- provide and implement a restoration scheme for historic buildings and features perhaps to a set timescale and an agreed specification;
- provide and financially support an information centre including the resourcing of staff;
- carefully record, remove, store, display and maintain specifically identified artefacts or remnants from demolition as part of a new development or in another location;
- safeguard in perpetuity an area containing significant remains and incorporate it into the design of the scheme and allow and manage public access;
- undertake and complete specified works prior to implementation or occupation of any new or enabling development; and
- carry out related surveys.

Further information

Please refer to <u>Camden's Conservation Area statements</u>, <u>appraisals</u> <u>and management plans</u> for guidance on heritage features in particular conservation areas.

National Guidance

The Government's national policies on the historic environment are set out in:

National Planning Policy Framework (NPPF) section 16 Conserving and enhancing the historic environment – MHCLG, 2018
 https://www.gov.uk/government/publications/national-planning-policy-framework--2

Further guidance is is provided in:

 National Planning Practice Guidance - Conserving and enhancing the historic environment http://planningguidance.planningportal.gov.uk/blog/guidance/conserving-and-enhancing-the-historic-environment/

Historic England

http://www.historicengland.org.uk

Guidance on heritage assets:

 Historic England Advice Notes – https://historicengland.org.uk/advice/latest-guidance/

- Heritage at Risk Register Historic England https://historicengland.org.uk/advice/heritage-at-risk/
- Local Heritage Listing Historic England (2016)

Guidance on sustainability measures in heritage buildings:

- Energy Efficiency and Historic Buildings (Historic England guidance)
- Climate Change and the Historic Environment (Historic England guidance)
- Energy Saving Trust www.est.org.uk guidance on energy efficiency in buildings

4. Landscape and public realm

KEY MESSAGES

- Camden's trees and green spaces are integral to its character and their protection is important.
- Landscape design and green infrastructure should be fully integrated into the design of development proposals from the outset.
- Green infrastructure provides an important network of multifunctional green space that can provide a wide range of environmental and health and wellbeing benefits.
- High quality public realm must be inclusive and accessible and contribute to supporting and improving the character and quality of the borough's environment.
- 4.1 This section provides guidance on designing high quality landscapes and public realm in conjunction with development proposals to ensure an attractive, safe, accessible, sustainable, ecologically diverse and healthy environment for all. This includes the protection of trees and vegetation which are integral to maintaining a healthy, high quality environment in the borough. More detailed guidance on the protection of trees can be found in CPG Trees.
- 4.2 This section sets out:
 - how existing trees and landscape should be protected;
 - how new landscaping and public realm should be incorporated into developments;
 - considerations for specific landscaped areas and types of landscaping;
 - how opportunities for urban greening and improving the borough's green infrastructure should be maximized;
 - how new developments can contribute to the upgrade of and quality of the public realm.

When does this guidance apply?

- 4.3 This guidance applies to all proposals affecting or including landscape design on and around buildings and proposals relating to on and off site trees, and the creation of new public realm and townscape.
- 4.4 It sets out further guidance on how we will apply Camden Local Plan Policies D1 Design and D2 Heritage. It also provides guidance relevant to the implementation of other policies in particular:

- · G1 Delivery and location of growth
- C1 Health and wellbeing
- A2 Open Space
- A3 Biodiversity
- CC1 Climate change mitigation
- T1 Prioritising walking, cycling and public transport

Landscaping and green infrastructure

- 4.5 The green landscape of the Borough is formed by parks and open spaces, railway and canal corridors, trees, gardens, planting, green walls and roofs. These landscape components provide Camden's green infrastructure and play a key role in maintaining the local climate, reducing storm water run-off, increasing biodiversity, providing space for urban food production and providing public enjoyment and health and wellbeing benefits.
- 4.6 The Council expects landscape design and the provision of green infrastructure to be fully integrated into the design of development proposals from the beginning of the design process.
- 4.7 All development should seek opportunities to make a positive contribution to green space provision through landscaping, wildlife friendly planting and urban greening measures. Developments in areas considered to be deficient in green space should give special consideration to on-site provision of green space, including developments located within wildlife corridors. See also Camden Planning Guidance on Public open space, Biodiversity and Energy efficiency and Adaptation and the Camden Biodiversity Action Plan for further information.
- 4.8 Opportunities for green infrastructure to contribute to the delivery of a high quality built environment and sustainable development, climate change adaptation, alongside other forms of infrastructure such as transport nodes, energy, waste and water should be maximized.

Urban greening: Urban greening describes the act of adding green infrastructure elements that are most applicable in the urban context. In some parts of the borough specifically areas of higher density, green roofs, street trees and additional vegetation are often the most appropriate element of green infrastructure.

Green infrastructure: A network of multi-functional green space, urban and rural, which is capable of delivering a wide range of environmental and quality of life benefits for local communities

4.9 Urban greening can provide a range of benefits including amenity space, enhanced biodiversity, sustainable drainage, amenity and contributing to creating a comfortable microclimate.

Microclimate: The climate of a very small or restricted area, especially when this differs from the climate of the surrounding area.

- 4.10 Urban greening covers a wide range of options (but not limited to):
 - Street trees
 - Green roofs
 - Green walls
 - Rain gardens
 - Nature-based sustainable drainage
 - And other soft landscaping features on buildings and in the public realm
- 4.11 Greening measures in new development should be considered at the beginning of the design process and should be integral to planning the layout and design of new buildings and developments.
- 4.12 All new development in the borough should seek to maximize opportunities for taking a holistic and integrated approach to greening and landscaping. Major development proposals should seek to contribute to the greening of the borough by including urban greening as a fundamental element of site and building design by incorporating features such as high-quality landscaping (including trees), green roofs, green walls and nature-based sustainable drainage.
- 4.13 Apart from increasing green cover, landscaping and greening should be designed to ecologically enhance and where possible, physically connect existing parks and open spaces. See CPG on Public Open Space for more on supporting a network of green infrastructure.
- 4.14 Green roofs, brown roofs and green walls can provide important landscape detail, biodiversity improvements, prevent local flooding and keep a building insulated. See CPG Energy efficiency and Adaptation (and in particular the sections on Greening roofs and Greening walls).
- 4.15 Sensitively designed greening features and planting are particularly of value, in the historic environment, where the heritage importance of a building or structure prevents the addition of green roofs and walls.

Benefits of landscaping

- Vegetation of all types is at a premium in Camden given the Borough's dense urban environment. Camden's tree canopy and other existing vegetation are integral to its character. If you maintain existing trees and vegetation on a development site it will help provide a sense of maturity to a development and integrate a development into its setting. Existing trees and vegetation are a key component in adapting to climate change and conserving biodiversity. Further guidance on preserving and protecting trees in the borough can be found in CPG Trees. Also see CPG Energy efficiency and Adaptation, CPG Biodiversity and CPG Water and Flooding for further guidance on the benefits of retaining and protecting existing trees.
- 4.17 Existing species can serve as an indicator of what might be successfully grown on a site when selecting additional plants. The retention of existing mature trees and vegetation also make an important

contribution to local biodiversity, supporting existing wildlife and the sustainability of a project. For example by reducing the impacts and energy demand associated with the provision of new plants such as in their transportation and the irrigation required.

General principles of landscape design

- 4.18 Urban landscape design encompasses the following:
 - · streets and associated public areas,
 - · parks, public and private squares, gardens,
 - · amenity and servicing space around buildings; and
 - buildings themselves.
- 4.19 The principle components of landscape design are soft landscape details (planting) and hard landscape details (the constructed aspects of design), for example surfaces, lighting, seating, water features, boundary treatments and street infrastructure.
- 4.20 Urban spaces have particular character which results from a combination of factors including geology, ecology, topography, architectural design and the history of their development and use. The Council will expect new landscape design to respond to, preserve and enhance local character, through the:
 - preservation of existing trees and hedges;
 - planting of new trees and hedges
 - incorporation of biodiversity into developments to support existing habitats
 - detailed design of boundary treatments and spaces within the site particularly where they are visible to the public domain.
- 4.21 When assessing planning applications the Council will consider:
 - the successful resolution of the above elements into the design of the site:
 - whether the site design has optimised opportunities to increase a site's sustainability and function in adapting to climate change (see CPG Energy efficiency and Adaptation and CPG Biodiversity for further details on biodiversity and climate change adaptation);
 - how the scheme would reduce opportunities for criminal and antisocial behaviour (see the chapter in this guidance on Designing safer environments):
 - the need to provide inclusive and accessible environments for all (see CPG Access)

Types of landscaping

- 4.22 Landscaping can be divided into the following broad types:
 - soft landscaping (planting);
 - hard landscaping; and

landscaping on buildings.

Soft Landscaping (planting)

- 4.23 Soft Landscape is a term used to describe the organic, vegetative or natural elements of landscape design. There are three main objectives in planting design (1) Functional (2) Ecological and (3) Aesthetic. Each of these objectives is likely to be inter related however one may be prioritised over another for the purpose of a particular project.
- 4.24 Functional objectives include:
 - integrating a site with its surroundings;
 - providing spatial definition and enclosure;
 - directing pedestrian and vehicular movement;
 - providing shelter;
 - contributing to creating a healthy environment for all
 - providing micro climatic amelioration (including reducing wind speeds, providing a cooling effect or contributing to improving air quality); and
 - · providing SuDS.

Ecological objectives include:

- maintaining and enhancing natural processes; and
- · increasing the biodiversity value of a site.

Aesthetic objectives include:

- creating or contributing to the character and experience of a place;
 and
- adding to people's sensory enjoyment in the use of a space.
- animating and giving interest and character to playable environments
- 4.25 The long term success of planting schemes will determine species selection suitable for local growing conditions (soil conditions, temperature ranges, rainfall, sunlight and shade) and provision for ongoing maintenance. Generally native species are considered to be most adapted to local conditions, however there are a range of exotic plants which are at least equally adaptable to the ecology of urban areas and which can provide an important contribution to a site's biodiversity.
- 4.26 Maintenance requirements should be considered at the design stage in terms of ensuring there is access for maintenance, whether maintenance materials need to be stored on site and that there are available sources of water. Water conservation should be intrinsic to the design of a planting scheme whether it is by selecting drought tolerant plants, maintaining soil conditions conducive to water retention with, for example, mulching or providing for on site water harvesting and grey water recycling.

4.27 Landscaping schemes that maintain and plant large canopy trees counter the negative effects of increasing urban temperatures due to climate change. Existing large canopy trees are part of the character of several areas in the Borough. In these areas in particular and other areas where the opportunity arises space should be made for the growth and development of large canopy trees. Large canopy trees are usually considered to be trees which reach a mature height of 15-20m+. Site design should make provision for the expansion of the crown canopy of these trees and sufficient soil volume to support a trees growth to maturity. As a general rule the soil volume required to support a healthy large canopy tree is 6m x 6m x 1m depth. The detailed requirements for the growth and development of large canopy urban trees can be found in "Up by the Roots" by James Urban (International Society for Arboriculture, 2008).

Crown canopy: The uppermost layer in a forest or group of trees.

- 4.28 Planning applications will be assessed against the degree to which planting schemes meet their objectives and that the chosen objectives are appropriate for the site. Planning applications should be accompanied by:
 - a statement of the design objectives of planting plans;
 - planting plans indicating species, planting patterns, planting size and density; and
 - managements plans, where appropriate.
- 4.29 Landscaping is an essential element of high quality design. Planning obligations may be required to protect or secure appropriate landscaping and planting on or around the site if the potential impacts of a development on public spaces, parks and other local green spaces are substantial enough to require mitigation measures. If they are deemed to be necessary to make a development acceptable and so closely related to a development site then they may be secured through a section 106 agreement. More generic area based landscaping works will generally be funded through the CIL.
- 4.30 The Council will consider the detailed landscaping proposals submitted with applications or if necessary specify the scope of the requisite measures and calculate the cost of new planting, new features and associated works based on the cost of implementation by Council contractors. As part of a section 106 Agreement the Council may require a developer to submit for approval a landscape management plan setting out measures and standards in relation to the retention, management and maintenance of affected wildlife habitats, landscapes and other valued spaces which support biodiversity.

Hard Landscaping

4.31 Hard landscape is a term used to describe the hard materials used in landscape design such as paving, seating, water features, lighting,

- fences, walls and railings (see paragraphs in this chapter on boundary walls, fences and railings and the chapter on Design excellence with regard to the design of public space).
- 4.32 Hard landscape makes a significant contribution to the character of the Borough. The scale, type, pattern and mix of materials help define different uses and effects the perception of the surrounding buildings and soft landscape and overall quality of an area. To help integrate the development with its surroundings and contribute to the sustainability of the project the Council will expect:
 - the selection of materials, patterning and methods of workmanship to consider those already at use in the area;
 - traditional and natural materials to be used, especially in Conservation Areas (Local guidance can be found in individual Conservation Area Statements, Appraisals and Management Plans);
 - · the use of salvaged and re used materials, where appropriate; and
 - all paving to be level and accessible where used by pedestrians, this needs careful consideration where the use of historic materials is proposed.
- 4.33 The Council will discourage the replacement of soft landscaping with hard landscaping in order to preserve the environmental benefits of vegetation identified above. However where hard landscape is unavoidable we will seek sustainable drainage solutions to any drainage (see CPG Water and Flooding for more information on implementing SuDs).
- 4.34 A whole range of developments may require works to be carried out to the surrounding streets and public spaces to ensure that the site can be safely accessed, and to allow a new development to properly and safely function. Some works may also need to be carried out to mitigate the impacts of development and could include any of the items listed below. Where these works are clearly related to the development of a particular site they will be funded through section 106, but more area based generic works or schemes would generally be funded through the CIL.
- 4.35 These site specific works could include:
 - a connection to a public highway;
 - alterations and improvements to junctions;
 - new or improved footways and pedestrian facilities;
 - new or improved cycle routes and cycle stands;
 - new traffic islands/refuges;
 - pavement reinstatement and resurfacing;
 - new or improved crossings and traffic control signals;
 - crossovers:
 - road closures / stopping up;
 - road realignment and/or widening;
 - bridge works;
 - traffic reduction and calming measures
 - parking management schemes/revisions to a CPZ;

- Traffic Regulation Orders, e.g. loading areas;
- · works and improvements to canals and waterways.
- Other site-specific public realm works may include:
- retention, repair and reinstatement of historic surface treatments; making access to a new development easier and safer for disabled people;
- trees on streets, public or private open spaces;
- street furniture (in some cases removal/rationalisation of street
- furniture would be appropriate);
- improved street lighting;
- associated signage;
- public art either within public areas or on private land visible from the street;
- CCTV:
- associated drainage works;
- specific site related conservation area enhancement; and specific
- area initiatives, e.g. town centre improvements.
- 4.36 For further guidance on highways works, payment of highways works, and the use of planning obligations and CIL, please refer to CPG Transport available on the Council's website.

Protecting existing trees and vegetation

4.37 We will require a survey of existing trees and vegetation to be carried out prior to the design of a scheme in order to identify what trees and vegetation should be retained and protected on or nearby a site. We will expect developers to follow the principles and practices set out in BS 5837: 2012 (or as updated) "Trees in relation to design, demolition and construction – Recommendations" to integrate existing trees into new developments. For further detailed information and guidance on standards for the protection of trees please see CPG Trees.



Gardens and Forecourt areas

- 4.38 Front, side and rear gardens make an important contribution to the townscape of the Borough and contribute to the distinctive character and appearance of individual buildings and their surroundings. Gardens can be prone to development pressure and their loss can result in the erosion of local character, amenity and biodiversity and affect their function in reducing local storm water run-off. More guidance on the design and retention of gardens can be found in CPG Altering and Extending your home.
- 4.39 The design of front gardens and forecourt spaces should:
 - consider the relative amounts of hard and soft landscaping., Schemes should seek to minimise the amount of hard landscaping and no more than 50% of the frontage area should become hard landscape. Where parking areas form part of the forecourt enough of the front boundary enclosure should be retained to maintain the spatial definition of the forecourt to the street and provide screening;
 - retain trees and vegetation which contribute to the character of the site and surrounding area;
 - retain or re-introduce original surface materials and boundary features, such as walls, railings and hedges, where they have been removed, especially in Conservation Areas. If new materials are to be introduced they should be complementary to the setting;
 - prevent the excavation of lightwells as a means of providing access to basements where this does not form part of the historical means of access to these areas. For more information see CPG Basements.
 - The potential detrimental effects of new structures in gardens can be reduced by:
 - carefully siting structures away from vegetation and trees,

- designing foundations to minimise damage to the root protection zones of adjacent trees.
- including green roofs, green walls on new development and vegetation screens.

Root protection zone: The area around the base or roots of a tree that need to be protected from development and compaction during construction to ensure the survival of the tree.

- 4.40 Planning permission is unlikely to be granted for development whether in the form of extensions, conservatories, garden studios, basements or new development which significantly erode the character of existing garden spaces and their function in providing wildlife habitat (See CPG Altering and Extending your home and CPG Biodiversity for more information).
- 4.41 Furthermore, in accordance with Policy A3, the Council will resist development that occupies an excessive part of a garden, and the loss of garden space which contributes to the character of the townscape. Similarly we will seek the retention of other areas with nature conservation value such as gardens and open spaces including the retention of features such as railings or garden walls which add to the character of the borough and make a positive contribution to the overall townscape value.





Paving of front gardens

Planning permission is not required for paving a front garden if it is permeable (porous), which allows water to drain through the soil (such as gravel). Planning permission will be required for impermeable surfaces larger than 5 square meters. Please note that planning permission is also required if the property is a flat or maisonette, converted dwelling-house, and areas which restrict this type of development (covered by an Article 4 Direction or planning condition). See CPG on Water and flooding for more information on different types of Sustainable Drainage Systems (SuDs). Furthermore more guidance on paving of front gardens can be found in CPG Altering and Extending your home.

- 4.43 As noted above, changes to frontages incorporating hardstanding may also be affected by Article 4 Directions. Article 4 Directions are issued by the Council in circumstances where specific control over development is required, primarily where the character of an area of acknowledged importance would be threatened, such as conservation areas. More information can be found on the dedicated page on Article 4 Directions on the Council website.
- 4.44 In accordance with Local Plan policy T2 the Council requires development in the borough to be car-free, where no car parking spaces are provided within a site other than those reserved for disabled people and essential operational or servicing needs. Any planning applications which do incorporate car parking areas will be required to demonstrate that the chosen solution is appropriate to the underlying soil type.

Creating a crossover

- 4.45 Planning permission is not required for the creation of a crossovers for single family dwellings unless the property is affected by an Article 4 Direction or the crossover is proposed on a classified road. However, permission is required from the Highways Authority. The Highways Authority will generally refuse permission for a crossover where it would result in the loss of on-street car parking spaces.
- 4.46 Planning permission is required for forecourt parking at the front of buildings that are divided into flats. Listed Building Consent is required to alterations to structures affecting listed buildings including structures within their curtilage.

Listed building consent: This is legally required in order to carry out any works to a Listed Building which will affect its special value. It is needed for any major works and may also be necessary for minor alterations and even repairs, maintenance and changes of use.

Access and servicing areas

- 4.47 Where underground parking and/or servicing forms part of a larger development, access should be integral to the design of the development. Entrances and ramps should be discrete.
- 4.48 Entrances and adjoining areas of buildings are often spaces which require the integration of a number of competing needs such as the provision of bins, cycle storage, meters and inspection boxes and external lighting. These elements should be constructed with materials sympathetic to the site and surroundings. Applicants can minimise the visual impact of storage areas by careful siting and incorporating planters to screen developments and incorporating green roofs as part of their structure.
- 4.49 Space and location requirements for the storage of waste and recycling can be found in this guidance in the section on Waste and recycling storage. Further guidance on how access to site and parking areas should be designed can be found in CPG on Transport.

Level plans

- 4.50 Levels plans will be required as part of any planning application where proposals seek to alter the highway boundary, in order to ensure that thresholds of any proposed development tie in with the existing levels of the adjacent public highway.
- Where possible, the ground floor level of a development should be level with the highway, in order to avoid unnecessary level changes and the need for steps and to allow the footway to be constructed with an adequate slope to allow water runoff.
- 4.52 Where level plans are required, drawings showing all existing and proposed threshold levels should be submitted to the Council for assessment. Where new thresholds are proposed, the developer will be required to submit evidence setting out an appropriate mitigation strategy, demonstrating how the development will appropriately merge with the public highway. For more information on thresholds please see CPG on Access to ensure any new development ensures access for all. For further guidance on highways works and level plans please see CPG Transport.
- 4.53 The Council will not adjust highway levels to meet accesses that do not sit at the required level. It will be a requirement of a Section 106/278 agreement for the developer to submit level plans to the Council for approval prior to implementation. These plans will need to show existing and proposed levels for channel, top of kerb, back of footway and any other features of relevance. They will also need to clearly show that any accesses or adjoining open areas will match the back of footway levels required.

Boundary walls, fences and railings

- 4.54 Boundary walls, fences and railings form the built elements of boundary treatments. They should be considered together with the potential for elements of soft landscaping. For example, the Council encourages the combination of low brick boundary walls and hedges as a boundary treatment. Boundary treatments should:
 - delineate public and private areas;
 - contribute to qualities of continuity and enclosure within the street scene; and
 - provide site security and privacy.
- 4.55 Due to the prominence of the boundary treatments in the streetscene we will expect the design, detailing and materials used to provide a strong positive contribution to the character and distinctiveness of the area and integrate the site into the streetscene.
- 4.56 With regards to boundary walls, fences and railings, we will expect that:
 - applicants consider repairing boundary walls, fences and railings before they are replaced;

- these features make a positive contribution to the appearance and character of the development site and to the streetscene;
- applicants consider designs to be effective for their function.
- the design and construction does not damage any on site or off site trees that are identified for retention (See paragraphs in this chapter on the protection of existing trees on site).
- 4.57 For boundary treatments around listed buildings or in a conservation area we will expect that:
 - the elements are repaired or replaced to replicate the original design and detailing and comprise the same materials as the original features;
 - the works preserve and enhance the existing qualities and context of the site and surrounding area
- 4.58 Planning permission is not required for the erection of a boundary treatment no higher than 1m where it abuts the highway or 2m on any other boundary. These heights are measured from ground level and include any structure that may be attached for example a trellis attached to the top of boundary wall.
- 4.59 Listed Building consent may be required for any works to boundary treatments within the curtilage of a listed building.

Lighting

4.60 Lighting can make an important contribution to the attractiveness of an area. It is also important for the security and safety of an area. The design and siting of columns and lights can provide a significant role in the creation of the character of a place. Other lighting techniques include wall mounting, bollards with integral lights and ground level up lighters. While adequate lighting is required, the intensity of lighting should be appropriate to its function. Care should be taken not to over-light which can lead to unnecessary light pollution and energy consumption and in some cases become a nuisance to neighbouring residential properties. Lightning can also become a disturbance to local wildlife, particularly bats, and can affect the wildlife that uses and lives on the canal.

Public Realm

Designing high-quality public realm

- 4.61 The public realm is the publicly accessible spaces between and around buildings, including streets and open spaces. Development should contribute to achieving a high quality public realm across the borough.
- 4.62 High quality public realm must:
 - Provide attractive streets and spaces
 - Provide good quality landscaping

- Create accessible and inclusive streets and spaces
- Prioritise pedestrian and cycle movement
- · Support health and wellbeing
- Provide active streets and spaces
- Be designed to aid in the mitigation of the effects of climate change

Creating attractive streets and spaces

- 4.63 Successful streets tend to be characterized by their visual and sensory richness, fine grain (and layering of uses and activities.
- 4.64 The ground level of new developments should seek to achieve active frontages where possible and appropriate. The uses accommodated at the ground level is a key component of achieving successful active frontages.
- 4.65 The greater the diversity of features of a street or space there are (including opportunities to sit and rest and for social interaction, places to eat and drink, opportunities for aesthetic delight and experiencing history) the more attractive streets and spaces tend to be. Attractive streets are also characterized by having a scale and enclosure appropriate to their character and function along with a comfortable micro-climate, providing sunlight throughout the year and opportunities for shade and keeping cool during the hottest months.

Prioritising active and easy movement

- 4.66 Developments and public spaces should be designed to improve areawide permeability and connections with direct, accessible, safe and easily recognisable/legible routes, particularly for pedestrians and cyclists.
- 4.67 Measures to improve pedestrian and cycle movement include, but are not limited to:
 - providing appropriate pavement widths sized to the anticipated pedestrian use,
 - minimising barriers to movement,
 - providing safe and easy to use pedestrian crossings,
 - providing signage to aid people in finding their way to desired destinations,
 - providing seating opportunities,
 - · minimising vehicular movements and speeds,
 - · prioritising safe movements for cyclists at junctions, and
 - providing appropriate levels of separation for cyclists and vehicles depending on the volume of vehicular traffic.

Achieving accessible and inclusive streets and spaces

- 4.68 A successful accessible and inclusive environment is one that everyone can benefit from by being able to move through and within, independently and uninhibited.
- 4.69 Developers will be required to achieve accessible and inclusive streets and spaces as part of any proposal in accordance with the guidelines set out in "Inclusion by Design" (2008). The Council will seek to ensure that the public realm embodies these gualities. Inclusive environments must:
 - be responsive to people's needs
 - be flexible in use
 - offer choice when a single design solution cannot meet the needs of all users
 - be convenient so they can be used without undue effort or 'special separation'
 - be welcoming to a wide variety of people, making them feel they belong
 - accommodate without fuss or exception those who have specific requirements.
- 4.70 For more detailed guidance on accessible buildings and spaces please see CPG Access.

Supporting health and wellbeing

- 4.71 The Healthy Streets approach promoted by the Mayors Transport
 Strategy (2018) aims to put human health at the heart of city planning by
 encouraging walking and cycling in particular, through the design and
 management of the public realm by making it more appealing to use.
- 4.72 Where new streets and spaces are provided TfL <u>The Healthy Streets</u> Checklist provides a useful tool to evaluate the relative success of proposals in supporting health and wellbeing.



Figure 2. TfL Healthy Street Indicators

Pedestrians from all walks of life

London's streets should be welcoming places for everyone to walk, spend time in and engage in community life.

People choose to walk, cycle and use public transport

Walking and cycling are the healthiest and most sustainable ways to travel, either for whole trips or as part of longer journeys on public transport. A successful transport system encourages and enables more people to walk and cycle more often. This will only happen if we reduce the volume and dominance of motor traffic and improve the experience of being on our streets.

Clean air

Improving air quality delivers benefits for everyone and reduces unfair health inequalities.

People feel safe

The whole community should feel comfortable and safe on our streets at all times. People should not feel worried about road danger or experience threats to their personal safety.

Not too noisy

Reducing the noise impacts of motor traffic will directly benefit health, improve the ambience of street environments and encourage active travel and human interaction.

Easy to cross

Making streets easier to cross is important to encourage more walking and to connect communities. People prefer direct routes and being able to cross streets at their convenience. Physical barriers and fast moving or heavy traffic can make streets difficult to cross.

Places to stop and rest

A lack of resting places can limit mobility for certain groups of people. Ensuring there are places to stop and rest benefits everyone, including local businesses, as people will be more willing to visit, spend time in, or meet other people on our streets.

Shade and shelter

Providing shade and shelter from high winds, heavy rain and direct sun enables everybody to use our streets, whatever the weather.

People feel relaxed

A wider range of people will choose to walk or cycle if our streets are not dominated by motorised traffic, and if pavements and cycle paths are not overcrowded, dirty, cluttered or in disrepair.

Things to see and do

People are more likely to use our streets when their journey is interesting and stimulating, with attractive views, buildings, planting and street art and where other people are using the street. They will be less dependent on cars if the shops and services they need are within short distances so they do not need to drive to get to them.

Mitigating climate change

- 4.73 Well-designed and careful design of the spaces around buildings can contribute to creating a comfortable micro-climate and climate change mitigation and adaptation. Tree and other planting in streets and spaces provide multiple benefits including improving air quality, reducing the rate of storm water runoff, contributing to urban cooling and providing shade during the summer months, and supporting biodiversity. Please refer to other sections of this guidance for more on opportunities for urban greening and climate change mitigation as well as CPG on Energy efficiency and Adaptation and CPG on Biodiversity.
- 4.74 Where there is sufficient space, larger canopy trees should be planted. Larger canopy trees are usually considered to be those which reach a minimum of 15-20m+. As with designing for movement and other facilities within the public realm, space for trees should be designed in at the outset. This includes the creation of the below ground conditions for trees to develop to their optimum growth at maturity, with for example the use of proprietary crate systems or structural substrates. The below ground environment for tree planting can also provide the function of attenuating storm water run-off. The Trees and Design Action Group publication "Trees in Hard Landscapes" (2014) provides detailed guidance on the design of the public realm to ensure the success of tree planting for the multiple benefits they provide.
- 4.75 New development in the borough should seek to design spaces and buildings that maximize opportunities for urban greening to create attractive, resilient places that can also help with the management of surface water and climate change mitigation. Further information on Sustainable Drainage Systems (SuDS) is available in the CPG on Water and flooding. You may also wish to refer to "SuDS in London: A Design Guide" (2016) for further guidance on facilitating SuDs in the public realm.
- 4.76 Urban greening in the public realm and adding planting to streets can also aid in the mitigation of air pollution. More guidance can be found in CPG on Air Quality, "Principles on how planning can take account of the impact of new development on air quality, DCLG, 2014 and "First steps in urban air quality for built environment practitioners" Trees and design Action Group, 2017.

5. Alterations and extensions in non-residential development

- This section provides advice on extensions and alterations for nonresidential uses, such as commercial and institutional uses. In accordance with Local Plan Policy D1, the Council will require all developments, including alterations and extensions, to be of the highest standard of design.
- 5.2 If a property is situated within a conservation area then applicants should refer to the relevant Conservation Area Statement, Appraisal or Management Plan, which sets out detailed guidelines for development in a particular area.
- 5.3 Where these uses are located in a building that has previously been used as a residential dwelling, please refer to the guidance applicable to domestic alterations and extensions in Camden Planning Guidance on Altering and Extending Your Home.

Alterations

- 5.4 Alterations should always take into account the character and design of the property and its surroundings. A harmonious contrast with the existing property and surroundings may be appropriate for some new work to distinguish it from the existing building; in other cases closely matching materials and design details are usually more appropriate to ensure the new work blends with the older parts of the building.
- In applying our planning policies to non-residential schemes, the Council wishes to ensure that the positive attributes of buildings with architectural merit, including Non-Designated Heritage Assets, are retained wherever possible. Alterations may involve the replacement of features such as windows, doors, porches and external pipework..

General principles

- Where individual elements of buildings are being replaced or upgraded as part of maintenance work, materials should be used that respect the character and architectural integrity of existing buildings. The use of likefor-like replacements will often be the most appropriate design response to ensure that the overall design quality and composition of an existing building or group of buildings is not compromised. Any existing decorative features, such as ironwork and terracotta panels, will normally make a positive contribution to a building's appearance and the wider amenity of the area and therefore should be retained or restored.
- 5.7 In schemes involving comprehensive refurbishment work, there may provide be an opportunity to consider the use of alternative materials, provided that they preserve the architectural character and quality of the building or streetscape.
- 5.8 Subject to permitted development rights (which allow some works without the need for a planning application), the Council will resist the

- addition of elements that would detract from a building's appearance, e.g. new pipework on the principal elevation.
- 5.9 The following matters should also be considered when alterations are being proposed to ensure high design quality:
 - The sustainability of materials: The durability of materials should be considered as well as the visual attractiveness of materials. For example, timber is the traditional material for doors and windows and will often be the most appropriate material, whereas uPVC can have a harmful aesthetic impact and an inability to biodegrade and therefore is strongly discouraged. The insulating quality of materials should also be considered, along with their embodied energy (the energy used in manufacture) and the potential for re-use and recycling;
 - **Weathering**: materials should be capable of weathering well, so the ageing process contributes positively to the character of the building;
 - Use of appropriate materials: the texture, colour and tone of
 materials may be an important consideration to ensure compatibility
 with the host building or surrounding development. This is especially
 the case where works involve traditional or historic buildings. In cases
 involving modern or contemporary architecture, it is recognised that
 materials may not need to replicate surrounding development,
 however they should nevertheless be high quality and not detract
 from the existing qualities of the area;
 - Composition of materials: this is a particularly important
 consideration where works are being undertaken to external walls to
 ensure a satisfactory finish and to maintain the visual qualities of the
 area. Where repairs are being undertaken to external walls of
 traditional historic buildings, it may be necessary to determine the
 composition of the original material (plaster, stucco, render etc). In
 these cases, the defective area should be cut out and a replacement
 material of identical chemical composition and appearance applied
 and be properly bonded.
- 5.10 The Council will request samples of materials e.g. brick type and mortar, as part of any application to ensure that the materials to be used during the construction of the development are appropriate. Please note for listed buildings, listed building consent will be required for replacement windows and doors, secondary glazing and double glazing.

Extensions

General principles

- 5.11 The following considerations should be reflected in proposed extensions to ensure they are sensitively and appropriately designed and do not spoil the appearance of the property or harm the amenity of the area.
- 5.12 Proposals should assess the impacts of the scheme from a design perspective and the contribution it makes to townscape character including:
 - having regard to the scale, form and massing of neighbouring buildings;
 - using materials and detailing that are sympathetic to the host building and buildings nearby;
 - respecting and preserving existing architectural features, such as projecting bays or chimney stacks;
 - respecting and preserving the historic pattern where it exists, and the established townscape of the surrounding area, including the ratio of built to unbuilt space;
 - the effects of the proposal on the amenity of adjacent residential properties with regard to daylight, sunlight, outlook, light pollution/spillage, privacy or the working conditions of occupants of adjacent non-residential buildings;
 - the desirability of retaining existing areas of landscaping (or areas that can be enhanced) to meet the amenity needs of workers, e.g. for social interaction;
 - the effects of the scheme on important local views:
 - making use of sustainable materials wherever possible taking into account their lifespan, environmental performance (e.g. U values) and durability, e.g. changes to the visual appearance of materials from weathering.

Roofs

General principles

- 5.13 Rooflights, additional storeys, mansards, and other roof alterations are likely to be acceptable where:
 - Good quality materials and details are used and the visual prominence, scale and bulk would be appropriate having regard to the local context;
 - There is an established form of roof addition or alteration to a group
 of similar buildings and where continuing the pattern of development
 would be a positive design solution, e.g. helping to reunite a group of
 buildings or townscape;
 - Alterations are architecturally sympathetic to the age and character of the building and retain the overall integrity of the roof form.

- 5.14 A roof alteration or addition is likely to be unacceptable in the following circumstances where there is likely to be an adverse effect on the skyline, the appearance of the building or the surrounding street scene:
 - Buildings which have a roofline that is exposed to important Londonwide and local views from public spaces;
 - Buildings whose roof construction or form are unsuitable for roof additions;
 - Buildings designed as a complete composition where its architectural style would be undermined by any addition at roof level;
 - The impact on adjoining properties both in terms of bulk and design and amenity of neighbours would be detrimental, e.g. due to a loss of light from the additional height;
 - Buildings that are part of a group where differing heights add visual interest and where a roof extension would detract from this variety of form;
 - Where the scale and proportions of the building would be overwhelmed by an additional extension/storeys.
- 5.15 This advice is supplemented by more specific area-based advice as set out in the Council's conservation area statements, appraisals and management plans which set out our approach to preserving and enhancing such areas. These appraisals and management plans are available to download on our website.

Balconies and terraces

General principles

- 5.16 Balconies and roof terraces can provide valuable amenity space for workers who would otherwise have little or no exterior space. However, they can also cause nuisance to neighbours. Potential problems include overlooking, overshadowing, noise, light spillage and security. Please refer to our CPG on Amenity for more details.
- 5.17 Balconies and terraces should complement the elevation upon which they are to be located. Consideration should therefore be given to the following:
 - Detailed design to reduce the impact on the existing elevation;
 - Careful choice of materials and colour to match the existing elevation;
 - Possible use of setbacks to minimise overlooking a roof terrace need not necessarily cover the entire available roof space;
 - Possible use of screening (frosted glass etc) to prevent overlooking of habitable rooms in residential properties or nearby gardens, without reducing daylight and sunlight or outlook.
- 5.18 The following additional matters should be considered for roof terraces:
 - Glazed balustrades around balconies or roof terraces are unlikely to be acceptable on traditional buildings because they can appear unduly prominent;

- It should not result in overlooking of habitable rooms of adjacent residential properties;
- · Access to sunlight and shelter and the availability of a good aspect;
- Whether the size of the roof terrace provides the ability to combine space both for the amenity of workers and planting for biodiversity, the latter potentially giving workers access to nature;
- 5.19 Adequate safety and security measures are used to prevent accidents or crime.

6. Shopfronts

KEY MESSAGES

- Shopfronts should be designed to a high standard and should consider the character and design of the building and its context
- Shopfront alterations to existing buildings should respect the detailed design, materials, colour and architectural features of the shopfront and building itself.
- Shopfronts in newly designed buildings should be designed to integrate well with the surrounding area and contribute positively to the public realm.
- The Council strongly encourages shopfront security measures to be internal rather than external. Solid shutters will only be considered acceptable in exceptional circumstances.
- Vibrant and well-designed shopfronts animate and activate the street scene and contribute to creating healthy places.
- 6.1 Shopfronts make a significant contribution to the character and richness of experience of Camden's centres and streets.
- 6.2 It is important that new shopfronts and alterations to existing shopfronts are sensitively designed and do not detract from the character of the host building or the surrounding area. Insensitive alterations to existing shop fronts and poorly designed shopfronts in new buildings can erode the character of existing frontages and the local area.
- 6.3 Well-designed shopfronts increase the visual attractiveness of a building and the local area and can have an impact on commercial success by increasing the attraction of shops and centres to customers. This is particularly important in town centres and shops in conservation areas and listed buildings.
- 6.4 This guidance relates to Camden Local Plan Policies D1 Design, D2 Heritage and D3 Shopfronts and should inform planning applications for new shopfronts and schemes involving alterations to existing shopfronts.



When does this guidance apply?

- This guidance applies to all applications that provide shopfronts as part of new buildings and all schemes which may materially alter the external appearance of an existing shopfront and therefore may require planning permission or listed building consent.
- 6.6 This guidance applies to street level premises that have a display window and/or a fascia sign. It includes non-retail uses found in shopping areas or elsewhere such as estate agents, banks, building societies, restaurants and pubs. It will also apply to historic shopfronts that have been converted for other uses such as residential.
- 6.7 Planning permission is generally required for:
 - new shopfronts;
 - alterations to an existing shopfront including awnings and canopies, external security shutters, blinds, grilles and security measures; and
 - · change of use.
- 6.8 Planning permission is not normally required for routine maintenance works, such as redecoration or straightforward repairs. For further detailed guidance please contact the Council's duty planning service: 0207 974 4444 or planning@camden.gov.uk
- Planning permission is required for the proposed complete or substantial demolition of any building in a conservation area. This includes the removal of a shopfront or of any feature that gives character to a building. In assessing applications to alter shopfronts within conservation areas special attention will be given to the desirability of preserving and enhancing the character and appearance of the Conservation Areas (for further information see **chapter 3 Heritage** of this CPG). In cases where a historic shopfront exists, the Council will encourage its retention.
- 6.10 For shops in conservation areas, reference should also be made to the relevant Conservation Area Statement/Conservation Area Appraisal & Management Strategy (there are 40 in total). These describe the area and its special character and include guidelines that provide the framework for development proposals in the area and the appraisals contain audits of **shopfronts of merit**.
 - **Shopfronts of merit:** These are shopfronts that contribute to the character of an area and are of townscape merit. Some are identified for their historical interest, others because they are good examples of a particular style of architecture.
- 6.11 Advertisement consent is a separate procedure that applies to the display of advertisements on shopfronts. You can find further guidance in the document Outdoor advertisements and signs: A guide for advertisers (CLG, 2007) and in CPG Advertisements.

6.12 Building regulations approval is required for all work which alters the shop's structure, entrance arrangement, changes its fire escape, or affects the level of access currently provided.

General principles of shopfront design

- 6.13 There are a number of general principles that apply to the design of shopfronts, whether new or historic, as set out below:
 - Shopfronts should respect the design, character and proportions of the building within which they are situated and respect the character of the street.
 - Shopfronts should always be considered as part of a unified design of the whole building and should respect the character of adjacent properties.
 - Any corporate "house styles" or branding should be appropriately and sensitively adapted to respond to and fit in with the context of the building or surrounding street.
 - The materials and proportions of shopfronts should be sensitively chosen to be appropriate to the host building and surrounding context.
 - Shopfronts should be designed to add visual interest, quality and vitality to the street scene.
 - Any signage or lettering should be uncluttered and respect the character and design of the building.
 - Any security safeguards should be unobtrusively incorporated.
 - All shopfronts should be designed to provide access into the premises for all (For further guidance on designing accessible buildings please see CPG Access).
- Any alterations (or replacement) of shopfronts that form part of a listed building will require Listed Building Consent and will need to be consistent with the age, style and character of the building. For further information and guidance on altering heritage assets see **chapter 3**Heritage of this CPG. When dealing with a listed building, more stringent controls will apply for the following works:
 - re-painting a shopfront in a different colour,
 - installing a security alarm or extractor fan,
 - altering the shop interior,
 - installing blinds or shutters, and
 - advertisements.

Altering existing shopfronts

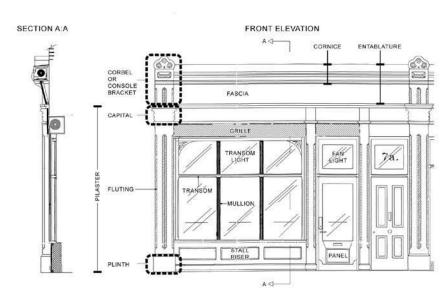
 Shopfront alterations should respect the detailed design, character, materials, colour and architectural features of the shopfront and building itself to which it is attached.

- Historic, locally distinctive or characteristic shopfronts which contribute to the townscape should be retained. In some cases the reinstatement of missing features will be encouraged.
- If a historic shopfront is to be altered, care must be taken to ensure any alterations are historically accurate and appropriate to the building and the street.
- Standardised "house-style" branded frontages may have to be amended in order to harmonise with the surrounding context and respect the host building, particularly in conservation areas and for listed buildings.

Shopfront elements

6.15 The basic architectural features that make up shopfronts are illustrated in Figure 8.





6.16 The following section provides guidance in relation to the main elements of shopfront design. It should be considered when alterations to an existing shopfront and new shopfronts are being designed.

Windows / displays

- The window display is the main visual element of a shopfront. Shop frontages should be largely glazed to maintain a window display rather than creating a solid frontage (including obscured glass) which will be discouraged.
- The Council discourages shop window displays and graphics that completely obstruct views into the shop (for example vinyl graphics applied to the window). The layout of shop units should be designed to overcome the need for excessive window graphics, for example to hide shelving.

- Digital adverts behind glazed shopfronts are strongly discouraged because of the visual clutter they may create and likely detrimental impact when insensitively sited. In cases where they may be necessary, it is advised that these should be set back from the glazing, modestly sized and that any proposed illumination remains static.
- On traditional shopfronts, large expanses of undivided glass should be avoided. Vertical glazing bars (mullions) should be used to subdivide large windows to help visually relate the shopfront with the upper elevations of the building.

Access

- All new build shop units and shopfronts should be designed to be fully accessible to everyone.
- In the case of existing buildings, the following guidance should be followed:
 - Entrance doors should be accessible to all, particularly wheelchair users and people with limited manual dexterity. 1000mm minimum clear door width in new buildings and 775mm door width in existing buildings where a new shopfront or alterations to a shopfront are proposed. (Please also see Camden Planning Guidance on Access.)
 - Shops that have a change in level from pavement to shop floor surface can usually incorporate ramped access into or within the shop. Exceptions preventing a ramped area to be created may include the presence of structural beams or floor slabs.

Entrances

- The design of the entrance door and doorway should be in keeping with the other elements of the shopfront.
- Solid bottom panels of shopfront doors should align with the stall riser. Where there is a transom, the top of a door should align with it.
- Any existing decorative tiling should be retained.

Recesses

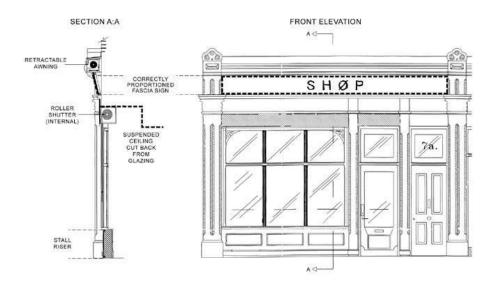
- Where there is an existing shopfront recess often found in older traditional shopfronts - these should be retained.
- However, new recesses in shopfronts will be strongly discouraged due to their potential for attracting anti-social behaviour.
- Traditional horizontally-operated lattice security gates can in some cases be employed to protect recessed shop entrances, but they should not extend across windows. Removable timber or metal lattice style shutters are often more appropriate on traditional shopfronts.

Fascias

 Fascias should be of a suitable size and proportion in relation to the building and should not normally extend above the cornice or below the capital where this would upset the overall balance and proportions

- of a shopfront or the parade in which it is located (see Figure 9 and Figure 10).
- Fascia signs should not obscure or damage existing architectural features. Deep box fascias which project beyond the shopfront frame should be avoided.
- Lettering on fascia signs should be proportionate to the scale of the shopfront. To aid identification, fascia signs should include the street number of the premises.
- Where a shopfront and fascia extend across two or more shop unit bays, the removal of any intervening pilasters is not considered acceptable as it would:
 - weaken the frame's visual support to the upper floors; and
 - disrupt the character and rhythm of a shopping frontage created by the widths of individual shopfronts.
- Lettering on fascia signs should be proportionate to the scale of the shopfront. Main fascias should also be of a suitable size and proportion in relation to the building and should sit between cornice and shopfront itself and should not project above or below the cornice level obscuring upper floor or shop windows.
- Fascia and box signs should not obscure or damage existing architectural features.

Figure 4. Good design in a traditional shopfront - section and elevation



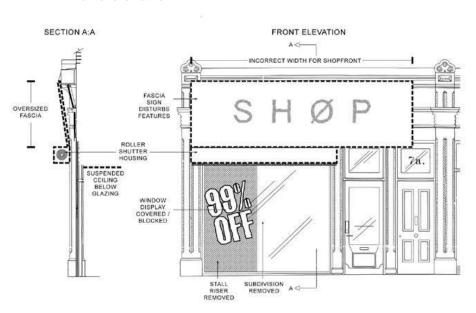


Figure 5. Inappropriate design in a traditional shopfront - section and elevation

Pilasters

 New pilasters are preferably placed in line with solid wall, not windows above, to emphasise their function. This is particularly important in the case of shopping frontages on sloping sites where existing stepped profiles of fascias and stall risers should be preserved or reintroduced wherever possible.

Stall risers

- Stall risers consist of solid elements below shop windows. They form a base to the shopfront display, and prevent the glazing from being damaged or soiled.
- Stall risers should be retained where existing and generally should incorporated to any new shopfront on a period buildings.
- Where stall risers are provided, they should be at least 300mm high
 or to the top of the pilaster base or door panel and faced in
 appropriate materials for the context. They should not provide ledges
 that can be sat upon. Glazing should be brought to the front of a stall
 riser.

Colour and materials

- Materials should be chosen for their durability and appropriateness to their location.
- Traditional materials such as timber, stone and render will be the most appropriate for new shopfronts in conservation areas and listed buildings.
- More contemporary materials such as colour-coated steel, aluminium and bronze instead of timber may be appropriate depending on the building and its location.

- Any existing glazed brickwork or tiling should be retained.
- Colour schemes for shopfronts and in particular the projecting framework should be carefully considered, particularly in conservation areas and for listed buildings.
- Proposals should be accompanied by full details of materials, finishes and colours (or sample and specification cards).

Folding shopfronts

Folding shopfronts are not generally considered acceptable, particularly on historic buildings such as listed buildings and those in Conservation Areas. When folding shopfronts are open, they erode the appearance of the shopfront, creating a visual void, and can increase noise and disturbance to the occupiers of neighbouring properties, particularly in the case of food and drink premises. When closed they appear as a row of doors rather than a shopfront, which creates a heavier appearance and reduces the area of glass in the shopfront.

Lightwells / grilles

- Pavement lights or small lightwells covered with metal grilles are typically found in front of shopfronts in parts of the borough. These provide light into the areas beneath whilst allowing shoppers close inspection of the window display.
- Creating open lightwells with railings in front of a shopfront is not generally considered acceptable as in prevents window shopping and disrupts the buildings relationship to the rhythm of the street. This also applies if the shopfront has been converted into residential accommodation.

Design and appearance of shopfronts in new buildings

6.17 The design of new shop frontages should add to the richness of experience for users of streets and public spaces and contribute to the character and attractiveness of the frontage of which they form part. Shopfronts play a key role in creating active and attractive frontages, in particular in town centres, and enlivening streets and public areas. Well-designed shopfronts should include detailed features that help to add richness to the shop and wider streetscene; for example vertical or horizontal elements that respond to the rhythm or symmetry of upper floors or adjacent buildings.



- 6.18 Designs for new shopfronts should seek to respond to the existing and surrounding context and consider the principles of shopfront design in paragraph 1.13 above.
- 6.19 New shopfronts should be designed as part of the whole building and should sensitively relate to the scale, proportions and architectural style of the building and surrounding facades.
- 6.20 Shopfronts forming part of a larger new development should be considered as an integral part of the overall design.
- 6.21 Contemporary approaches to shopfront design will be considered if these are appropriately designed to fit in with the surrounding and adjacent context.
- 6.22 Consideration should be given to how the shopfront, as the ground floor element, provides a strong base to the building and its relation to the façade design above and also how it interacts with the adjoining streets and spaces and adjacent buildings.
- 6.23 New shopfronts should respond sensitively to the existing street scene and local context. Shopfronts should seek to integrate well with the rhythm of the street elevation in which the shopfront is located and be consistent with the pattern of adjoining buildings. New shopfronts should seek to integrate with the surrounding area and enhance the streetscene where possible.
- 6.24 As shopfronts are seen at close quarters, careful attention should be given to the type and quality of materials used, to their detailing and the execution of any finishes.
- 6.25 Large areas of unarticulated glazing should be avoided. This can be effectively done by breaking longer frontages into shorter sections within a unified base. Individual bays or multiple bays can cater for units of occupation by smaller or larger users.



- 6.26 Signage zones should be defined as part of the overall design to provide a unified composition to the frontage.
- 6.27 As noted in the general principles paragraph 1.13 above, users with particular branding house styles or standardised branding will be expected to adapt their style or brand to the architectural qualities of the host building.

Advertisements and signs

- 6.28 Shops and businesses need to ensure that their name and other details are clearly displayed on their premises and, as a result, signs are among the most prominent forms of advertising on buildings. However, signs that are unsympathetically designed can cause significant harm to the building and the local townscape. Signs should relate well to the character, scale and architectural features of the building and respect their local context.
- 6.29 Properties should only have one main fascia sign and one ancillary projecting or hanging sign per street frontage, although two projecting signs may be appropriate in cases of large shopfronts stretching across two or more shop units. Too many adverts/signs on a property contribute to visual clutter and can detract from the appearance of the street scene.

Projecting and hanging signs

- 6.30 Projecting and hanging signs should normally be level with the fascia rather than below or above it. They should be positioned to the side of the shopfront at fascia level.
- 6.31 Signs at upper floor levels will be discouraged. Advertising for upper floor premises by lettering on windows or by suspended banners on large frontages will only be considered acceptable where advertising a specific event for a temporary period.
- 6.32 Advertisement signs, including those on canopies/blinds, should:

- be considered as an integral part of a shopfront or building, designed in from the outset with new structures:
- be in harmony with the existing building, and neighbouring ones, in terms of their proportions, design and materials;

Please see Camden Planning Guidance on Advertisements, signs and hoardings for further guidance.

Canopies, awnings and blinds

6.33 Blinds can add colour and interest to the street scene. However, it is important to ensure that they do not dominate a shopfront or shop parade.

Canopy - A decorative structure providing a sheltered walk to the entrance of a building.

Awning - A sheet of canvas or synthetic fabric hung above a shopfront as protection against rain or sun

Blind - A structure of canvas or other material stretched used to keep sun or rain off a shop window.

- 6.34 Shopfront canopies and blinds are only likely to be acceptable where they are:
 - retractable;
 - traditional canvas;
 - blind box integrated with the overall design;
 - · attached between the fascia and shopfront;
 - of a width appropriate to the shopfront; and
 - flush with the fascia level.
- 6.35 In general all blinds should be designed and installed to:
 - ensure public safety;
 - incorporate a minimum of 2.3 metres between the bottom of the blind and the pavement; and
 - incorporate a minimum of 1 metre between the blind and the kerb edge.



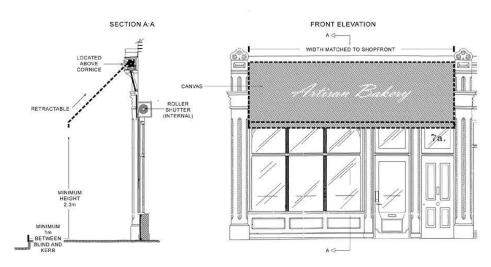
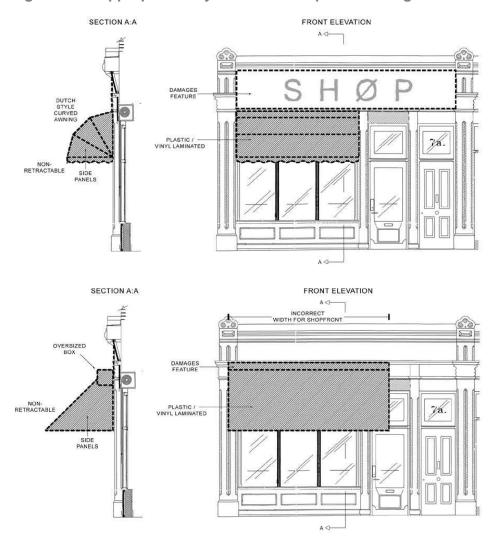


Figure 7. Inappropriate ways to install shopfront awnings



Retractable

- 6.36 Retracting awnings and blinds do not normally require planning permission, although they may require advertisement consent in certain cases. They should not:
 - obscure or damage the fascia and other important features of the shopfront and buildings;
 - have discordant and over-dominant shapes, but be appropriate in position, design and materials to the character and scale of both the shopfront, building and locality.

Fixed

6.37 Fixed canopies will require planning permission. However, acrylic / plastic "Dutch blinds", or similarly reflective materials will be strongly discouraged, due to their bulk and materials and resulting visual clutter. Single-pitched retractable canvas awnings are considered to be less visually intrusive on shopfronts.

Materials

6.38 Canvas blinds are often characteristic features of historic shopfronts and should therefore be retained or replaced using a similar design – acrylic or plastic blinds are not normally suitable.

Signage

6.39 Canopies or blinds with signage are treated as advertisements and therefore advertisement consent will be required rather than planning permission (See CPG Advertisements for further guidance on advertisements).

Shopfront security

- 6.40 Security shutters can be visually unattractive and create a 'dead', hostile appearance (especially out of opening hours), which can affect the commercial viability of an area and harm the pedestrian experience. They can:
 - obscure the shopfront and hide window displays;
 - · attract graffiti;
 - · prevent natural surveillance;
 - create a hostile and unsafe appearance in streets and shopping centres; and
 - be visually unattractive.
- These guidelines offer suggest the most appropriate means of providing security protection while minimising impacts on the appearance of the shopfront, the building and the character of the area.

Shutters

- 6.42 The Council strongly encourages internal rather than external shopfront security measures in order to avoid harming the appearance of shop premises and creating clutter. Other forms of enhanced shopfront security should be considered instead of external shutters. For example, internal shutters, improved internal lighting, alarm systems, the use of toughened or laminated glass, etc..
- 6.43 External security shutters will normally require planning permission. In cases where external measures (shutters, grilles or alarm boxes, etc.) are proposed they are like to only be acceptable where they do not harm the character of shopfronts, such as internal brick bond grilles or collapsible gates, and are integrated into the shopfront in terms of design, materials and colour.
- 6.44 External measures should avoid using solid roller shutters. This includes 'pin-hole' versions that rely upon internal illumination for any transparent effect. Solid shutters will only considered to be acceptable in exceptional circumstances as they are unsightly and can generate feelings of insecurity in those walking by, hide internal intruders and courage crime and anti-social behaviour such as graffiti.
- 6.45 Internal shutters do not normally need planning permission. Where internal shutters are installed they should be set back to leave a window display.
- 6.46 In the case of listed buildings, the installation of any shopfront security measures, external or internal, will require listed building consent. On listed buildings, there will be a presumption against the use of external security shutters and grilles.

Shutter boxes

6.47 Shutter boxes should be disc and should not project forward of the fascia or obscure any architectural features. They should be concealed wherever possible, for example set behind or within the fascia panel, the guide rails concealed within the frame of the shopfront and shutter should be close onto the stall riser.

Grilles

Roller grilles are preferable to solid or pin-hole shutters as they provide security without obscuring window displays and allow views of the shop interior, which enhances surveillance and security.

Removable grilles

- 6.49 Removable or collapsible grilles can be used internally or externally and in both cases allow a certain degree of visibility. These only require planning permission if installed externally. However, listed building consent will also be required for internal grilles in listed buildings.
- 6.50 Removable grilles are expected to remain in place only outside trading hours and should be stored inside at all other times. Any fixings should

- be discretely placed and must not harm architectural features or mouldings.
- 6.51 Where there is a recessed entrance it is preferable to install a 'Concertina style' gate between the openings.

Finishes

6.52 All grilles and shutters should have an acceptable finish. They should be coloured (painted, powder coated or stove enamelled) to match the rest of the shopfront, including signs. Uncoated shutters, galvanised steel, a milled finish or anodised aluminium are not considered acceptable finishes. In the exceptional cases where solid shutters are acceptable, original designs by artists will be encouraged provided they respect their location, particularly in Conservation Areas.

Burglar alarms

6.53 Burglar alarm devices must be sited so that they are both adequately visible as a deterrent but do not detract form the visual character of the shopfront.

Cash machines

- 6.54 Cash machines require planning permission and, in the case of listed buildings, listed building consent. Illuminated advertising for cash machines should be discreet and is subject to advertisement consent.
- 6.55 Cash machines (also known as cash points and ATMs) are only likely to be acceptable provided they are:
 - treated as an integral part of a building's design wherever possible;
 - not dominant in the shop display frontage in terms of size or materials;
 - positioned sensitively and not be located where queuing could cause problems;
 - · with minimal amount of display material;
 - located on the busiest elevation of a building to reduce the risk of robbery; and
 - fully accessible to all in both location and detailed arrangement.

In existing bank buildings of traditional design cash machines are most successfully inserted into existing stone recesses or beneath window bays.

Further information

- 6.56 Guidance on altering heritage assets within:
 - Historic England 'Easy Access to Historic Buildings' 2015 www.historicengland.org.uk
 - Historic England 'Easy Access to Historic Landscapes 2015 www.historicengland.org.uk

- 6.57 For further guidance on how to make shopfronts more accessible to all, see:
 - The Disability Rights Commission publication "Making access to goods and services easier for disabled customers: A practical guide for businesses and other small service providers
 - BS 8300-1:2018 'Design of an accessible and inclusive built environment. External environment. Code of Practice
 - BS 8300-2:2018 Design of an accessible and inclusive built environment. Buildings. Code of Practice

7. Designing safer environments

KEY MESSAGES

- The Council requires that developments demonstrate that they have been designed to contribute to community safety and security.
- Security features must be fully considered and incorporated at an early stage in the design process.
- Designing-against crime features, safe access and security measures must complement other design considerations and be considered as part of a holistic approach to designing and maintaining safer environments for all.
- Better designed environments support safer and healthier communities.
- Consideration will be given to the impact of measures on the surrounding area to ensure that there is not displacement of activity into surrounding neighbourhoods.
- Safer environments support healthier communities.
- 7.1 High quality design includes the consideration of community safety and minimising cirme and anti-social behaviour. This can create safe and attractive places to live, work and play and also prevent the need for security measures which can be expensive, unattractive and reactive in nature.
- 7.2 Design impacts on how people interact with places and therefore it is important that all new development in the borough is well-designed to ensure safer, welcoming environments for all. It is important that the prevention of crime and community safety is a key consideration in the design of new development in the borough.
- 7.3 Crime preventive design is an important aspect of achieving community safety and should be considered from the earliest stages of a development proposal and integrated into the design.
- 7.4 The aim of this guidance is to ensure that development contributes towards breaking down the link between the built environment and crime and anti-social behaviour (ASB), wherever possible, by ensuring that all developments consider and address any impact on crime and the perceptions of crime that may arise from the scheme.
- 7.5 Crime and the fear of crime can undermine people's quality of life, health and wellbeing. Planning can play an important role in reducing crime and the perception of crime and help to create places that are well-used, safe and secure.
- 7.6 This guidance relates to Camden Local Plan Policies C5 Safety and Security, D1 Design and C1 Health and Wellbeing.

- 7.7 This guidance applies to all planning applications that would result in a physical alteration to the built environment, or involve a change of use, that would have an impact on community safety or crime and anti-social behaviour and the perception of them.
- 7.8 Any schemes that alter the streetscape or provide new streets must also be carefully designed to ensure that safe, connected and efficient streets are created or maintained.

General principles for designing safer environments

7.9 In accordance with Local Plan Policy C5 Safety and Security, the Council will require applicants to demonstrate that all impacts of their proposal on crime and community safety have been considered and addressed. Applicants should be able to demonstrate that they have consulted Police Design Out Crime Officer (details of which can be found at www.securedbydesign.com) and that proposals take into account the advice given and achieve Secured by Design certification, where appropriate.

Police Design Out Crime Officer - can provide professional advice on designing out crime. including the Secured By Design accreditation scheme.

Designing out crime - a method of minimising crime by designing or organising the environment in such a way that the opportunity for crime is reduced and potential offenders feel exposed and uncomfortable.

- 7.10 It is important that we understand the impact of development at a local level. Considerations will be given to the strategic management of places on a neighbourhood level. Where measures are designed to resolve issues in a particular area, the prevention of displacement to another area must be carefully considered. It is important that healthy streets are maintained at a neighbourhood level.
- 7.11 Good urban design will significantly reduce opportunities for crime and anti-social behaviour. Security features should be considered early in the design process as it can be more difficult to incorporate features in a sensitive way at a later stage. It is important to take a proactive approach at an early stage to reduce risks and opportunities for crime and ASB to occur, rather than relying on reactive measures such as CCTV, which should only be used as part of a package of measures to reduce crime. Incorporating designing out crime features into a development should complement other key design considerations and high quality architecture and design should still be achieved. Considering good design early in the design process will lead to a better quality development overall.

7.12 Applicants should consider:

- good urban design principles, including active frontages to buildings and interesting and innovative design treatments that can reduce the need for physical barriers;
- the personal safety of people using the development and the locality;

- using a local assessment of design to ensure that places are both well-connected, safe and secure;
- the effect of designing against crime on properties adjacent to and in the vicinity of a development;
- avoiding proposals that take an inward looking approach tend to result in unattractive and oppressive, unwelcoming environments for both residents, passing pedestrians and the wider community.
- the design of streets to promote safe behaviour: a good quality public realm and well-connected development can stimulate activity and encourage positive behaviour and positive use of the wider neighbourhood.
- All development should seek to contribute to and enhance the quality of local places.

Active frontage: Building frontages which add interest and life to public spaces, through the use of doors and windows or shopfronts which generate use and enable natural surveillance.

7.13 The Council expects developments to reflect the considerations contained in National Planning Practice Guidance, 2014. This identifies seven attributes of sustainable communities that are particularly relevant to crime prevention. Therefore, we expect the following elements to be considered in planning proposals:

Access and movement	to, from and within any development	It is important that places are designed with well-defined routes, spaces and entrances that provide for convenient movement without compromising security.
Structure	layout, type and design of buildings, and of public space	Places should be structured so that different uses do not cause conflict.
Surveillance	maximisation of overlooking, lighting, the promotion of active frontages and through the introduction of crime prevention	It is important that all publicly accessible spaces are overlooked and located in visible locations.
Ownership	clear delineation between public, communal, semi-private and private space	Places should promote a sense of ownership, respect, territorial responsibility and community
Physical protection	strengthening of the security of building in order to reduce or minimising the risk of attack or	Places should include necessary well-designed security features as required.
Activity	compatible mix of uses and attractiveness and sustainability of any public	Places should be designed to ensure and encourage that the level of use and activity is

7.14 Refer ence should also

Management inclusion of details of management and maintenance maintenance systems where appropriate

Places should be designed with management and maintenance in mind, to discourage crime in the present and in the future

be made to the the ODPM publication Safer Places - The Planning System and Crime Prevention (2004), which, although superseded by national planning policy guidance, still provides useful and relevant guidance for design and access and crime impact statements.

7.15 The Council will require all developments to incorporate appropriate design, layout and access measures to help reduce opportunities for crime, and allow for better maintenance and management of buildings and spaces. We require a crime impact assessment as part of a Design Statement to be included with all applications for major development (10 residential units or more or for sites of 1000 sq m or more). This should demonstrate that any impact on crime and antisocial behaviour has been considered, addressed and, where appropriate, designed out. For smaller schemes it will be expected that designing against crime principles will be incorporated into the scheme. These designing against crime principles are set out in National Planning Practice Guidance, 2014.

Design Statement: Documents that explain the design thinking behind a planning application. They should show that applicants have thought carefully about how everyone will be able to use the places they want to build.

Addressing Community Safety Concerns

- 7.16 Crime and fear of crime are a significant concern for many of Camden's residents businesses and can undermine people's quality of life, health and wellbeing.
- 7.17 The Council will require all developments to incorporate appropriate design, layout and access measures to help reduce opportunities for crime, the fear of crime and to create a more safe and secure environment.
- 7.18 It is often more difficult to maintain design quality and building integrity with retrofit security measures. The Council will require an assessment including evidence to support the proposed approach.
- 7.19 To enhance community safety, developments should:
 - Incorporate design principles which contribute to community safety and security. The Council recommends that where possible developments incorporate Secured by Design (SBD) physical protections and compliance with the relevant Secured by Design award scheme. Crime Impact Assessments will also be sought for major developments.
 - maximise accessibility and inclusivity by encouraging usage of safe routes to, from and through developments;

- achieve high quality design and layout of pedestrian, cycle and vehicular routes into and within the site, including how these integrate with existing street and route patterns;
- effectively integrate lighting and the use of CCTV, where appropriate to promote safety and sense of wellbeing;
- consider accessibility and ease of movement through a development scheme, which can enhance overlooking, thereby reducing the opportunity for crime and anti-social behaviour and increasing perceptions of personal safety and wellbeing.
- ensure that the design and placement of open spaces and children play areas enable natural surveillance and overlooking
- ensure any communal areas encourage use by all ages with mutual respect
- direct pedestrian routes that have a purpose and do not compromise the security of an area
- use the opportunity of significant new development to take a neighbourhood approach to promote positive design features that encourage a better sense of place and community to reduce the need for remedial security measures.

Community safety and the use of planning obligations/CIL (community infrastructure levy)

- 7.20 Where an otherwise acceptable development could have potentially negative impacts on local community safety, either through its uses, hours of operation, or its design, the Council will require the developer to undertake or fund appropriate site related works or measures to minimise these impacts, which may be secured through a Section 106 Agreement.
- 7.21 Developments of the following types may require a planning obligation to address community safety issues:
 - Developments of the following types may require a planning obligation to address community safety issues: New proposals (generally those considered "major" or over 1000 square metres) for leisure facilities and venues including uses such as gyms, leisure centres and cinemas that are likely to operate late at night. Any development proposals for entertainment venues will be expected to contribute to improving local safety (e.g. through CCTV coverage);
 - Most cafes, restaurants, public houses and clubs with late night opening (generally those that could hold 100 or more people).
 With applications for new licensed premises (including clubs), the use of security measures around entrances and vicinity management may be required. This will be especially important in the areas identified as having relatively high levels of crime;
 - Major town centre and high street developments including retail, hotel, office and mixed use developments that may be open into the night and/or are substantial enough to generate significant

- increases in visitor numbers and use of local public transport facilities:
- Major residential developments (over 10 units) that suffer from poor public transport accessibility and/or poor pedestrian routes and linkages to public transport facilities, local shops and community facilities;
- Developments located in the vicinity of a canal or waterway; and
- Developments that have specific user or design requirements, such as secured rear servicing, that have implications for the quality of pedestrian routes and streets (e.g. high, blank walls and blank elevations).
- 7.22 Whilst many measures can be addressed through good design planning obligations (which could take the form of financial or non- financial) may be sought to address a range of issues set out below. Where the measures are directly related to the acceptable development of site they will be secured through section 106 with more area based generic improvements being funded the through the CIL:
 - Improving and creating safer routes for cyclists directly serving and in the vicinity of the development;
 - Improvement or provision of lighting to established or proposed pedestrian routes and cycle routes to make them safer;
 - Rerouting of or controlling access to underused and potentially dangerous paths and links such as subways and alleyways which serve a limited purpose;
 - Improvements to housing estates in the vicinity of the development at risk of an increase of Anti-social behaviour and crime as a result of it;
 - Environmental improvements that contribute towards improving safety in town centres, Central London areas and other areas affected by a development, e.g. landscaping works to improve visibility and removing areas of concealment;
 - Improvements to the accessibility, safety and quality of transport infrastructure and facilities serving the development;
 - Works to improve the accessibility and safety of waterways and towpaths in the vicinity of the development;
 - Community initiatives which may form one strand of crime prevention e.g. youth projects, provision of community safety officers/street wardens;
 - Safety improvements to existing or proposed public facilities and car parks where new developments may be located; and
 - Providing new and supplementing existing CCTV schemes including management and maintenance.

Movement and Gating

7.23 Gating will only be considered as a response to crime and Anti-social behaviour (ASB) in exceptional circumstances. Gating can be seen as a solution to problems of crime and anti-social behaviour. However, gating and other ways of restricting access to developments can have a divisive effect on communities and neighbourhoods, creating separate

residential areas and often necessitating long alternative routes. They can create and reinforce negative perceptions of an area. Therefore, as set out in the Local Plan and stated above, the Council will resist gating as a solution to crime and antisocial behaviour problems unless there are exceptional circumstances. The security of the local environment and the wider neighbourhood must be addressed through a holistic approach.

- 7.24 For any proposal for gating a development or area, the Council will seek evidence of active support from those who will be impacted by gating and other measures to respond to perceived and evidenced anti-social behaviour and crime. Evidence of alternative steps that have been taken to address any problems around anti-social behaviour and crime or fear of crime must be provided.
- 7.25 Retrofitting gating measures will only be considered where there is no demonstrable impact on the design quality of buildings and the wider neighbourhood.
- 7.26 Rather than gating we wish to see developments enhance community safety by maximising accessibility through encouraging purposeful and safe routes to, from and through development. Good design, lighting, spaces that are overlooked, the use of CCTV where appropriate, and public accessibility can reduce the opportunity for crime and anti-social behaviour. We will consider time limiting permissions for gating, thereby allowing flexibility should any incidents of crime and anti-social behaviour decrease.
- 7.27 The Council expects that developments will demonstrate the accepted principles of good urban design as laid out by National Planning Practice Guidance which sets out the objectives of urban design. (See paragraph 2.9 of this document for guidance on the principles of good design). A principle particularly relevant to movement and gating is "Ease of movement a place that is easy to get to and move through. To promote accessibility and local permeability by making places that connect with each other and are easy to move through, putting people before traffic and integrating land use and transport." Furthermore development should seek to provide direct pedestrian routes that have a purpose and do not compromise the security of the area.
- 7.28 Places should be designed to be safe and attractive and prevent crime and antisocial behavior. The impacts of proposals on crime and community safety should be considered and addressed from an early stage in the design process to prevent the need for reactive security measures.
- 7.29 Any applications which seek to reduce access to, from or through public areas will need to:
 - explain clearly the rationale for the reduction in access and demonstrate that it is an appropriate solution, which minimises negative impacts in, adjacent to and within the vicinity of the development;

- provide evidence of anti-social behaviour and crime to support the proposed restricted access; and
- demonstrate the alternative steps that have been taken to address the problems.
- 7.30 The Council will consider whether the proposed restriction will:
 - have an adverse impact on accessibility in the local area by reducing the opportunity for local people to use established routes. For further information refer to CPG Access
 - result in the loss of natural surveillance by neighbours and passers-by

 thereby increasing the opportunity for crime and anti-social
 behaviour;
 - necessitate long alternative routes to take account of the proposed restriction:
 - have an adverse impact on the community cohesion and security of the local environment by creating separate residential areas;
 - have an unacceptable adverse impact on the safety or perception of safety adjacent to and in the vicinity of the development;
 - prevent the type of anti-social behaviour crime evidenced by the applicant; and
 - prevent unauthorised entry into the development.

Licensed premises and alcohol related violence

- 7.31 Licensed premises, because of their nature can be the location of alcohol related violence. This can be limited by good design, employing open layouts and maximising natural surveillance where possible.

 Where an application is received for alterations to new or existing licensed premises, the Council will seek to:
 - maximise visibility into the premises by ensuring, where possible, clear glass is used on all street elevations. Clear glass and window displays should be used maximise overlooking and visibility into and out of the premises; and
 - limit the number of entry points to a minimum.

Recesses

- 7.32 Recesses set-backs in the line of building frontages can be used as an architectural feature to add interest to a building. However, where schemes include recesses, including recessed doorways, these must be designed to avoid providing the opportunity for anti-social behaviour or crime.
- 7.33 In consultation with the Council's Building Control Service and the Fire Authority, opportunities can be taken to reduce the number of emergency exit doors within recesses or minimise their impact. Bringing the doors forward should be investigated when schemes are being designed, by:

- allowing the doors to open inwards, where there are 60 users or less of emergency exit doors and it is not a licensed premises:
- allowing the door to continue to open outwards if there is a private forecourt which it can open onto. Measures must be put in place to divert pedestrians away from the opening arc of the doors; and
- allowing for the outward opening of the door where there are 60 or more users and the footway is very wide.
- 7.34 Where bringing the doors forward is deemed unacceptable, it should be ensured that:
 - the recess is no deeper than a recommended 600mm or no greater than required for the opening of the door within the recess;
 - the edges of the recess are angled to improve visibility;
 - · transparent elements are incorporated into the door;
 - the recess is widened so that it does not create hidden spaces; and
 - where appropriate and if the building is unoccupied for periods of time, open-weave grille shutters or collapsible gates are installed, to be opened when the building is occupied.
- 7.35 In all circumstances, overlooking of the recess should be maximised where possible by considering replacing the emergency exit door with an all glazed or top half glazed door with thick laminated glass. An open weave grille can be installed internally for additional security. Further guidance is contained within the Shopfronts section of this guidance.

Walls and fences

7.36 Careful consideration should be given to walls and fences, or other boundary treatments. If boundary walls are used in certain locations, where anti-social behaviour is identified as a problem, angled tops could be used to avoid the wall being used as an informal seat. Further guidance is contained within the Landscape design and trees section of this guidance.

Public realm and street furniture

Street furniture - A collective term for objects and pieces of equipment installed on streets and roads, including benches, bollards, post boxes, phone boxes, streetlamps, traffic lights, traffic signs and bus stops.

- 7.37 The design of streets, public areas and the spaces between buildings, needs to be accessible, safe and uncluttered. Well-designed street furniture and public art in streets and public places can contribute to a safe and distinctive urban environment.
- 7.38 All features within public space and elements of street furniture should be designed to make a positive contribution to community safety and discourage anti-social behaviour. Careful consideration should therefore be given to their location and detailed design. Street furniture should not obstruct pedestrian views or movement or be positioned to encourage anti-social behaviour or concealed areas.

7.39 The use of a site and overall site layout should also be carefully considered as these can also have a major impact on community safety.

Cash machine boxes

7.40 Cash Machine boxes are stand-alone structures located on the footway, which house cash dispensing machines (Automatic Teller Machines (ATMs)). They should be situated in well surveyed areas and designed to ensuer the safety of users. The Council will resist the siting of these in areas of high crime. Permission will only be granted where the Police Design Out Crime Officers believe that it would not encourage crime or interrupt important sightlines. Where they are allowed, the design should ensure maximum visibility into and through the proposed structure. Please see section 7 Shopfronts, in this guidance for further information on cash machines.

Telephone boxes

- 7.41 Although the Council has only limited and discretionary control over the siting and appearance of public call boxes, we are consulted on the siting of new telephone boxes on the public highway. In all cases we will request that the provider demonstrates the need for the siting of the new facility. We will consider whether kiosks add to the street clutter and if there are existing phone kiosks in the vicinity. In certain areas of the Borough, telephone boxes can be seen as providing opportunities for crime and anti-social behaviour and in these areas we will consider whether the proposed location will have an impact on crime levels.
- 7.42 All new phone boxes should have a limited impact on the sightlines from or of the footway and should not hamper pedestrian movement. The size of the structure that the phone box is in should be minimised to limit its impact on the streetscene and to decrease the opportunities for crime and anti-social behaviour. The remaining minimum footway width should comply with the Transport for London Streetscape Guidance and Pedestrian Comfort Guidance, and with Camden's Streetscape Design Manual.. Designs which are dominated by advertising space are not acceptable. Any advertising should not be placed where it significantly reduces natural surveillance or CCTV coverage of, or into, the call box. Designs should seek to maximise views into and through the phone box and along the footway. Furthermore where any phone infrastructure also includes advertising, the guidance on advertising should be taken into account.

Lighting

- 7.43 Good lighting can have a number of benefits, including:
 - enhancing the built environment by increasing the potential for natural surveillance;
 - reducing the opportunity for criminal activity to take place;
 - where crime does occur, increasing the likelihood of it being seen, challenged and/or reported; and

- ensuring that CCTV footage is of sufficient quality to assist in the detection of crime.
- 7.44 For more guidance on the effective use of lighting for crime prevention benefits see <u>Lighting against Crime Guide: A guide for crime reduction professionals</u>, 2014.
- 7.45 Where used inappropriately, however, it can result in light pollution which is intrusive and can have an impact on residential amenity and wildlife. It can also result in pooling of light which means that pedestrians walk from areas well lit to those with little light. This impacts on their perceptions of their own safety and can influence the way in which they use their environment.
- 7.46 We will seek to encourage good quality lighting provision in all developments to use metal halide lamps or the equivalent and high quality refractors where appropriate to maximise the perception of colour and increase the controllability of where light falls. This will encourage uniformity of light provision. Uniformity of light is very important in people's perception of how well an environment is lit and has a greater impact than absolute lighting levels. It is also necessary for people with sight impairments, whose eyes adjust to different light levels more slowly than fully sighted people. Lighting should be designed so as to minimise glare and reflection problems.

Metal halide lamp - A type of light source used in a variety of applications which produces a large amount of quality light without being a very large, bulky light bulb.

- 7.47 Where lighting is provided to increase on-site security, this should not have an adverse effect on the perception of lighting levels in areas adjacent to the site and where possible should enhance this provision.
- 7.48 Mounting of lighting should be considered to ensure that it is resistant to vandalism and does not act as a climbing aid.

Landscaping

7.49 Where landscaping is created it can be important to consider sightlines as the landscaping matures. There may be a requirement for a maintenance agreement to ensure that planting as it matures does not impact on sightlines and visual connections or CCTV coverage.

Maintenance of public space

- 7.50 How an area is maintained can have a major impact on people's perceptions of crime and anti-social behaviour. Where a development creates public space the Council would usually seek the provision of a management and maintenance plan from the applicant. Cost effective ongoing maintenance and management should be incorporated at the design stage.
- 7.51 All major applications that include external space must be accompanied by a detailed scheme for landscaping which should include proposals for

long-term maintenance and landscape management in accordance with the Council's Local Area Requirements.

Car parks

7.52 In line with Policy T2 (Parking and car-free development) of the Camden Local Plan, the Council is seeking car-free development throughout the borough. Where it has been satisfactorily demonstrated that an element of car-parking is essential, planning applications for car parks should demonstrate that they are well-lit and well-secured in order to discourage anti-social behaviour. Any underground car parks in particular should be securely designed and access limited to users. Effective access control, lighting, maintenance and safety measure for users, vehicle and space should be incorporated at the design stage.

Anti-terrorism

7.53 Terrorism can pose a threat in some areas of the borough. It is beyond the scope of this document to deal with these in detail but we will work with counter terrorism security advisors (CTSAs) on a case by case basis in conjunction with the Council's Designing-Out Crime Officers who are the first point of contact for counter terrorism assessments. Where appropriate the principles of the Government guidance, Crowded Places: The Planning System and Counter Terrorism should be applied.

Conservation areas and listed buildings

- 7.54 Incorporating designing out crime features into a development should complement other key design considerations such as the character and appearance of conservation areas and listed buildings. Measures for designing-out crime will require careful consideration in these often more sensitive settings and some may not be considered appropriate within conservation areas or within the setting of a listed building. In these cases imagination and care should be used to come to a sensitive alternative solution.
- 7.55 Secured by Design bronze development award can be applied for in developments with conservation and heritage constraints. Effective safe access and security should still be achieved within the limits of the constraints.

Design and access statements

- 7.56 For all applications that may have an impact on crime, anti-social behaviour orcommunity safety, applicants should demonstrate within Design and Access Statements their understanding of the local issues relating to crime, and how the design will address them. In these situations, Design and Access statements should outline:
 - Current levels of crime and anti-social behaviour in the immediate area:
 - Activity levels in the streets and public spaces at all times of the day and night;

- The extent of natural surveillance of neighbouring properties, streets and public spaces; and
- Any other relevant local characteristics.

Further information

- 7.57 For further guidance on designing against crime:
 - Safer Places: The Planning System and Crime Prevention, ODPM, 2004 although superseded this still contains useful guidance
 - National Planning Practice Guidance
 - Secured by Design Award Schemes
 - Designing out Crime: A designer's guide Design Council and Home Office, 2011
 - "Design and Access statements: how to use them", 2014

8. Storage and collection of recycling and waste

KEY MESSAGES

Developers should ensure that all waste systems and storage areas in new developments or refurbished developments are:

- designed to provide adequate space for the temporary storage of all types of waste, including internal storage areas with sufficient space for the separation of temporary storage of all recycling, food waste and residual waste;
- sensitively designed and located in relation to the local environment especially in conservation areas and listed buildings;
- safely located and accessible for all users, including waste contractors, and designed to minimise nuisance to occupiers and neighbours and their amenity;
- sufficiently flexible to accommodate future increases in recycling targets;
- designed to include where appropriate, innovative waste management solutions that increase efficiency and help meet and exceed recycling and other waste reduction targets.
- 8.1 The aim of this guidance is to ensure that appropriate storage and collection arrangements for all types of wastes (e.g. recyclables, food waste, general waste and bulky waste) is provided in all new developments in Camden. It seeks to assist those involved in the design and management of buildings to best provide for the storage and transfer of segregated wastes to maximise the type and amount of waste that can be sent for recycling in order to meet the Council's ambitious targets.
- 8.2 This guidance relates to <u>Camden Local Plan</u> Policy CC5 Waste which requires developments to include facilities for the storage and collection of waste and recycling. Information to demonstrate that Policy CC5 has been met must be provided for the following types of development:
 - all new commercial and residential developments;
 - adaptations to existing builds that significantly change the amount of floor space and on-site waste; and
 - other changes in activities that require planning permission and significantly change the amount of waste generated on-site. The recommended form of providing the above information is through a waste strategy.
- 8.3 The Camden Local Plan aim is to reduce the amount of waste produced in the borough and increase recycling and the reuse of materials to meet the London Plan targets of 50% of local authority collected waste to be

- recycled or composted by 2020, and the aspiration to achieve 60% by 2031.
- 8.4 This guidance relates to the <u>British Standard BS5906-2005 Waste</u> management in buildings, the <u>Waste Framework Directive</u>, <u>Section 34 of the Environmental Protection Act 1990</u>, the <u>Waste Duty of Care Code of Practice 2016</u>, and the <u>London Plan</u>.
- 8.5 This guidance does not cover construction, demolition, excavation, or hazardous waste. For further information on these topics please refer to the Camden Planning Guidance on Energy efficiency and adaptation, particularly the Resource efficiency chapter.

Key aspects of waste and recycling storage and collection

- When a planning application is submitted, the Council will expect details of the proposed storage space for waste and recyclable material to be specified and agreed.
- 8.7 Developers should ensure that all storage areas and systems are design to meet current waste and recycling targets as a minimum, and are sufficiently flexible to meet more ambitious future targets.
- 8.8 All new build development, in particular those involving multiple dwellings or commercial units requiring communal bins, must submit a waste strategy alongside a planning application detailing arrangements for the management of all types of waste, as detailed in the Council's technical guidance. Developers should consult the technical guidance for further advice on space standards and other requirements before submitting a planning application.
- 8.9 Developers should, in their waste strategy, detail how they will encourage and enable occupants to participate in managing the waste generated within the development. This must include internal storage areas designed into the kitchen of each dwelling with sufficient space for the separation and temporary storage of all recycling, food waste and residual waste. The Council recommends that internal space sufficient to store 127L of waste, food waste and recycling per week is provided for properties with three bedrooms or less. This will enable occupants to segregate their waste into general waste, mixed recycling and food waste, and store it temporarily, until it can be transferred to shared bin storage points or the kerbside.

Waste collection in Camden

- 8.10 The Council currently offers waste collection of the following minimum volumes per dwelling with three bedrooms or less, per week:
 - 120 litres of bin, box or sack volume for general waste or 'refuse'
 - 140 litres of mixed dry recycling
 - 23 litres of food waste
- 8.11 There are two residential waste collection services offered in Camden:

- Kerbside collection generally appropriate for smaller and low-rise residential properties on a street collection schedule,
- Communal collection generally appropriate for larger and taller residential developments.
- 8.12 Commercial waste collection arrangements should be made with either the Council or an Environment Agency-approved licensed waste carrier for the collection of all waste types.
- 8.13 Please note that waste collection services in Camden are subject to change in the future. For further details please consult the <u>technical</u> <u>quidance</u> on waste collection, which will be updated as necessary.
- 8.14 Please see the sections below for the waste storage space standards and transfer arrangements that apply to each of above collection services.

Residential kerbside collection

- 8.15 Kerbside collection is generally appropriate for single-family homes, smaller developments of flatted properties, small cul-de-sacs, flats above and below shops, and live-work properties.
- 8.16 Where there are more than three bedrooms, sufficient additional volume should be provided (i.e. 20L for general waste per additional bedroom plus 20L for mixed recycling per additional bedroom). It is generally assumed that smaller flatted properties have on-street access for collections (i.e. sack, box or 240L bin).
- 8.17 Developers should, where necessary, consider provision of secondary transfer arrangements at the kerbside boundary edge, in a marked holding bay, exterior cupboard, shelter or enclosure.
- 8.18 For kerbside collection of bulk bins of 660L and above, the residential communal collection arrangements below applies; however the frequency for the general waste collection may continue to be fortnightly.
- 8.19 For further details on the types of wastes collected and options for bins, please see the <u>technical guidance</u>.

Residential communal collection

- 8.20 Communal collection is generally appropriate for estate complexes, larger flatted developments, cul-de-sacs and mixed-use developments. It also extends to any properties eligible for kerbside collection sharing a bulk bin (i.e. 660L and above).
- 8.21 Communal collection services for residential developments vary depending on the individual circumstances of the premises. It may be appropriate to implement a sequence of temporary bin storage locations and transfer activities and arrangements within larger residential development.
- 8.22 The requirements for managing waste will differ according to the type and size of development. Developers should refer to Approved

- <u>Document H Building Regulations 2010</u>, section H6 on Solid Waste Storage and to <u>British Standards EN BS 5906:2005</u> on the waste management in buildings.
- 8.23 For ground floor, street-facing dwellings that are part of a larger developments, the option of kerbside collection could also be considered, subject to consultation with the collection service provider.
- 8.24 Recycling and waste reduction in larger and taller residential buildings can be particularly challenging. Recycling rates for tall buildings tend to be lower than for other types of residential developments. To overcome these challenges and to ensure that current and future waste targets can be met, developers of larger and taller residential buildings must demonstrate positive and proactive approaches to waste management, including ensuring that adequate space and infrastructure is provided and that there is active management and engagement by facilities managers. Developers are encouraged to engage with the Council at an early stage to discuss waste management options for tall buildings by contacting street.environment@camden.gov.uk.
- 8.25 Please see the section on 'Design and location of waste storage areas' below for further details on the design and location of waste storage areas. For waste storage space requirements for communal collection, please consult the technical guidance.

Commercial waste

- 8.26 This section applies to all commercial units, whether as part of industrial, commercial or mixed-use residential developments. It also applies to the commercial activity within live-work properties.
- 8.27 Occupiers of commercial premises must make an arrangement with either the Council or an Environment Agency-approved waste carrier for the collection of all wastes produced from the premises.
- 8.28 Developers must ensure that appropriate internal or external waste storage facilities are provided for commercial units within the building's curtilage. It is not permissible for waste to either be stored on the Camden public highways either overnight or on a regular basis without suitable permissions, suitable space for containment and a built storage building, chamber or cupboard.
- 8.29 Commercial units should generally have their own independent waste and recycling store and this must be separate from any residential bin stores. Where the same service collection provider collects it may be possible to apply for a permit or waste exemption for shared bin storage for certain types of waste produced, i.e. mixed recycling or general waste.
- 8.30 Developers should submit a waste strategy alongside planning applications for new build developments and for schemes for existing buildings which do not have a waste strategy. Where there is an existing waste strategy, the existing document should be updated and

- resubmitted as part of the planning application, including for extensions, change of use, or changes in commercial activity,
- 8.31 Please see the 'Design and location of waste storage areas' below for further details. For information about waste types and storage space requirements, please consult the <u>technical guidance</u>.
- 8.32 The Environmental Protection Act 1990 imposes a duty of care on any person who produces, imports, carries, keeps, treats or disposes of household, industrial and/or commercial waste ("controlled waste"). Developers should consult the Waste Duty of Care Code of Practice to ensure compliance with the above Act.

Design and location of waste storage areas

8.33 The table below sets out guidelines for developers in relation to the design and location of waste storage areas for commercial and residential waste storage and collection.

Location	 Buildings must have off-street collection areas at ground level. Bins must be secured or not accessible to the public footway because the risk of fire, theft and hazard for pedestrians. Built bin storage area doors must not open over the public footway or road. Measures should be taken to ensure that the visual impact of waste storage is minimised. Particular considerations should be given for listed buildings and buildings in a conservation area.
Convenience	 Residents and staff should not have to carry waste more than 30 metres from their front door. Occupants, collection crews, concierge or caretakers should not: carry waste sacks more than 15 metres transfer wheeled bins more than 10 metres manually navigate flights, steps, steep slopes or marked changes in level be required to cross a road or cycle pathway during any waste transfer activity.
Screening or covering	 External communal storage areas should be secure, i.e. caged or screened with suitable rain cover. Internal built storage areas should conform to <u>British Standard BS5906-2005 – Waste management in buildings.</u> Bin housings and foot locking ground structures can be installed around bins to support secure communal points for better waste presentation and provide communications holds for sticker labels or other information.
Signage	 Storage areas should be suitably lit and should be clearly designated by a suitable door or wall sign and, where appropriate, with floor markings.
Accessibility	 Storage must be designed to be fully accessible and comply with the Equality Act 2010. Developers should consult BS 8300:2009 The design of buildings and their approaches to meet the full range of needs of all people. Storage areas must be large enough to allow gangway access to all containers without needing to rearrange other bins within the space.

Access	For BS EN840 Eurobins or similar sized wheeled bins, the path	
paths	between the storage area and vehicle access area should:	
	 be free of steps or kerbs (a dropped kerb may be required) 	
	- have a solid foundation	
	- be rendered with a smooth continuous finish (i.e. no cobbled	
	surfaces)	
	- be flat, or slope down from the housing or chamber with a	
	maximum gradient of 1:20	
	- have a minimum width of 2 metres.	
Materials	The floor and walls of bin stores must be constructed and finished in	
and finishing	materials that are impervious and easy to clean.	
	Where appropriate, a trapped gully and water supply should be	
	provided to make cleaning easier.	
	Bin store doors should have retainers to allow Eurobins or similar who allow him to make a solid through with a state doors.	
Cototy and	wheeled bins to pass easily through without damaging the doors.	
Safety and	Poor location and poor design can lead to communal refuse/recycling storage group attracting anti-pagin habourous or being parenting anti-pagin habourous properties.	
anti-social behaviour	storage areas attracting anti-social behaviour or being perceived as unsafe.	
Denaviour	 Careful consideration should therefore be given to layout, land use, 	
	parking, landscaping, streetscape, boundary treatments, CCTV,	
	lighting, enforcement and public activity.	
Locks	Waste storage areas should be accessible from the street via key	
LOCKS	pad/digital lock, electronic fobs or 'FB' standard keys.	
	 Property managers should be advised that access provided will be 	
	shared with Council collection crews.	
	 Internal unlocking mechanisms should be installed in all bin stores 	
	and chambers where doors self-lock.	
	 Wheel foot locks and lid locking should be in place on all bins. 	
Fire safety	Fire safety guidance states that all wheeled bins should be 6 metres	
	or further from a building, unless the bins are in a purpose-built brick	
	bin store which has a roof and fire doors. See BS 9999:2008 Code of	
	practice for fire safety in the design, management and use of	
	<u>buildings</u> .	
	Caged or screened bins should be locked if in a public accessed area	
	and have a lid and wheel locking mechanism.	
	Municipal waste is highly combustible, all designed building materials	
	must be fire retardant.	
	Consideration should be taken to align with the fire strategy and fire	
	plans and take consideration for emergency access and egress	
	routes. Household storage containers, boxes and sacks should not be left in	
	 Household storage containers, boxes and sacks should not be left in atriums, gangways, shared communal areas or balconies. 	
Ventilation	 Internal bin stores must have lighting and have good ventilation to 	
and Lighting	minimise odours.	
and Lighting	Emergency lighting systems should be installed in bin rooms and	
	enclosed chambers.	
	Chologod chambors.	

Vehicle access

- 8.34 Developers must ensure that adequate vehicle access for the safe collection of communal and commercial waste is provided. This includes the adequate design of water drainage systems, lighting, parking allocation and management, vehicular access and egress, pedestrian and cyclist activity, and tree and leaf-fall management.
- 8.35 Access roads, manhole covers and gratings must be constructed to withstand a gross vehicle weight of 26 tonnes and axle loading of 11.5 tonnes. However, road access may need to be improved if systems for alternative waste transfer are adopted or an alternative service provider is required to access to collect the wastes.
- 8.36 Access should generally be level from the bin store to the agreed point of vehicle collection transfer. For communal waste there should be dropped kerb installed if there is a change in level or raised kerb on the public highways.
- 8.37 Where the tipping of bins occurs within the building's curtilage, consideration must be given to the lift height and tree cover, overhead structures or cables. A level hardstanding area or tipping bay should be clearly marked out at floor level where multiple bins are presented.
- 8.38 Bins should not be required to be moved further than 10 metres from the presentation point to the vehicle access and there should not be any steps or a steep gradient slope.
- 8.39 Due consideration must be given to the provision of limiting vehicle reversing activity and designing in-turning areas for collection vehicles within the development.
- 8.40 Allowances of a least one metre either side should be included when considering the width of access roads and gateways. Additional allowances will be needed if vehicles are required to approach from an angle.
- 8.41 For further details on vehicle access, please consult the <u>technical</u> guidance.

Innovation in waste systems, activities and equipment

- 8.42 The Council welcomes innovation in waste management that increases efficiency and helps meet and exceed recycling and other waste reduction targets.
- 8.43 For large residential, mixed-use, commercial and industrial developments, a range of systems for temporary waste storage, handling, on-site treatment, and collection could be considered. This should be built in accordance with British Standard BS5906-2005, in particular sections 4, 6, 7, 8, 9 and 10.
- 8.44 Potential systems include, but are not limited, to:
 - Macerators or 'In sink' systems

- Strategic recycling or litter bins for residential use
- Chute systems
- Compactors
- Bottle deposit schemes
- Communal gardens and community composting schemes
- · Lids and apertures for recycling
- Underground storage
- Public information and signage
- An Internal waste collection service
- Oil or used fuel waste deposit schemes
- Shared commercial and residential waste collections
- Mini-bulking and sorting areas
- 8.45 Please contact the Council at an early stage in the design process for further advice if you are considering implementing any of the above systems to better manage your building's waste. Please consult the technical guidance for further details.

9. Building services equipment

KEY MESSAGES

Building services equipment should:

- not harm occupant or neighbour amenity, health and/or wellbeing;
- be incorporated into the host building aesthetically;
- have a minimal impact on the environment; and
- not harm listed buildings, conservation areas or streetscapes.
- 9.1 Building services equipment, whether used for heating and cooling, communications, power, plumbing, ventilation, access, security or other services, if not considered appropriately, can cause significant visual blight and nuisance for neighbours and can negatively impact on conservation areas, listed buildings and be visually detrimental to the townscape.
- 9.2 Noise and vibration from building services equipment must be avoided as it can have a significant negative impact on health and wellbeing by causing disturbance and increasing stress levels.
- 9.3 The purpose of this guidance is to ensure that necessary building services equipment can be incorporated into development, while having minimal impacts. Impacts that are likely to require minimisation or mitigation include visual blight, light nuisance, noise nuisance and vibration, odour, and other environmental pollutants or nuisance.
- 9.4 This guidance relates to Camden Local Plan 2017 Policy D1 Design, Policy A1 Managing the impact of development, and Policy A4 Noise and Vibration.
- 9.5 This guidance does not specifically apply to renewable energy installations or telecommunications as they are considered in other guidance, although the general principles included here may be relevant. For further information see Energy Efficiency and Adaptation CPG or CPG Digital Infrastructure (section on Telecommunications equipment).

How should building services equipment be treated?

Amenity

- 9.6 In line with Local Plan Policy A4, the Council will only grant permission for noise generating development, including any plant and machinery, if it can be operated without causing harm to amenity, health or wellbeing.
- 9.7 Planning permission will not be granted for development likely to generate unacceptable noise and vibration impacts, in light of the

- negative impact that this can have on the health and wellbeing of residents.
- 9.8 When development that is likely to generate noise is proposed, the Council will require an acoustic report prepared by a qualified acoustic consultant/engineer to accompany the planning application. For further details on when an acoustic report should be prepared and what information it should include, please see Camden Planning Guidance on Amenity section 6 on Noise and Vibration.
- 9.9 Planning applications will be assessed with regard to the noise and vibration thresholds set out in Appendix 3 of the Camden Local Plan.
- 9.10 Planning conditions will be imposed to require that plant and equipment which may be a source of noise is kept working efficiently and within required noise limits and time restrictions.
- 9.11 Proposals for new noise or vibration-generating equipment close to residential and other noise-sensitive uses should include measures, such as sound-proofing, to mitigate and manage the impact of neighbouring uses.
- 9.12 Plant and machinery with moving parts must be separated or insulated from occupants and neighbours who are likely to sensitive to noise disturbance. Techniques to achieve this separation include the use of flexible ducting, or resilient mountings for structure-borne plant and machinery. For further details on mitigating noise impacts, please see Camden Planning Guidance on Amenity section 6 on Noise and Vibration.
- 9.13 Where mechanical or passive ventilation is required to remove odour emissions, the release point for odours must be located above the roofline of the building and, wherever possible, adjacent buildings.
- 9.14 Where ducting, plant or machinery are required on the outside of a building they must not obscure access to daylight and sunlight, or provide any nuisance for occupants of the development or adjacent buildings. For further details, please see Camden Planning Guidance on Amenity section 3 on Daylight and sunlight.

Design considerations

- 9.15 In new development, all building services equipment:
 - must be given the same level of consideration and quality in design as other elements;
 - must be integrated within the building or development structure;
 - must be incorporated into the external building design where, because of its nature, it cannot be integrated within the building; and
 - should not be a dominant feature of the building.
- 9.16 In relation to tall buildings, the potential visual impact of building services equipment is greater and additional care needs to be taken to ensure that it is considered at the design stage and is fully incorporated into the

- building structure. Roof-top plant should be concealed, usually behind a raised parapet.
- 9.17 In refurbished development, plant and machinery should be accommodated within the building structure, or incorporated into the design of external modifications. External plant or machinery should be avoided. If unavoidable, external plant or machinery should be positioned to minimise its visual impact.
- 9.18 Other design considerations for building services equipment include the following:
 - use of screening or other techniques to minimise the impacts of plant, machinery and ducting must, in themselves, not cause visual blight.
 - plant and machinery on roofs should not be visible from the street, public vantage points or from immediately adjacent buildings.
 - the design and materials used for plant, machinery and ducting, as well as for ancillary structures such as screening, where located on the exterior of the building, must be consistent with those of the building.
 - plant and machinery should be designed in such a way that does not lead to issues of health, safety and security.

Conservation areas and listed buildings

- 9.19 Special consideration should be given to the installation of building services equipment, such plant, machinery and ducting, on listed buildings and in conservation areas.
- 9.20 Design considerations for building services equipment in listed buildings include the following:
 - Listed building consent is required for the majority of works to listed buildings.
 - Confirmation as to whether consent is required should be sought from the Council in advance of any works commencing.
 - Undertaking a detailed building survey in advance of any works will help in identifying the most appropriate solution for accommodating building services equipment.
 - Installations must be in keeping with the design and materials of the building.
 - Installations should minimise the loss of, and permanent damage to, the historic fabric.
 - It should be carefully considered whether installing building services equipment internally or externally is most appropriate way to minimise harm.
 - The shortest or most direct route for cables, ducting or pipework might not be the most appropriate and a longer route may be less damaging.

- For further advice, please see <u>guidance from Historic England</u> on installing or replacing building services in historic buildings.
- 9.21 Design considerations for building services equipment in conservation areas include the following:
 - The visual impact of building services equipment should be considered, including views into and from conservation areas.
 - External solutions are less likely to be appropriate in conservation areas than in other locations.
 - Each conservation area has a Conservation Area Statement or Appraisal and Management Strategy which provides further guidance on specific issues relating to each area.

Further information about Camden's conservation areas can be found here.

Air-conditioning and renewable energy

- 9.22 Active cooling (air conditioning) will only be permitted where dynamic thermal modelling demonstrates that there is clear need for it and after other measures have been considered. All new development should submit a statement demonstrating how the 'cooling hierarchy' set out in London Plan has been considered. Please see Camden Plan Policy CC2 Adapting to climate change and the Energy Efficiency and Adaptation CPG for further details.
- 9.23 Where the need for air conditioning has been demonstrated, only the minimum number of air-conditioning units proved to be required should be installed.
- 9.24 Air-conditioning units can cause significant visual blight and their location should be carefully considered to minimise their visual impact, in accordance with the above guidance on design, conservation areas and listed buildings, and amenity.
- 9.25 Air-conditioning units can negatively impact health and wellbeing through noise and vibration. Measures to mitigate this impact, such as acoustic enclosures, should be included in development schemes in line with Local Plan Policy A4 Noise and vibration.
- 9.26 Plant and machinery, particularly where located on roofs, must not preclude the installation of required onsite renewable energy facilities as part of the development. Consideration must also be given to the possibility of future renewable energy installations.

Other considerations

- 9.27 Other design considerations for building services equipment include the following:
 - Secure access to plant and machinery must be provided to allow for convenient and safe servicing and replacement of installations.

- Machinery must be properly installed and maintained to ensure that impacts are properly mitigated and the situation does not deteriorate over time with continued operation.
- Plant and machinery should be located as close as possible to their end use, e.g. boilers should be located near to the hot water or heating users, to minimise use of ducting materials, loss of resource and visual blight.
- Disused plant, machinery and ducting must be removed from the exterior of buildings before replacements are be installed.