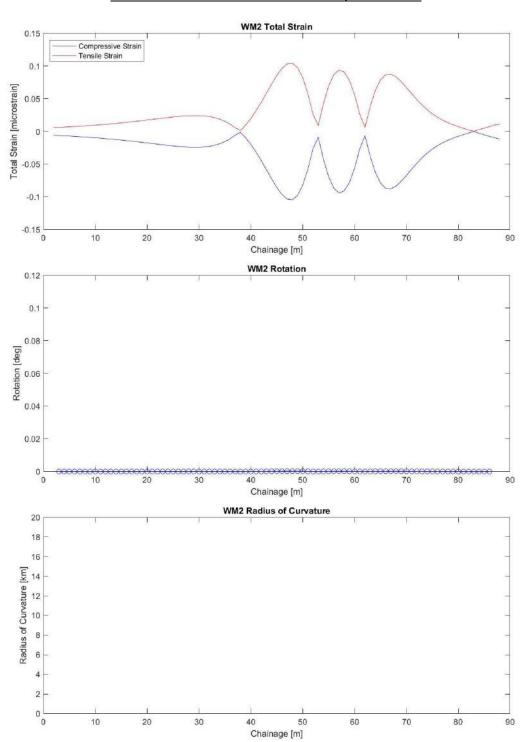
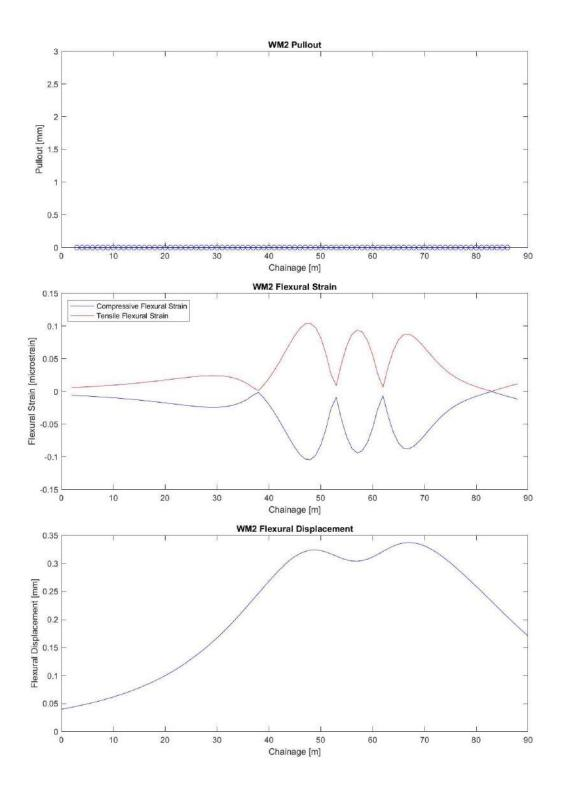
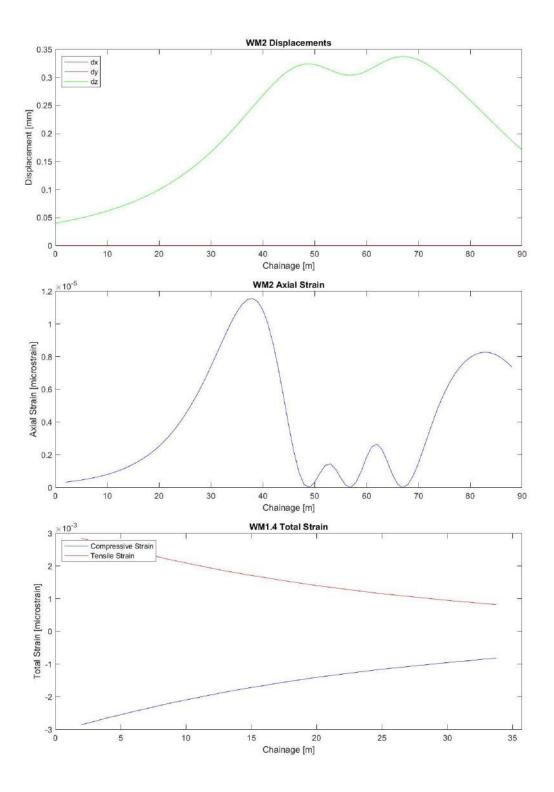


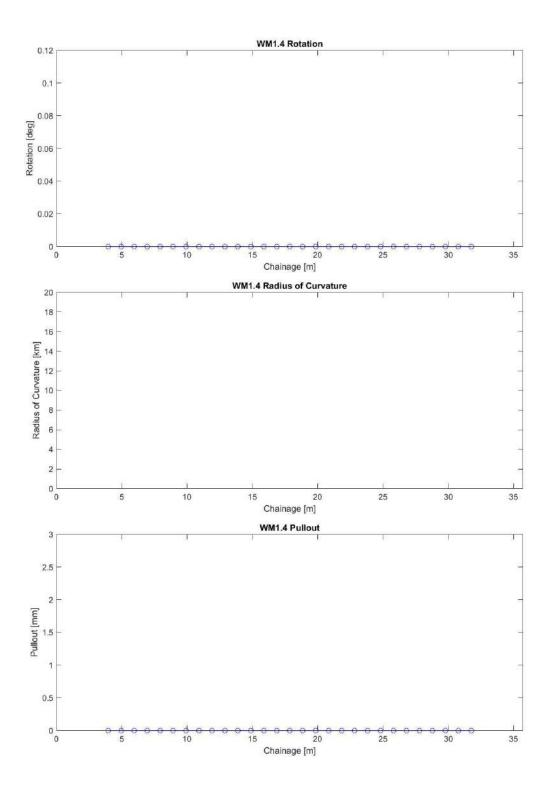
## **APPENDIX 10 – THAMES WATER ASSETS - RAW DATA PLOTS**

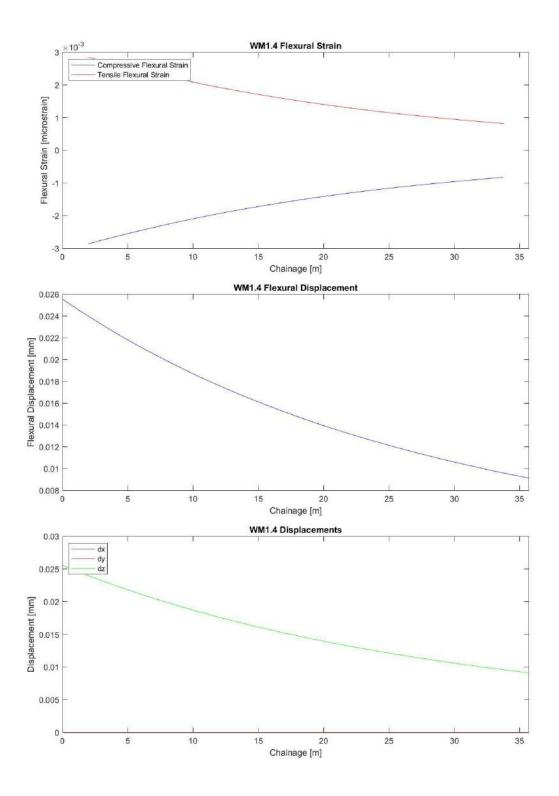


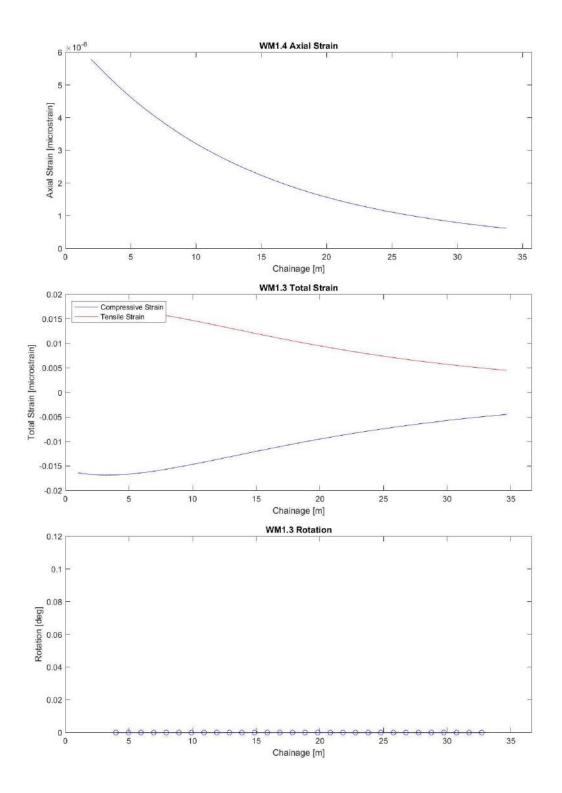
Method 1 - Demolition and Excavation, Short-Term

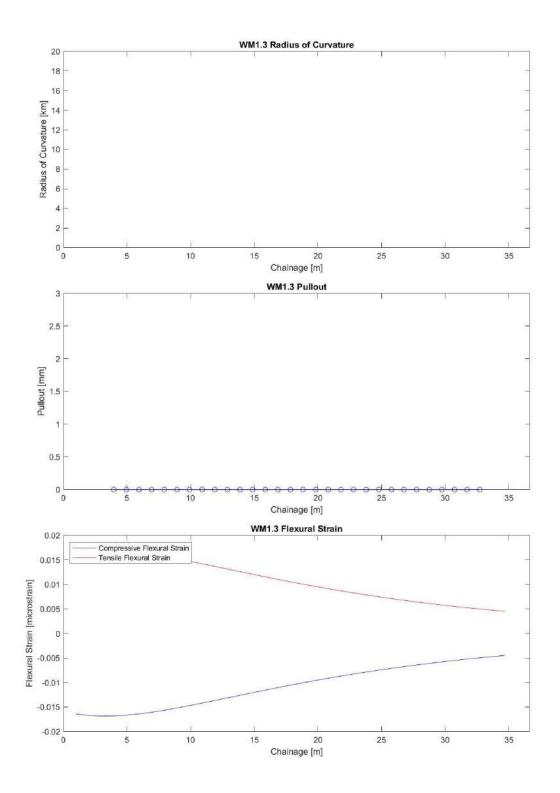


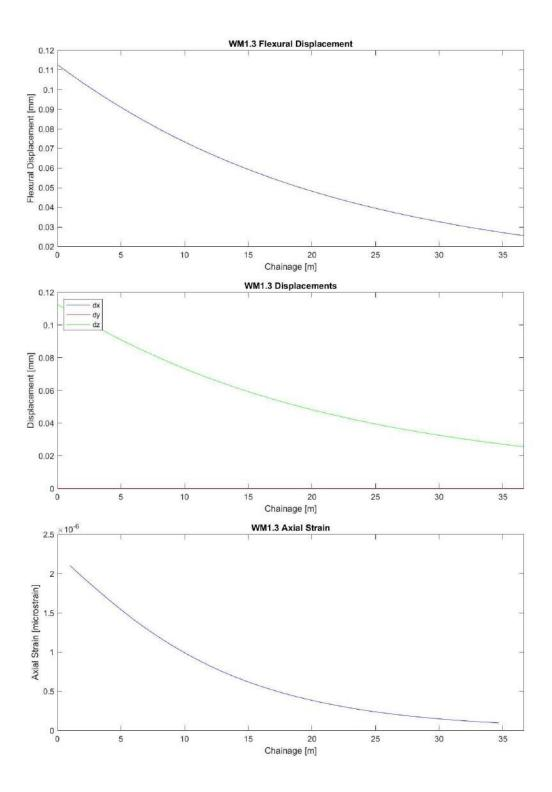


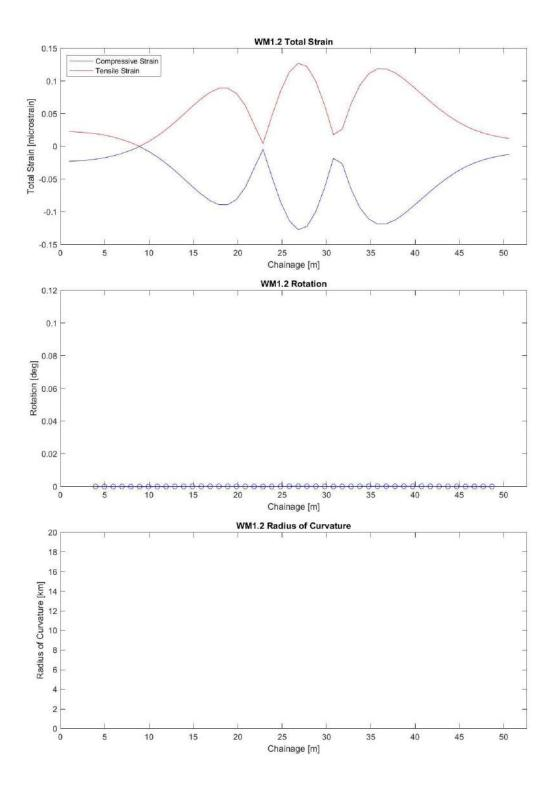


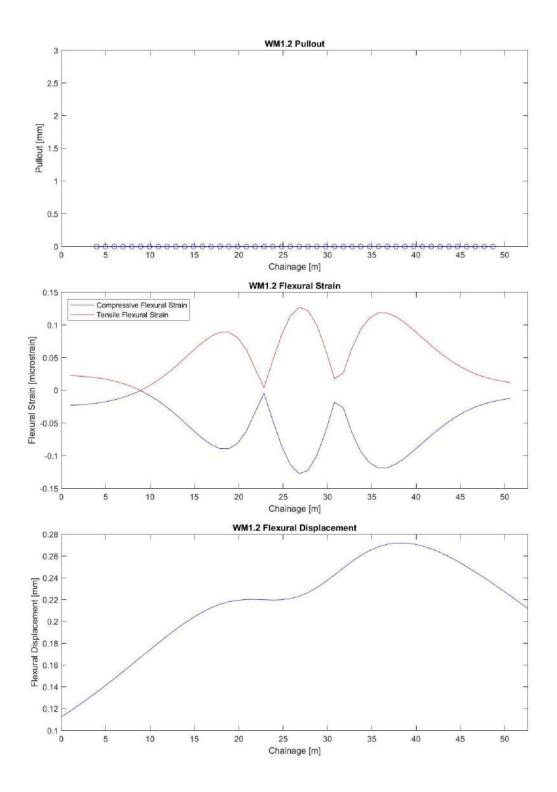


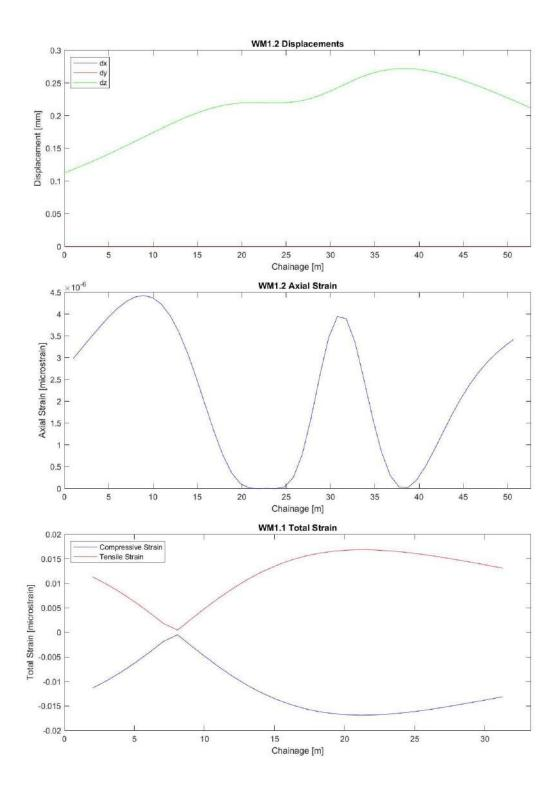


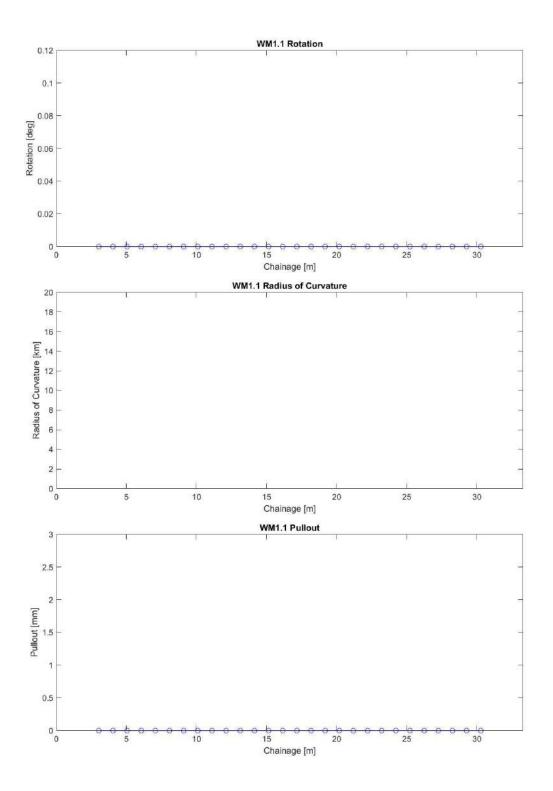


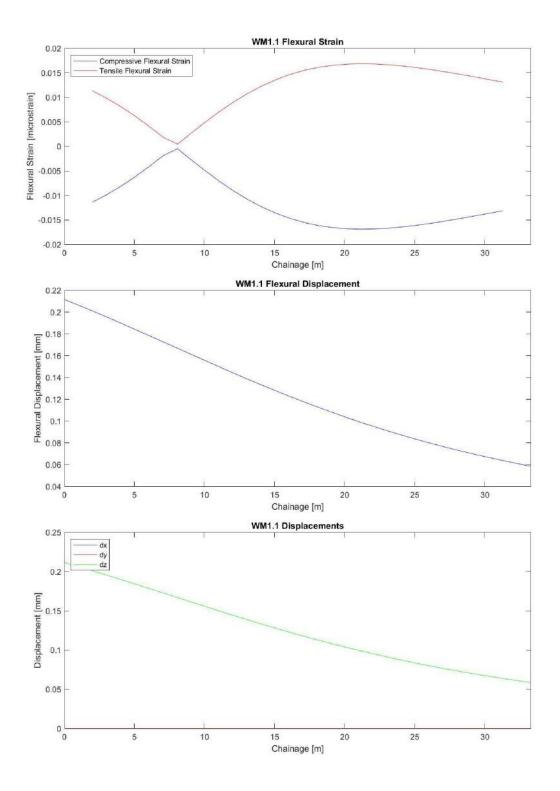


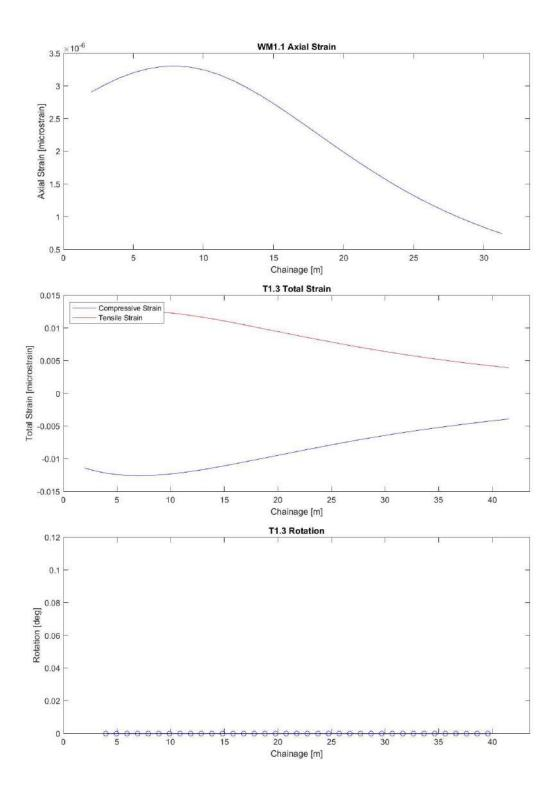


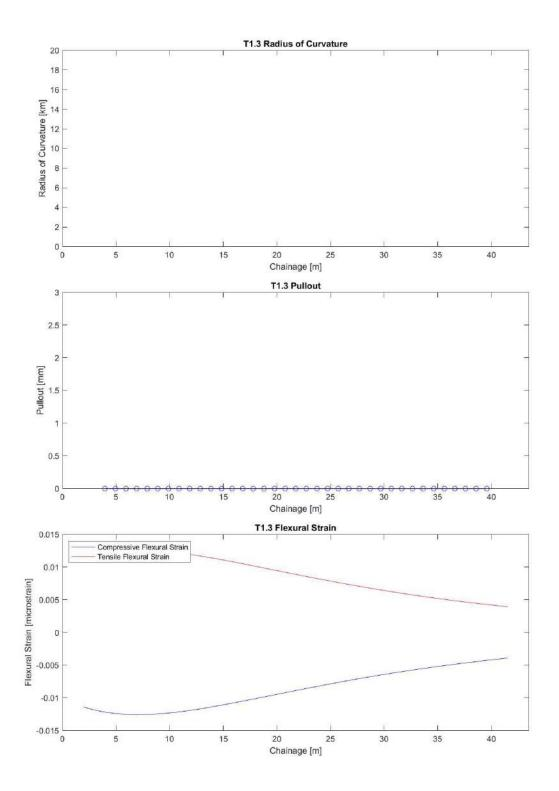


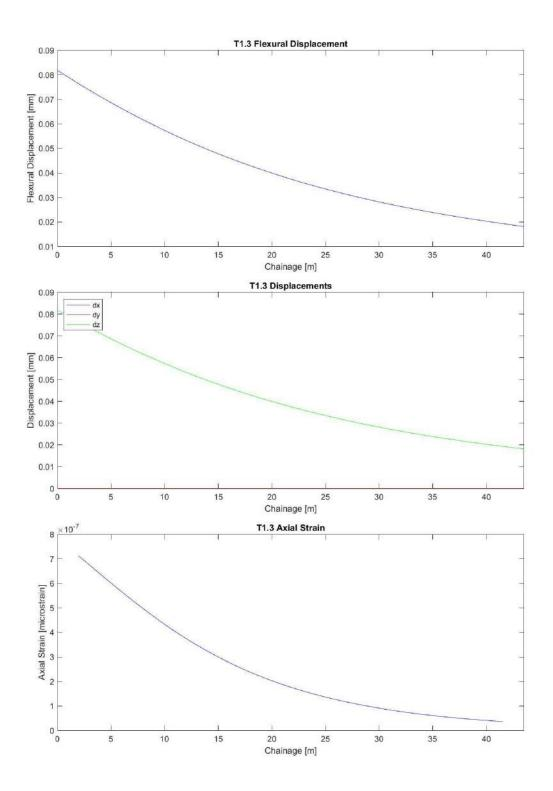


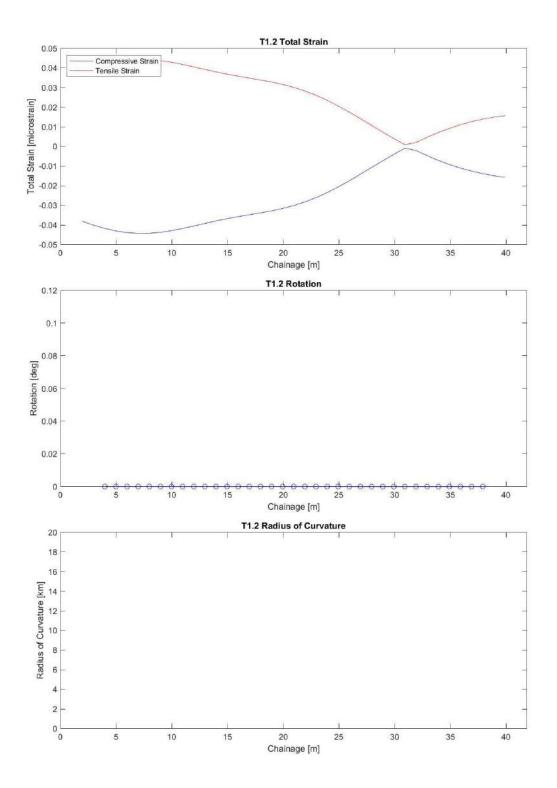


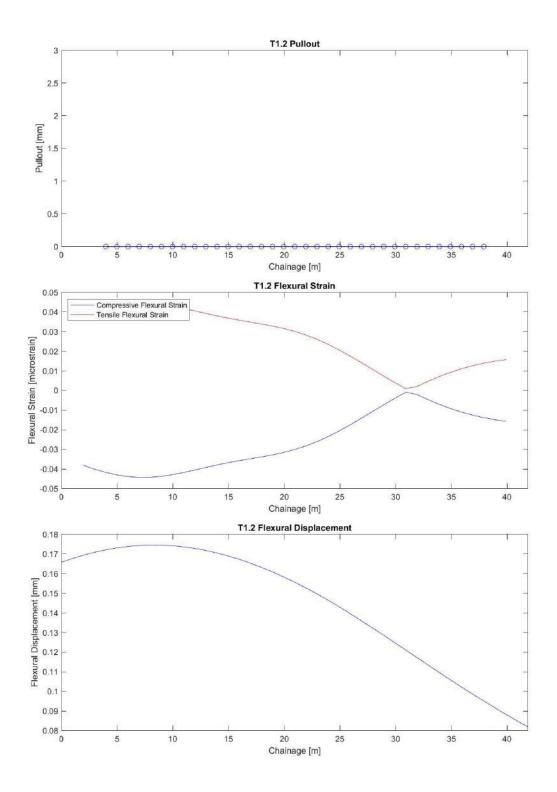


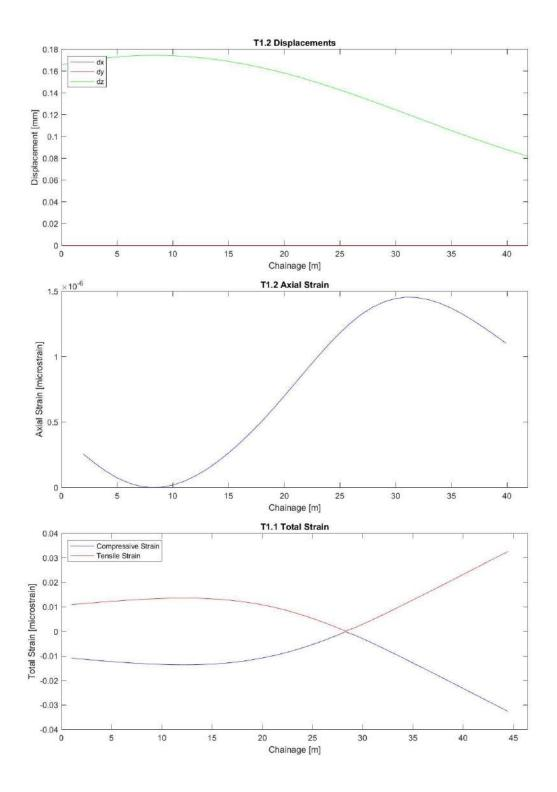


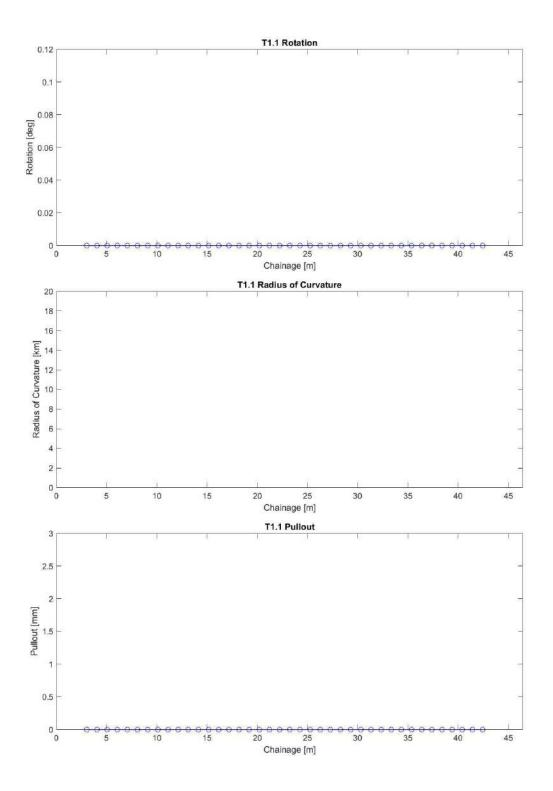


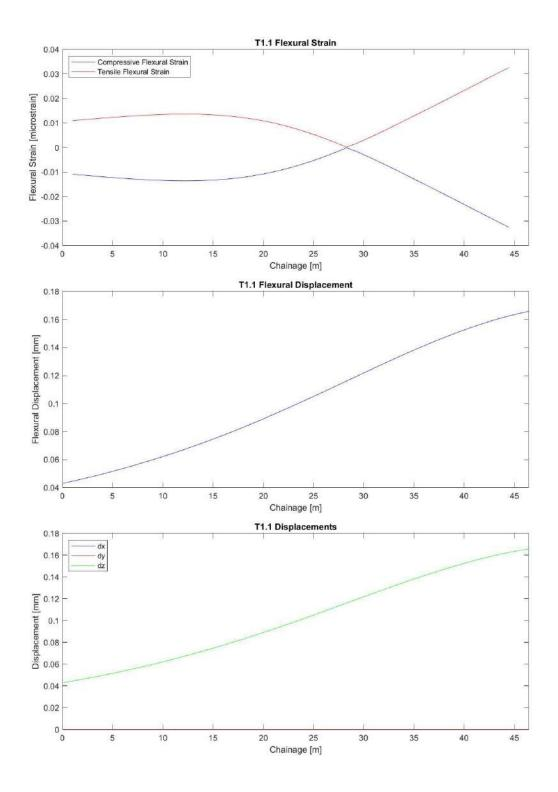


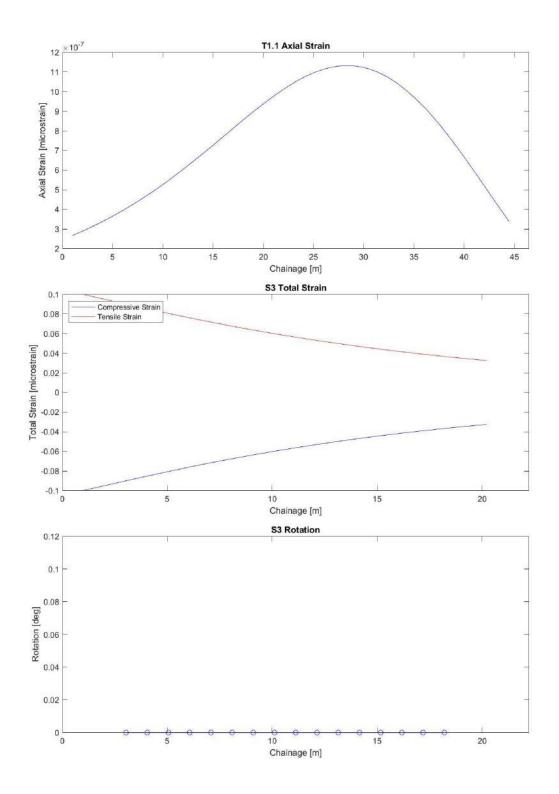


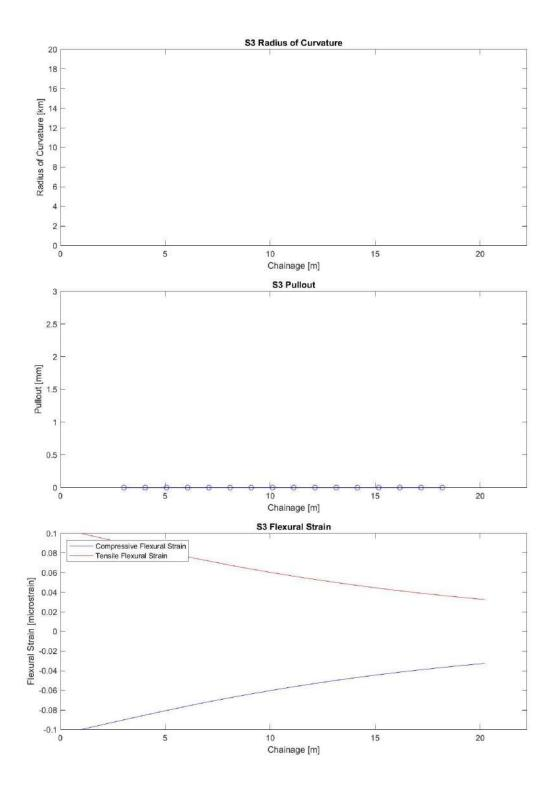


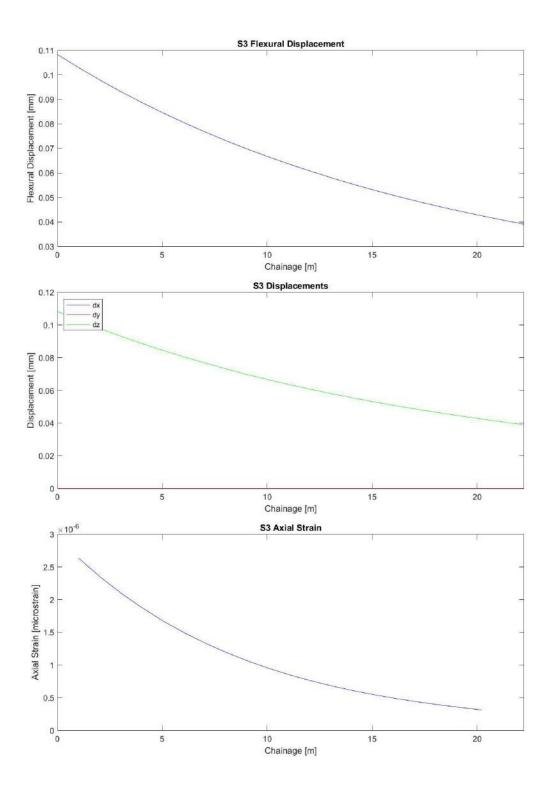


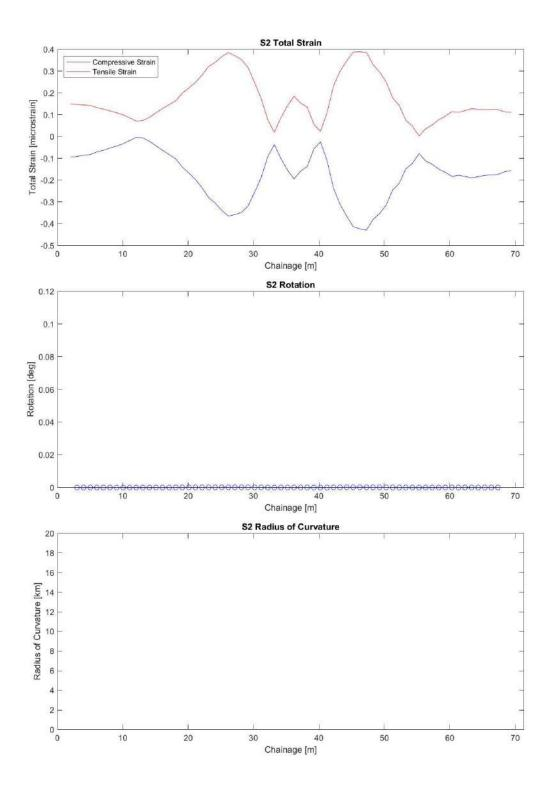


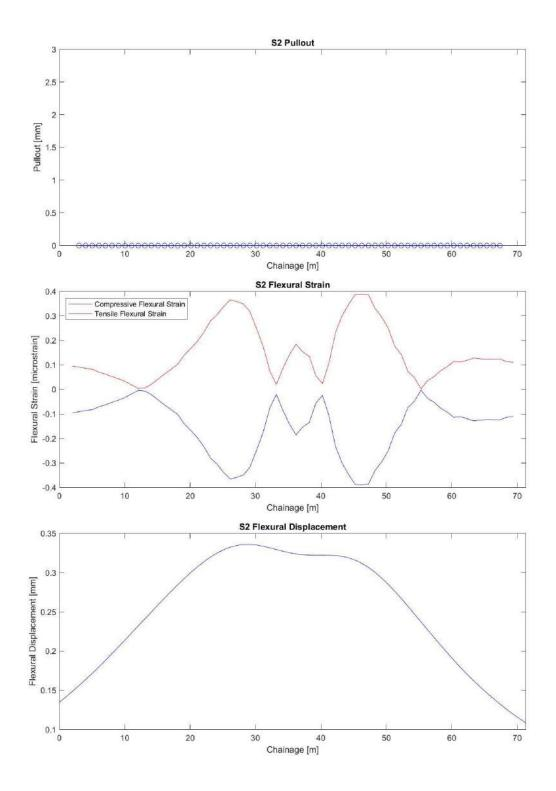


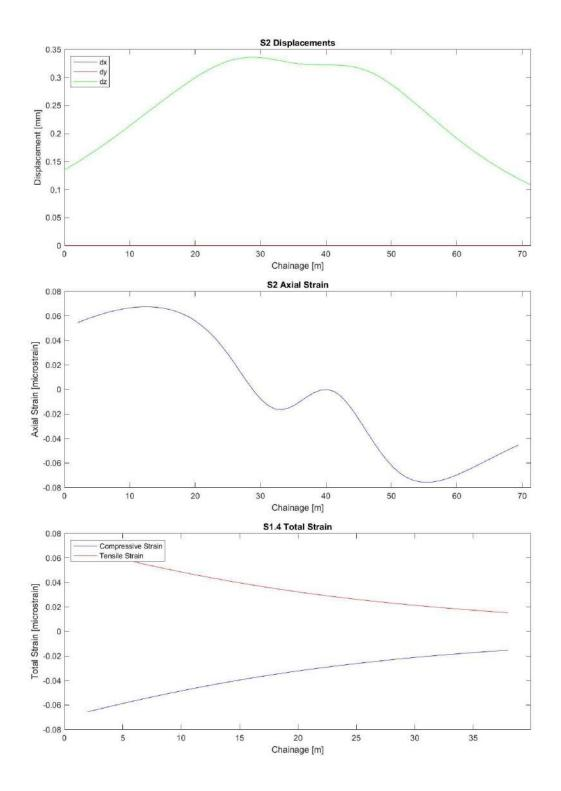


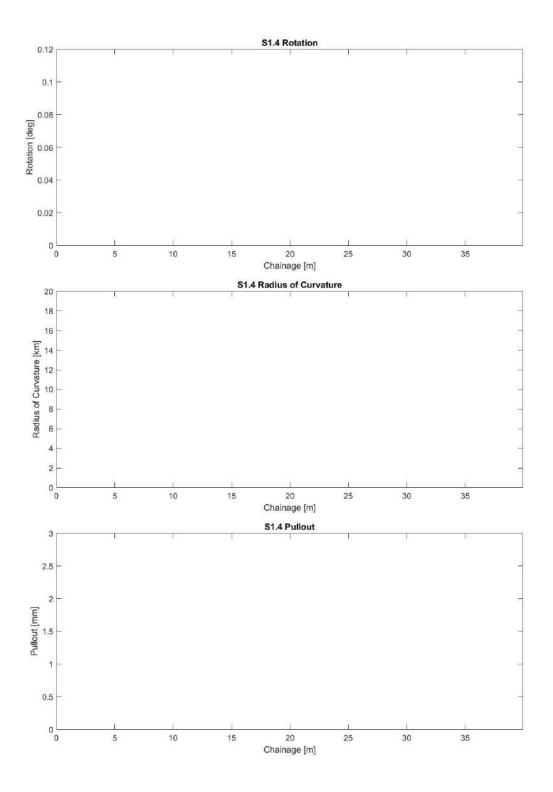


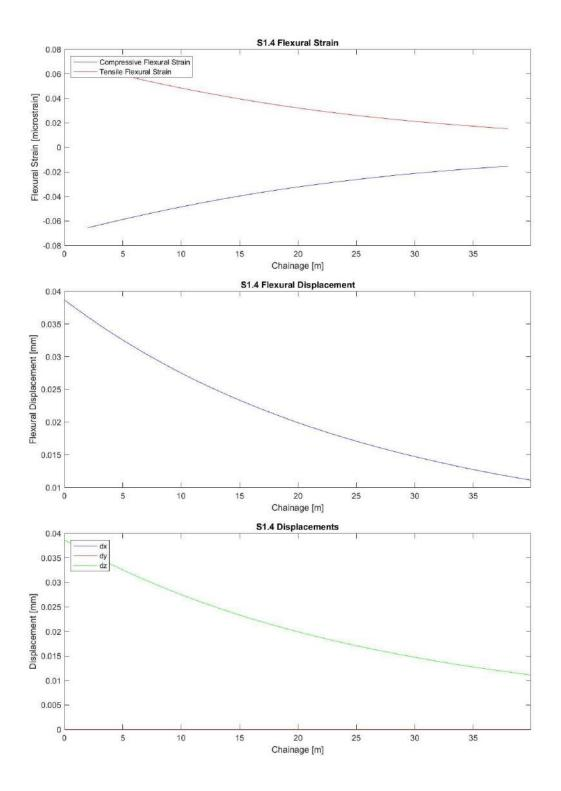


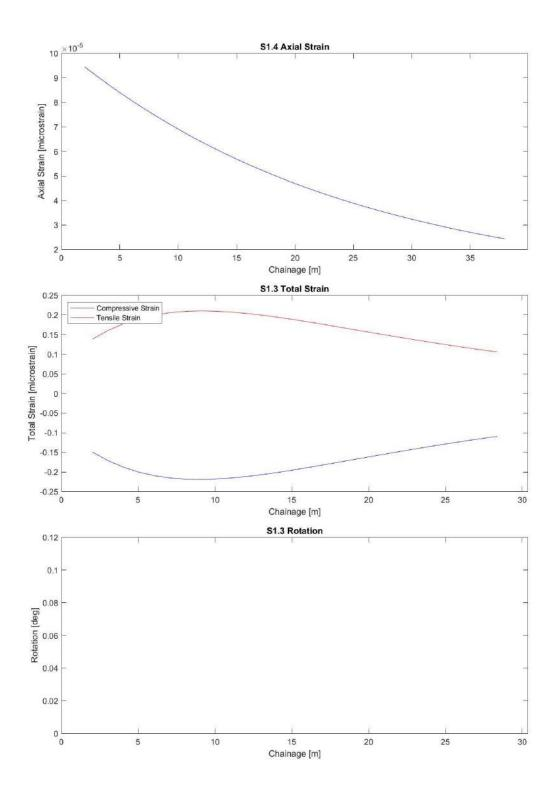


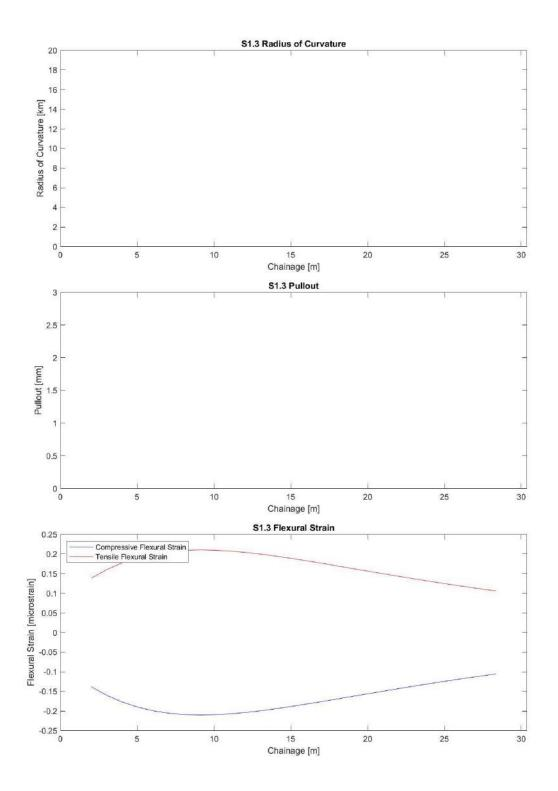


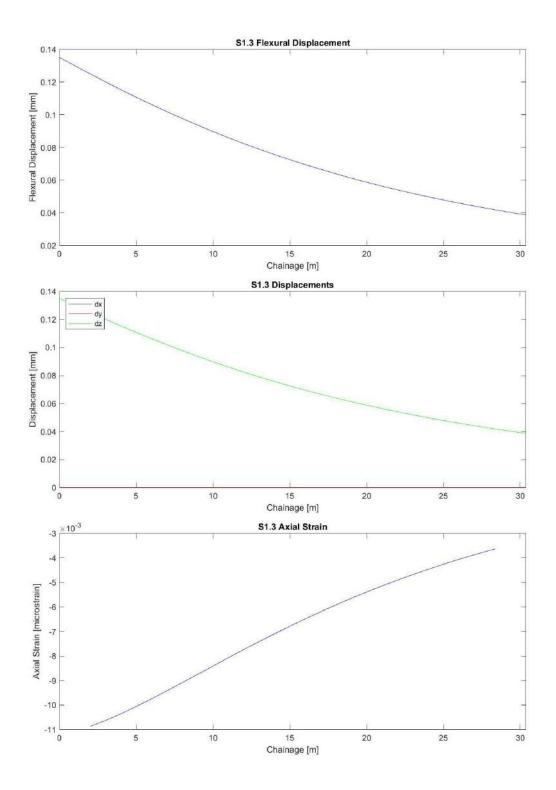


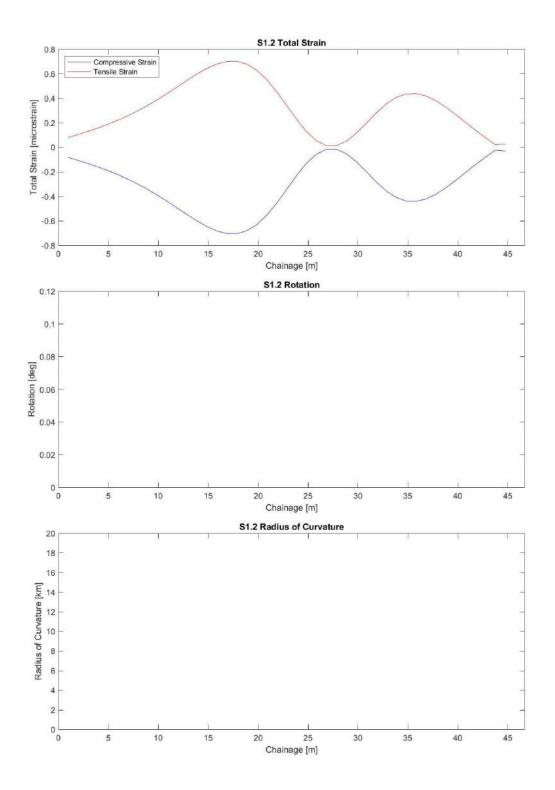


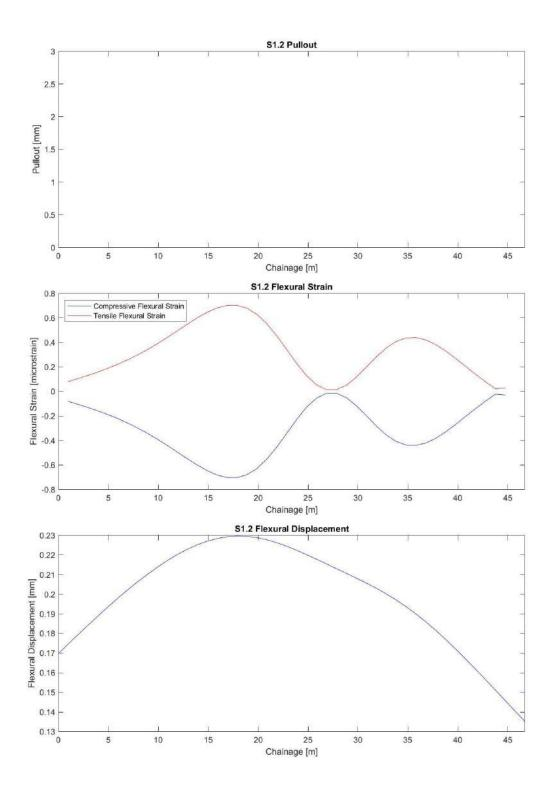


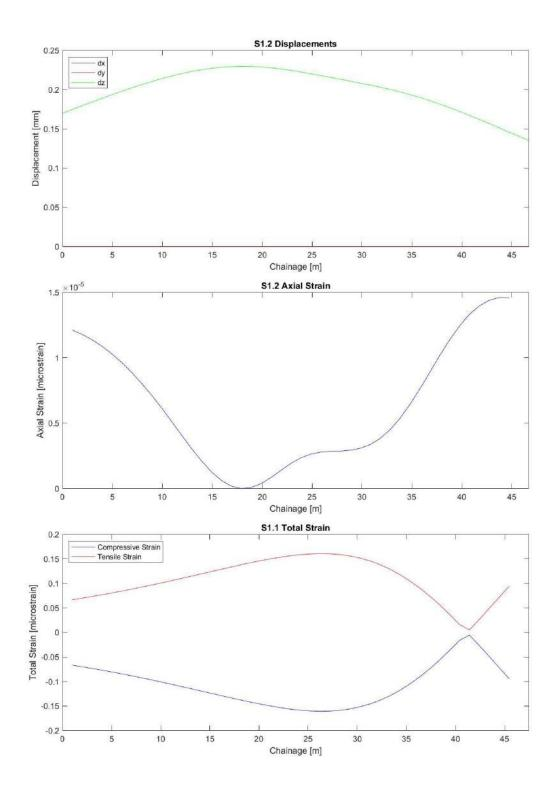


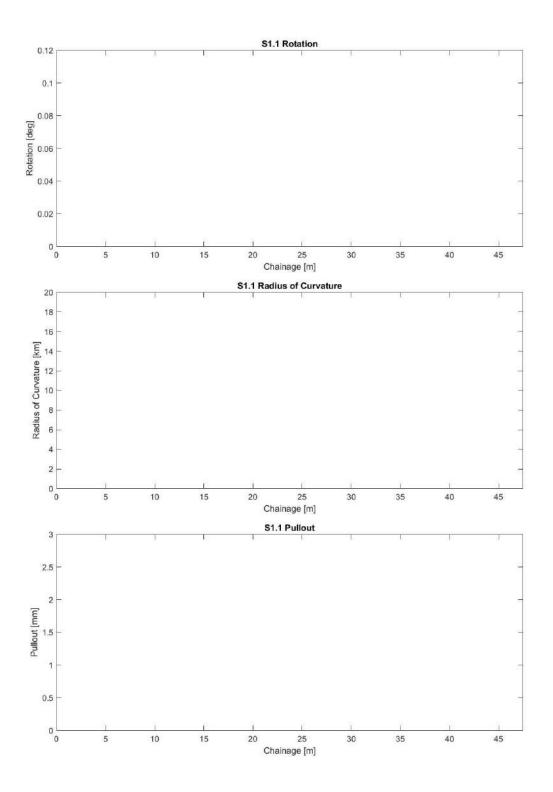


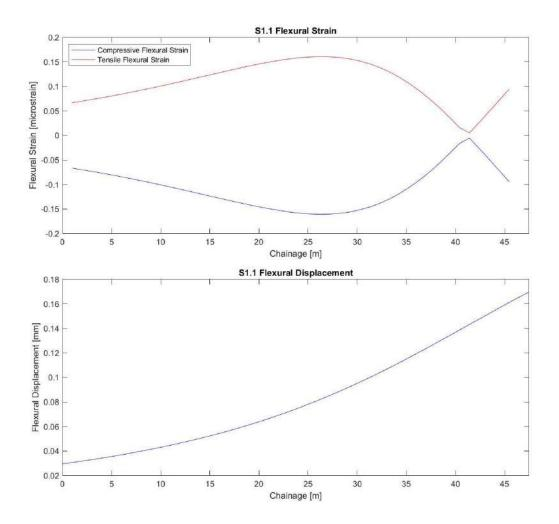


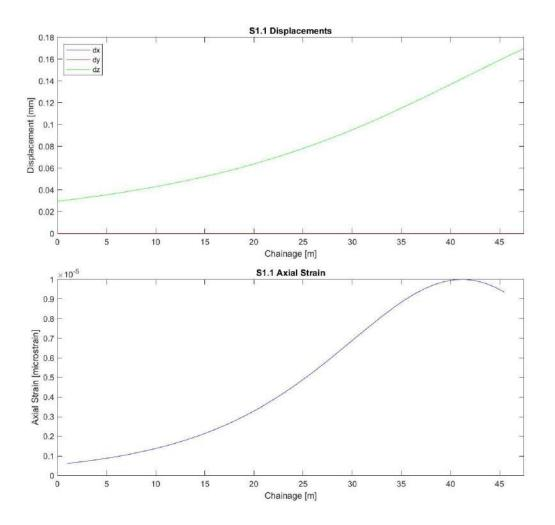


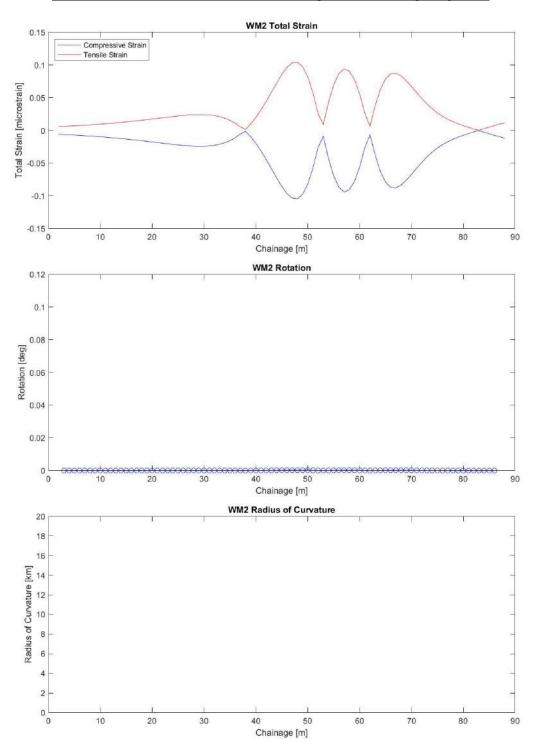

















Method 1 - Demolition and Excavation, Long-Term + Loading Long-Term











































































































Method 2 - CIRIA Installation and Excavation

