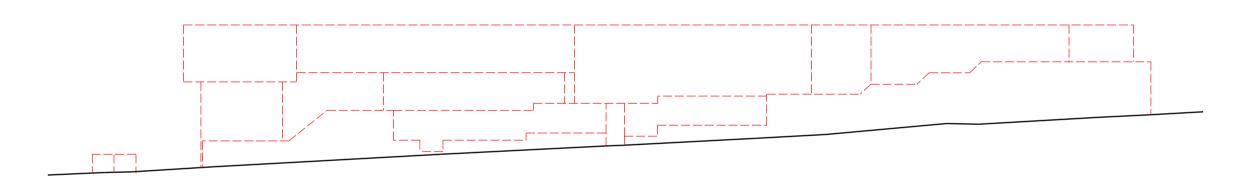
EAST ELEVATION

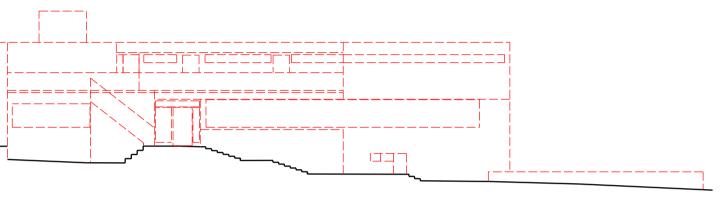

NORTH ELEVATION

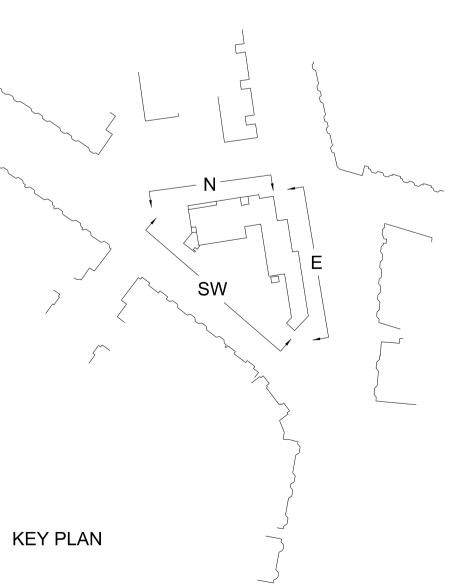


## SOUTH-WEST ELEVATION

P:\0614 Chester Road, Camden\03 DESIGN\01 CAD\03 Planning Sheets\0614-BPA-06061-DEMOLITION BUILDING ELEVATIONS.dg

<u>ll</u>	





All drawings to be read in conjunction with specifications, schedules and all other consultant information.

Do not scale from this drawing. Use written dimensions only. All dimensions to be checked on site. This drawing is based on dimensional survey information provided by others. Bell Phillips Architects cannot accept responsibility for the accuracy of this survey information.

Any errors or omissions to be reported to Bell Phillips Architects immediately, prior to work being carried out.

This drawing remains the copyright of Bell Phillips Architects.

## Notes

Existing site information based on topographical survey prepared by EDI Surveys LTD and issued to Bell Phillips Architects on 18/04/19 Drawing . Ref. 17890/T/01-01

Key:

---- To be demolished / removed

Key Plan

21	AT	Planning Submission	07.07.20
	Issued by	Description	Date
	, <b>,</b> , , , , , , , , , , , , , , , , ,	Description REVISIONS	1

0614 CHESTER ROAD

Title	DEMOLIT	DEMOLITION ELEVATIONS			
Date	Drawn by	Che	cked by	Scale at A1	
07.20	AW	AT		1 : 200	
Unit 305, Me 70 Wapping London E1V		T E W	info@b	34 9330 ellphillips.com ellphillips.com	
Status			<b>`</b>		

## PLANNING

Drawing Number	Revision
0614-BPA-06061	P1