

Appendix 7.1

Daylight, Sunlight and Overshadowing Massing Drawings



IR01 - 10766 - VERTEX 10766_Camden_Lock_MASTER.dwg RECEIVED 12.04.16

IR02 - 10766 - BARRATT Floor Plans.pdf RECEIVED 12.04.16

IR03 - 10766 - FINDMAPS MasterMap OS.dwg RECEIVED 12.04.16

ALL INFORMATION DISPLAYED IS SUBJECT TO A COMPLETE VERIFIABLE SITE SURVEY BEING UNDERTAKEN, GIA TAKES NO RESPONSIBILITY ON THE ACCURACY OR RELIABILITY OF THE DISPLAYED DATA SINCE A VERIFIED SITE SURVEY WAS NOT MADE AVAILABLE PRIOR TO THE GENERATION OF SUCH INFORMATION.

NOTES: PROPOSED SCHEME SHOWN IN TEAL

N.B. DO NOT SCALE OFF THIS DRAWING PROJECT:

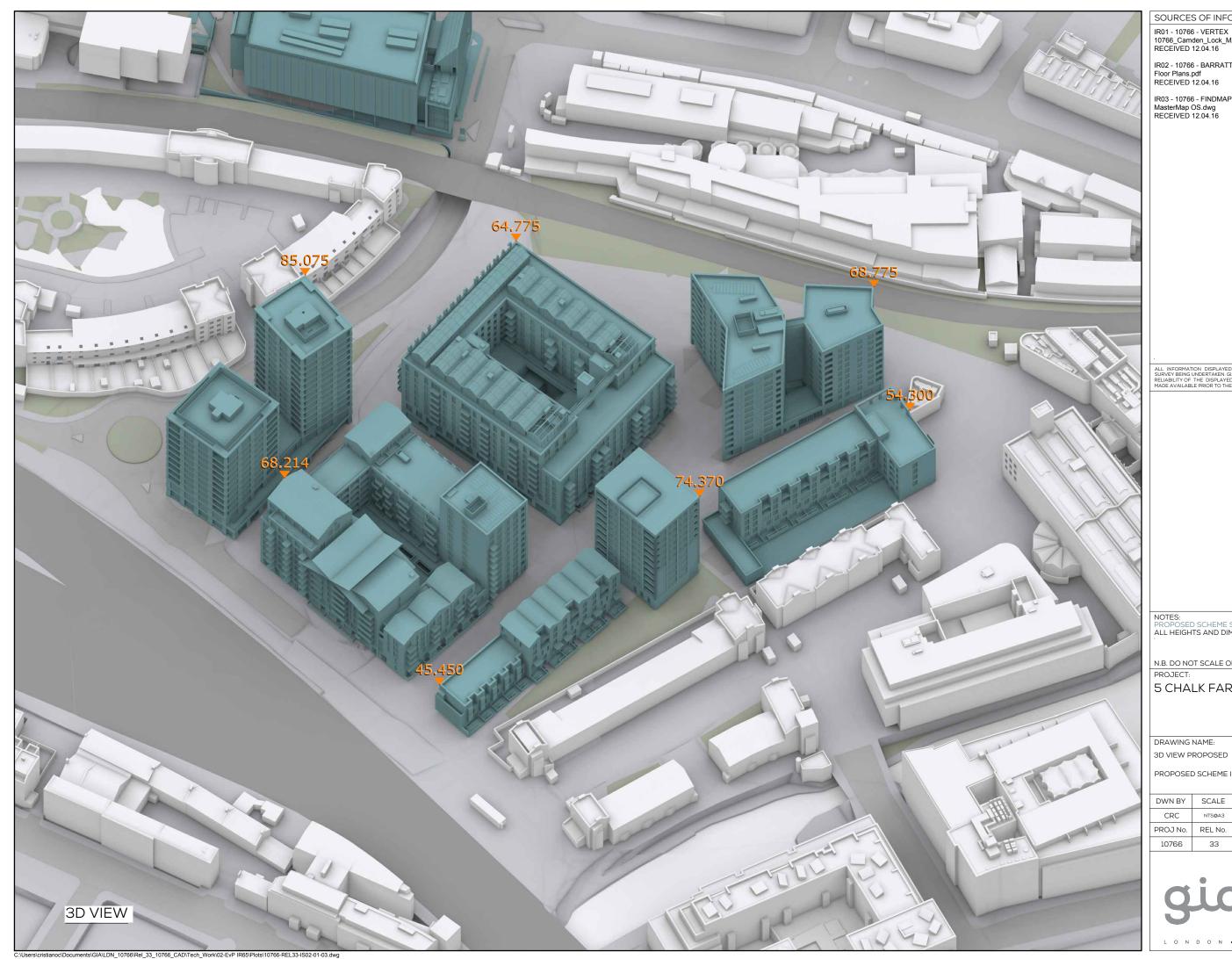
5 CHALK FARM ROAD

DRAWING NAME: PLAN VIEW PROPOSED

PROPOSED SCHEME IR65 RECEIVED 15.06.20

SCALE	СНК ВҮ	DATE	REV No.
Custom@A3		16.06.20	А
REL No.	ADDR No.	IS No.	DWG No.
33	-	02	01
	Custom@A3 REL No.	Custom@A3 REL No. ADDR No.	Custom@A3 16.06.20 REL No. ADDR No.





IR01 - 10766 - VERTEX 10766_Camden_Lock_MASTER.dwg RECEIVED 12.04.16

IR02 - 10766 - BARRATT Floor Plans.pdf RECEIVED 12.04.16

IR03 - 10766 - FINDMAPS MasterMap OS.dwg RECEIVED 12.04.16

ALL INFORMATION DISPLAYED IS SUBJECT TO A COMPLETE VERIFIABLE SITE SURVEY BEING UNDERTAKEN, GIA TAKES NO RESPONSIBILITY ON THE ACCURACY OR RELIABILITY OF THE DISPLAYED DATA SINCE A VERIFIED SITE SURVEY WAS NOT MADE AVAILABLE PRIOR TO THE GENERATION OF SUCH INFORMATION.

NOTES:

NOTES: PROPOSED SCHEME SHOWN IN TEAL ALL HEIGHTS AND DIMENSIONS GIVEN IN m AOD

N.B. DO NOT SCALE OFF THIS DRAWING PROJECT:

PROPOSED SCHEME IR65 RECEIVED 15.06.20

5 CHALK FARM ROAD

DWN BY

CRC

PROJ No.

10766

SCALE СНК ВҮ DATE NTS@A3 16.06.20 REL No. ADDR No. IS No. 02 -



33

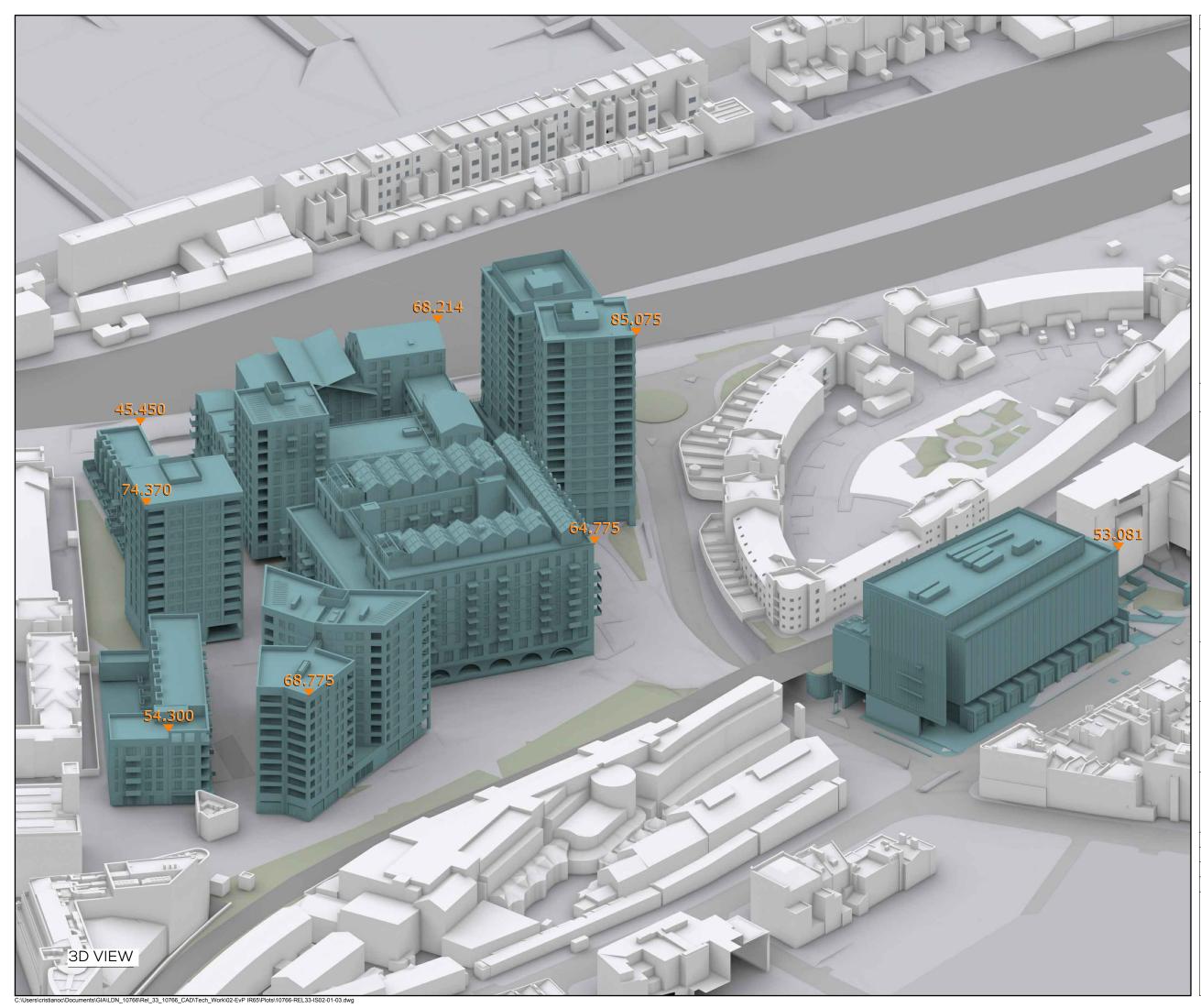
The Whitehouse Belvedere Road London SE1 8GA t 020 7202 1400 f 020 7202 1401 mail@gia.uk.com www.gia.uk.com

REV No.

А

DWG No.

02



IR01 - 10766 - VERTEX 10766_Camden_Lock_MASTER.dwg RECEIVED 12.04.16

IR02 - 10766 - BARRATT Floor Plans.pdf RECEIVED 12.04.16

IR03 - 10766 - FINDMAPS MasterMap OS.dwg RECEIVED 12.04.16

ALL INFORMATION DISPLAYED IS SUBJECT TO A COMPLETE VERIFIABLE SITE SURVEY BEING UNDERTAKEN, GIA TAKES NO RESPONSIBILITY ON THE ACCURACY OR RELIABILITY OF THE DISPLAYED DATA SINCE A VERIFIED SITE SURVEY WAS NOT MADE AVAILABLE PRIOR TO THE GENERATION OF SUCH INFORMATION.

NOTES: PROPOSED SCHEME SHOWN IN TEAL ALL HEIGHTS AND DIMENSIONS GIVEN IN m AOD

N.B. DO NOT SCALE OFF THIS DRAWING PROJECT:

5 CHALK FARM ROAD

DRAWING NAME: D

ROPOSED SCHEME IR65 RECEIVED 15.06.20

ЗD	VIEW	PROPOSED

ЗD	VIEW	PROP	OSED

- E	DDC	٦DC	SFD.	SCI	-16	ID

	-	-		
DWN BY	SCALE	СНК ВҮ	DATE	REV No.
CRC	NTS@A3		16.06.20	А
PROJ No.	REL No.	ADDR No.	IS No.	DWG No.
10766	33	-	02	03





IR01 - 10766 - VERTEX 10766_Camden_Lock_MASTER.dwg RECEIVED 12.04.16

IR02 - 10766 - BARRATT Floor Plans.pdf RECEIVED 12.04.16

IR03 - 10766 - FINDMAPS MasterMap OS.dwg RECEIVED 12.04.16

ALL INFORMATION DISPLAYED IS SUBJECT TO A COMPLETE VERIFIABLE SITE SURVEY BEING UNDERTAKEN, GIA TAKES NO RESPONSIBILITY ON THE ACCURACY OR RELIABILITY OF THE DISPLAYED DATA SINCE A VERIFIED SITE SURVEY WAS NOT MADE AVAILABLE PRIOR TO THE GENERATION OF SUCH INFORMATION.

NOTES:

N.B. DO NOT SCALE OFF THIS DRAWING PROJECT:

5 CHALK FARM ROAD

PLAN VIEW CONSENTED

CONSENTED SCHEME IR34+IR65

SCALE

Custom@A3

REL No.

33

СНК ВҮ

ADDR No.

L O N D O N • M A N C H E S T E R

DATE

16.06.20

IS No.

03

The Whitehouse Belvedere Road London SE1 8GA

t 020 7202 1400 f 020 7202 1401

mail@gia.uk.com www.gia.uk.com

REV No.

А

DWG No. 01

DWN BY CRC

PROJ No.

10766



IR01 - 10766 - VERTEX 10766_Camden_Lock_MASTER.dwg RECEIVED 12.04.16

IR02 - 10766 - BARRATT Floor Plans.pdf RECEIVED 12.04.16

IR03 - 10766 - FINDMAPS MasterMap OS.dwg RECEIVED 12.04.16

ALL INFORMATION DISPLAYED IS SUBJECT TO A COMPLETE VERIFIABLE SITE SURVEY BEING UNDERTAKEN, GIA TAKES NO RESPONSIBILITY ON THE ACCURACY OR RELIABILITY OF THE DISPLAYED DATA SINCE A VERIFIED SITE SURVEY WAS NOT MADE AVAILABLE PRIOR TO THE GENERATION OF SUCH INFORMATION.

NOTES:

ALL HEIGHTS AND DIMENSIONS GIVEN IN m AOD

N.B. DO NOT SCALE OFF THIS DRAWING PROJECT:

5 CHALK FARM ROAD

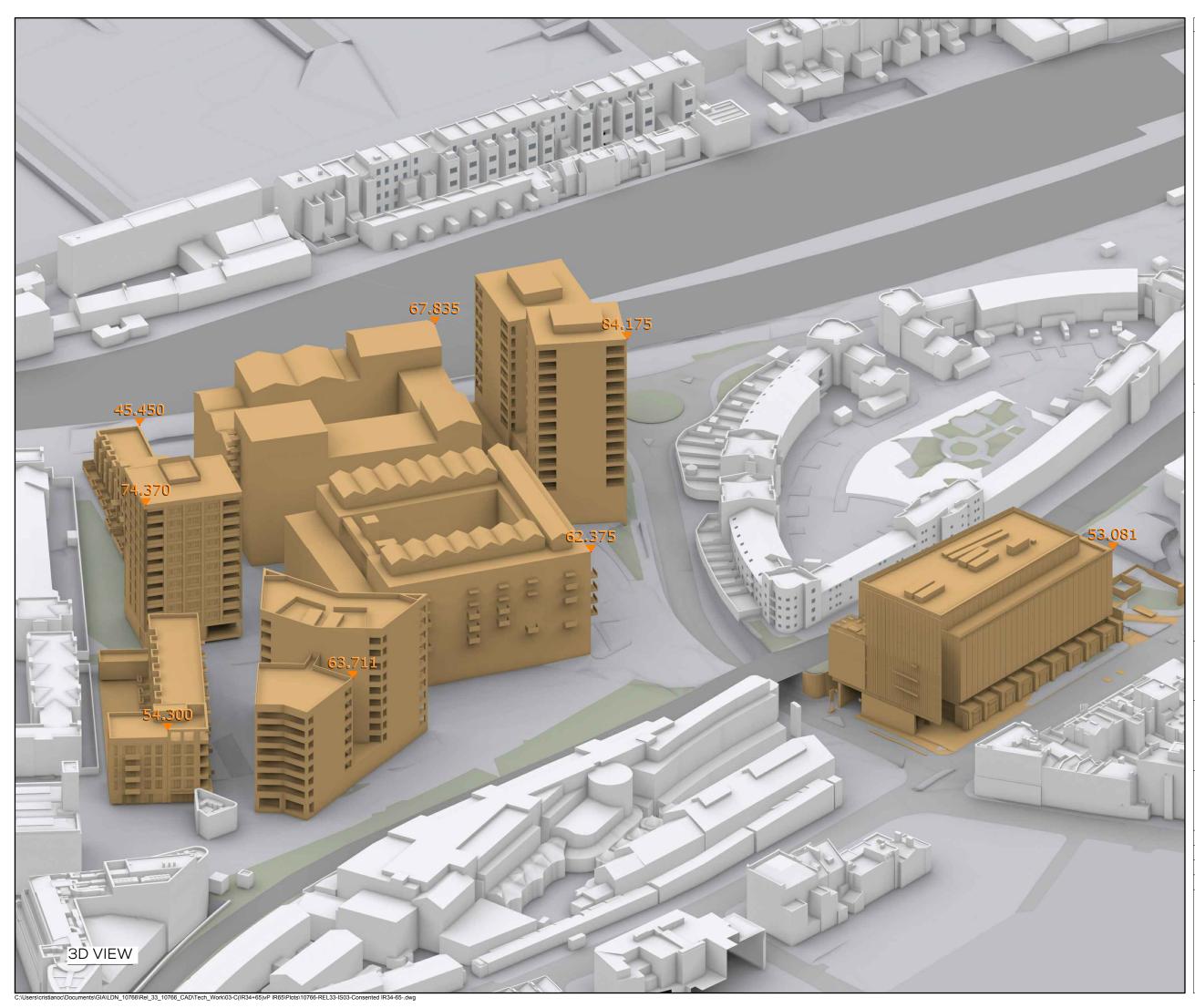
DRAWING NAME:

3D VIEW CONSENTED

CONSENTED SCHEME IR34+IR65

DWN BY	SCALE	СНК ВҮ	DATE	REV No.
CRC	NTS@A3		16.06.20	А
PROJ No.	REL No.	ADDR No.	IS No.	DWG No.
10766	33	-	03	02





IR01 - 10766 - VERTEX 10766_Camden_Lock_MASTER.dwg RECEIVED 12.04.16

IR02 - 10766 - BARRATT Floor Plans.pdf RECEIVED 12.04.16

IR03 - 10766 - FINDMAPS MasterMap OS.dwg RECEIVED 12.04.16

ALL INFORMATION DISPLAYED IS SUBJECT TO A COMPLETE VERIFIABLE SITE SURVEY BEING UNDERTAKEN, GIA TAKES NO RESPONSIBILITY ON THE ACCURACY OR RELIABILITY OF THE DISPLAYED DATA SINCE A VERIFIED SITE SURVEY WAS NOT MADE AVAILABLE PRIOR TO THE GENERATION OF SUCH INFORMATION.

NOTES:

ALL HEIGHTS AND DIMENSIONS GIVEN IN m AOD

N.B. DO NOT SCALE OFF THIS DRAWING PROJECT:

5 CHALK FARM ROAD

DRAWING NAME: 3D VIEW CONSENTED

CONSENTED SCHEME IR34+IR65

DWN BY	SCALE	СНК ВҮ	DATE	REV No.
CRC	NTS@A3		16.06.20	А
PROJ No.	REL No.	ADDR No.	IS No.	DWG No.
10766	33	-	03	03

