

Site Details:

Client Ref: EMS_557620_749524
Report Ref: EMS-557620_749524
Grid Ref: 529396, 183863

Map Name: County Series

Map date: 1938

Scale: 1:10,560

Printed at: 1:10,560



Surveyed 1872
 Revised 1938
 Edition N/A
 Copyright N/A
 Levelled N/A



Produced by
 Groundsure Insights
www.groundsure.com



Supplied by:
www.emapsite.com
sales@emapsite.com

© Crown copyright and database rights 2019 Ordnance Survey 100035207

Production date: 25 July 2019

Map legend available at:
www.groundsure.com/sites/default/files/groundsure_legend.pdf



Site Details:

Client Ref: EMS_557620_749524
Report Ref: EMS-557620_749524
Grid Ref: 529396, 183863

Map Name: Provisional

Map date: 1948-1952

Scale: 1:10,560

Printed at: 1:10,560



Surveyed N/A
 Revised 1949
 Edition 1951
 Copyright N/A
 Levelled N/A

Surveyed N/A
 Revised 1951
 Edition N/A
 Copyright 1952
 Levelled N/A

Surveyed N/A
 Revised 1949
 Edition N/A
 Copyright 1951
 Levelled N/A

Surveyed N/A
 Revised 1948
 Edition N/A
 Copyright N/A
 Levelled N/A



Produced by
 Groundsure Insights
www.groundsure.com

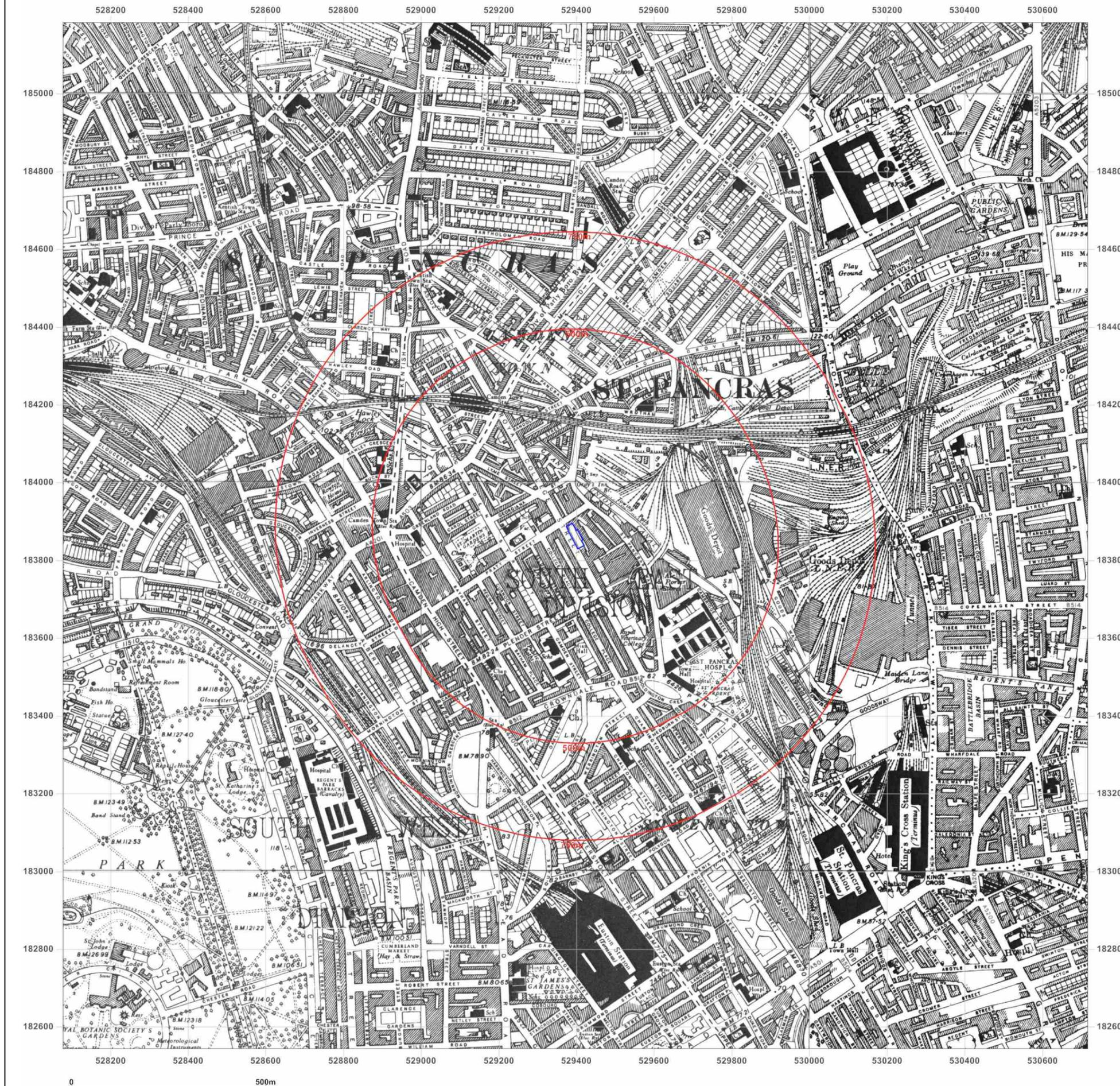


Supplied by:
www.emapsite.com
sales@emapsite.com

© Crown copyright and database rights 2019 Ordnance Survey 100035207

Production date: 25 July 2019

Map legend available at:
www.groundsure.com/sites/default/files/groundsure_legend.pdf



Site Details:

Client Ref: EMS_557620_749524
Report Ref: EMS-557620_749524
Grid Ref: 529396, 183863

Map Name: Provisional

Map date: 1957-1962

Scale: 1:10,560

Printed at: 1:10,560

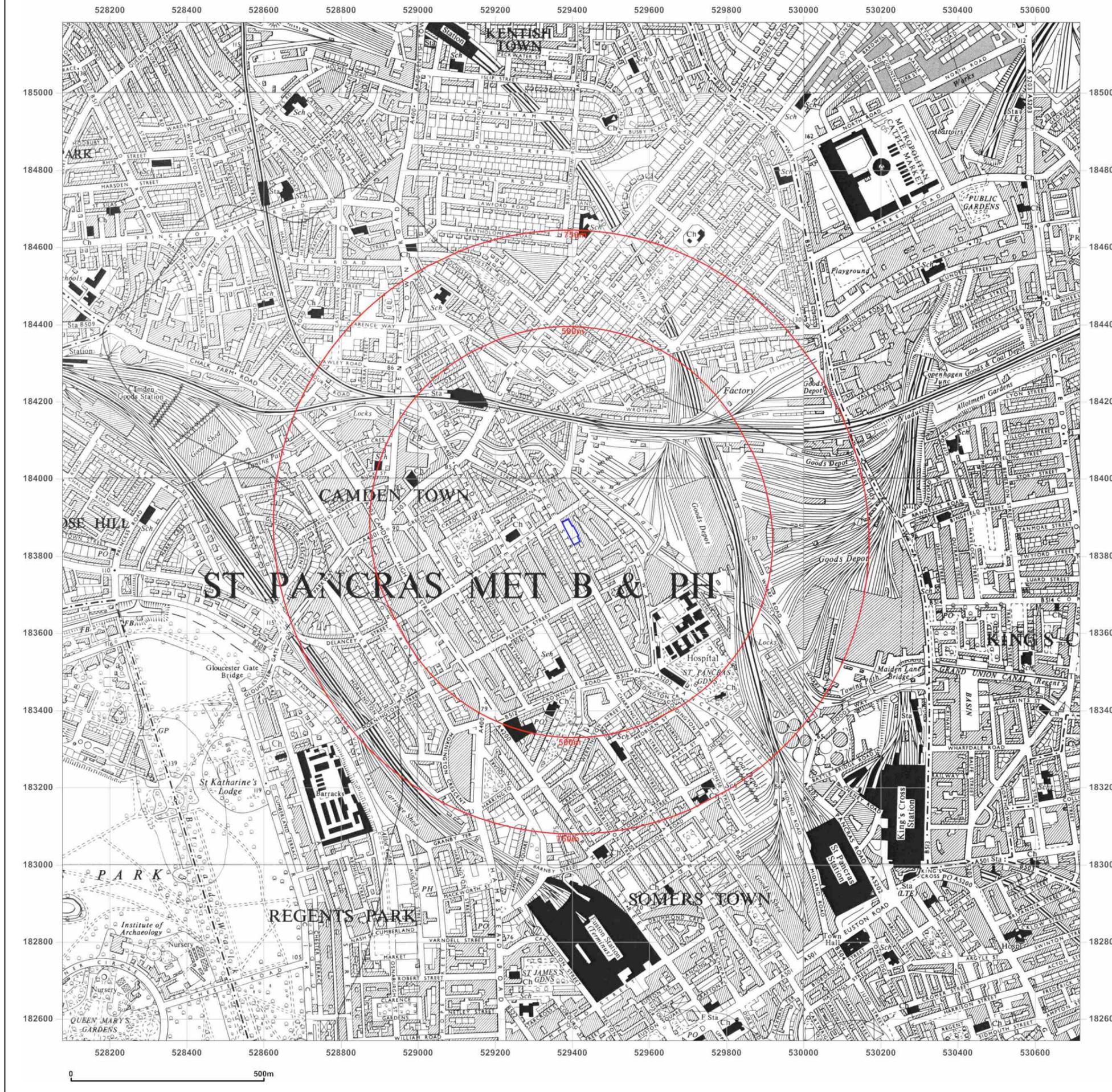



Surveyed 1958
 Revised 1958
 Edition N/A
 Copyright N/A
 Levelled N/A

Surveyed 1962
 Revised 1962
 Edition N/A
 Copyright N/A
 Levelled N/A

Surveyed 1957
 Revised 1957
 Edition N/A
 Copyright N/A
 Levelled N/A

Surveyed 1955
 Revised 1956
 Edition N/A
 Copyright 1957
 Levelled N/A



Produced by
 Groundsure Insights
www.groundsure.com



Supplied by:
www.emapsite.com
sales@emapsite.com

© Crown copyright and database rights 2019 Ordnance Survey 100035207

Production date: 25 July 2019

Map legend available at:
www.groundsure.com/sites/default/files/groundsure_legend.pdf

Site Details:

Client Ref: EMS_557620_749524
Report Ref: EMS-557620_749524
Grid Ref: 529396, 183863

Map Name: Provisional

Map date: 1965-1968


Scale: 1:10,560

Printed at: 1:10,560



Surveyed 1965
 Revised 1965
 Edition N/A
 Copyright N/A
 Levelled N/A

Surveyed 1965
 Revised 1967
 Edition N/A
 Copyright N/A
 Levelled N/A



Surveyed 1968
 Revised 1968
 Edition N/A
 Copyright N/A
 Levelled N/A

Surveyed 1963
 Revised 1965
 Edition N/A
 Copyright 1966
 Levelled N/A



Produced by
 Groundsure Insights
www.groundsure.com

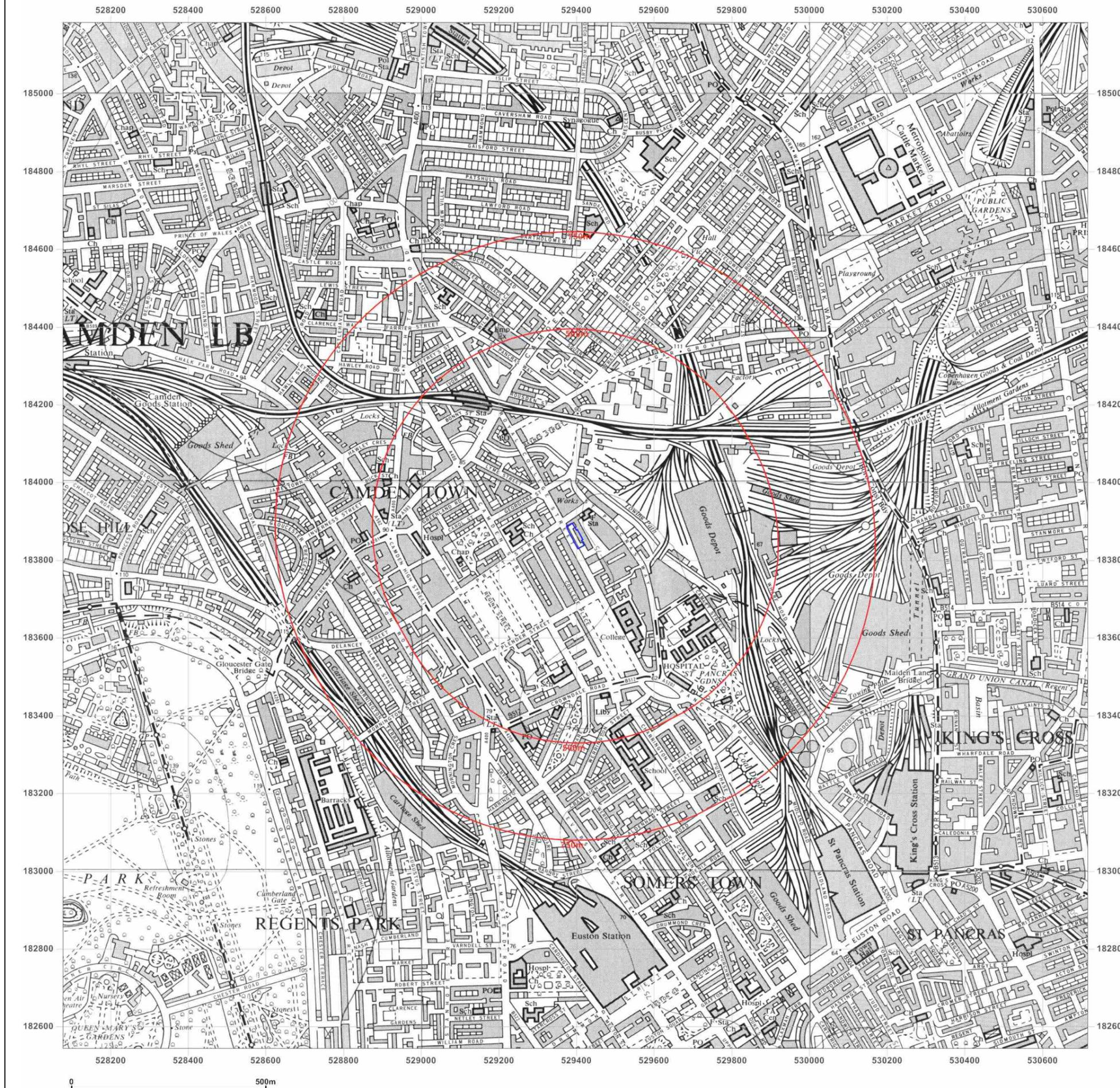


Supplied by:
www.emapsite.com
sales@emapsite.com

© Crown copyright and database rights 2019 Ordnance Survey 100035207

Production date: 25 July 2019

Map legend available at:
www.groundsure.com/sites/default/files/groundsure_legend.pdf



Site Details:

Client Ref: EMS_557620_749524
Report Ref: EMS-557620_749524
Grid Ref: 529396, 183863

Map Name: National Grid

Map date: 1971-1975


Scale: 1:10,000

Printed at: 1:10,000



Surveyed 1974
 Revised 1974
 Edition N/A
 Copyright N/A
 Levelled N/A

Surveyed 1974
 Revised 1975
 Edition N/A
 Copyright N/A
 Levelled N/A



Surveyed 1972
 Revised 1973
 Edition N/A
 Copyright N/A
 Levelled N/A

Surveyed 1971
 Revised 1971
 Edition N/A
 Copyright N/A
 Levelled N/A



Produced by
 Groundsure Insights
www.groundsure.com

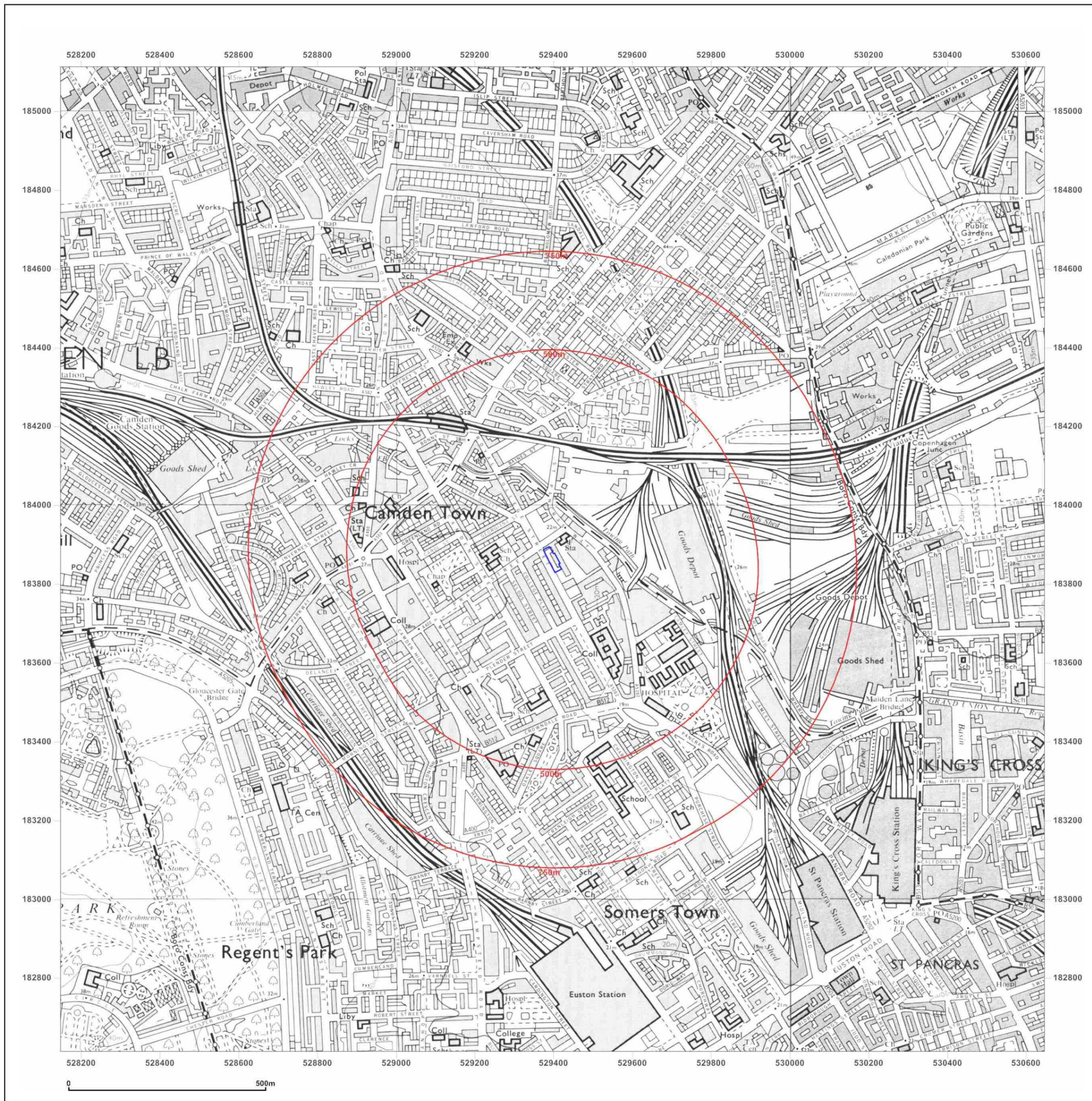


Supplied by:
www.emapsite.com
sales@emapsite.com

© Crown copyright and database rights 2019 Ordnance Survey 100035207

Production date: 25 July 2019

Map legend available at:
www.groundsure.com/sites/default/files/groundsure_legend.pdf



Site Details:


Client Ref: EMS_557620_749524
Report Ref: EMS-557620_749524
Grid Ref: 529396, 183863

Map Name: National Grid

Map date: 1976

Scale: 1:10,000

Printed at: 1:10,000



Surveyed 1974
 Revised 1976
 Edition N/A
 Copyright N/A
 Levelled N/A



Produced by
 Groundsure Insights
www.groundsure.com

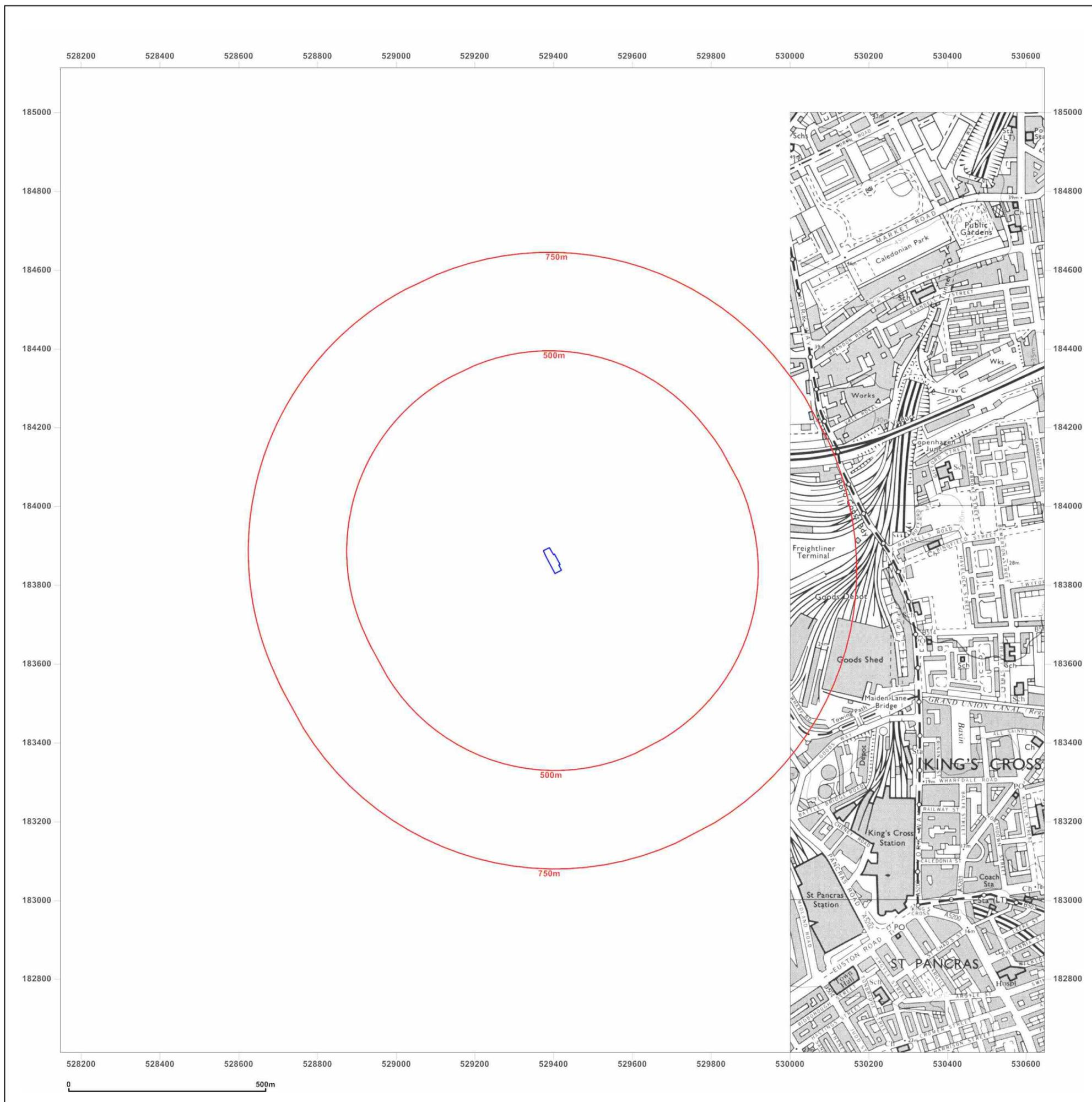


Supplied by:
www.emapsite.com
sales@emapsite.com

© Crown copyright and database rights 2019 Ordnance Survey 100035207

Production date: 25 July 2019

Map legend available at:
www.groundsure.com/sites/default/files/groundsure_legend.pdf



Site Details:

Client Ref: EMS_557620_749524
Report Ref: EMS-557620_749524
Grid Ref: 529396, 183863

Map Name: National Grid


Map date: 1989-1994

Scale: 1:10,000

Printed at: 1:10,000



Surveyed 1981
 Revised 1989
 Edition N/A
 Copyright N/A
 Levelled N/A



Surveyed 1987
 Revised 1989
 Edition N/A
 Copyright N/A
 Levelled N/A

Surveyed 1984
 Revised 1994
 Edition N/A
 Copyright N/A
 Levelled N/A



Produced by
 Groundsure Insights
www.groundsure.com

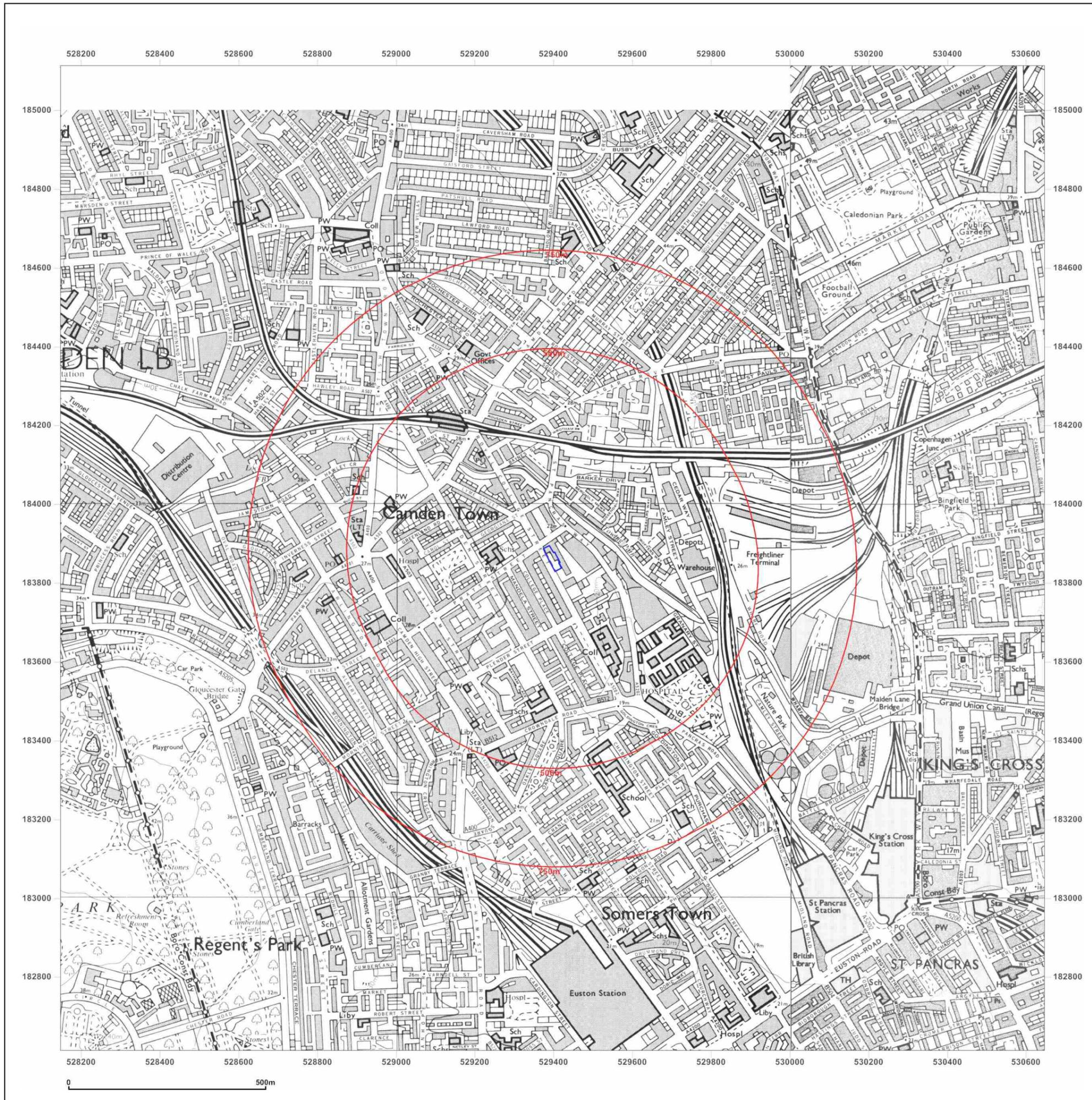


Supplied by:
www.emapsite.com
sales@emapsite.com

© Crown copyright and database rights 2019 Ordnance Survey 100035207

Production date: 25 July 2019

Map legend available at:
www.groundsure.com/sites/default/files/groundsure_legend.pdf



Site Details:


Client Ref: EMS_557620_749524
Report Ref: EMS-557620_749524
Grid Ref: 529396, 183863

Map Name: 1:10,000 Raster

Map date: 2002

Scale: 1:10,000

Printed at: 1:10,000



Produced by
Groundsure Insights
www.groundsure.com



Supplied by:
www.emapsite.com
sales@emapsite.com

© Crown copyright and database rights 2019 Ordnance Survey 100035207

Production date: 25 July 2019

Map legend available at:
www.groundsure.com/sites/default/files/groundsure_legend.pdf



Site Details:


Client Ref: EMS_557620_749524
Report Ref: EMS-557620_749524
Grid Ref: 529396, 183863

Map Name: National Grid

Map date: 2010

Scale: 1:10,000

Printed at: 1:10,000



Produced by
Groundsure Insights
www.groundsure.com



Supplied by:
www.emapsite.com
sales@emapsite.com

© Crown copyright and database rights 2019 Ordnance Survey 100035207

Production date: 25 July 2019

Map legend available at:
www.groundsure.com/sites/default/files/groundsure_legend.pdf

