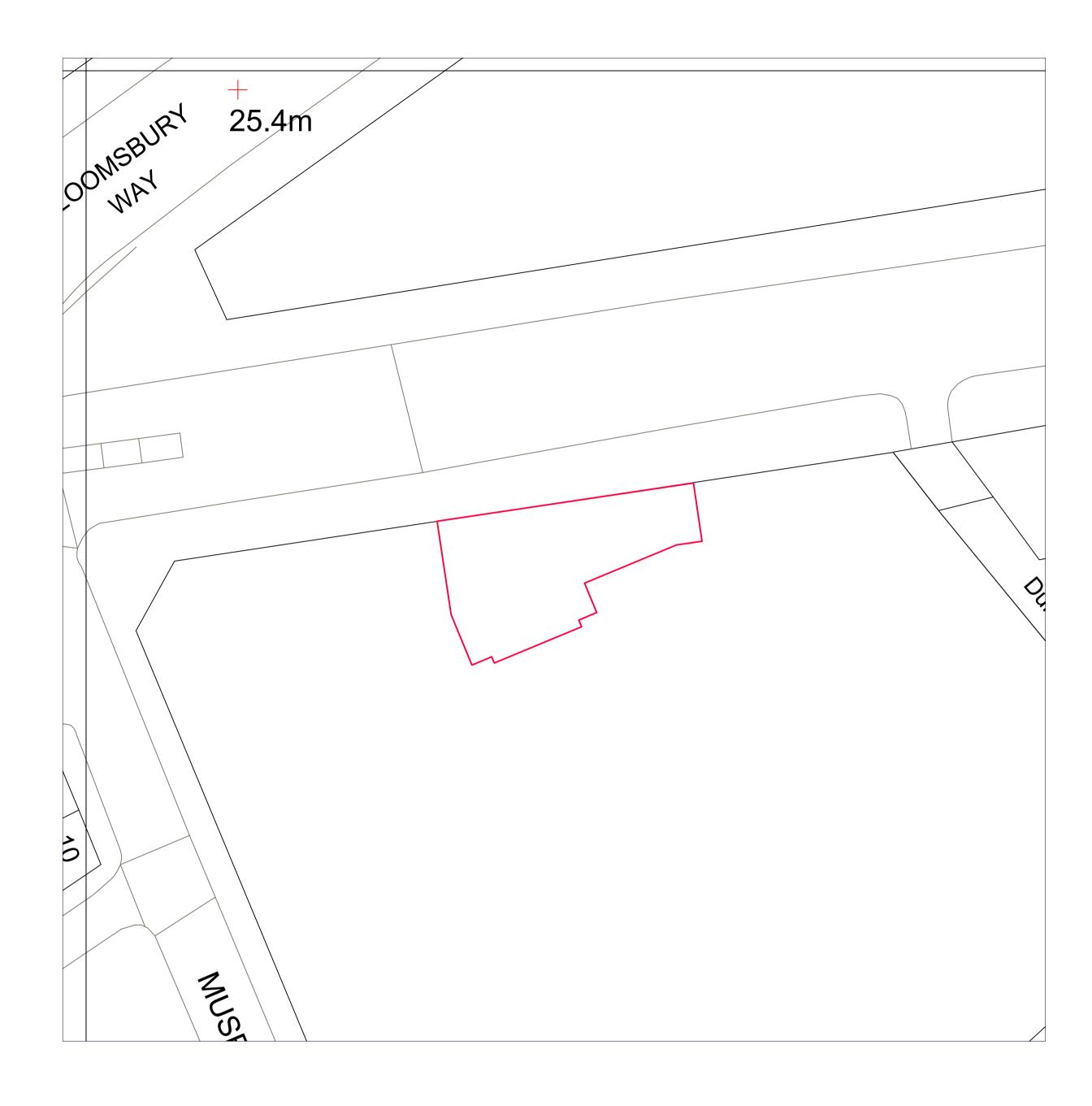
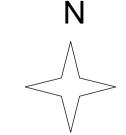
© THIS DRAWING IS COPYRIGHT



BLOCK PLAN SCALE - 1:500 @ A3



© Crown copyright and database rights 2019

Reproduction in whole or in part is prohibited

without the permission of Ordnance Survey.



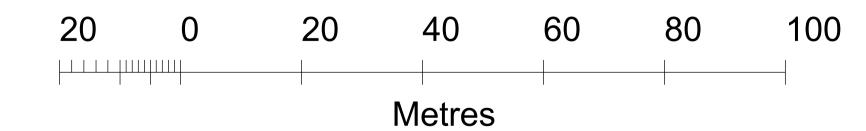
2-4 Hoxton Square London N1 6NU 020 7613 2244

ALL REFERENCES SHOULD BE READ IN CONJUNCTION WITH THE MOST CURRENT NATIONWIDE DESIGN GUIDES.

Nationwide

Holborn To 24.4m Station OXFOR REET **Ź3.8m** Multistorey Car Park International Hous

LOCATION PLAN SCALE - 1:1250 @ A3



Church

BRANCH NAME & PREFIX:
Name: Holborn Post Building
New Oxford St, Holborn, London, UK DRAWING TYPE: [FIA 2 PLANNING] PLANNING / Location & Block Plan Prefix: 230 SCALE @ A1: PROPERTY LOCATION CODE: DRAWING REF NO: SCALE @ A3: DATE DRAWN: 1:100 17.07.2019 DRAWN BY: 4AD LONDON CHECKED BY & DATE: JOB REF: TBC PA.00.LBP 4AD LONDON 19 191

© This drawing remains the Copyright of Four Architecture and Design and may not be reproduced in whole or in any part without prior written permission.

NOTE:
All proprietory goods and materials are to be fitted in accordance with manufacturer's instructions. Codes of Practise and British Standards. All dimensions to be verified by the Contractor on site. Do not scale drawings, work to figured dimensions only.

HOLBORN POST BUILDING Branch Transformation Programme