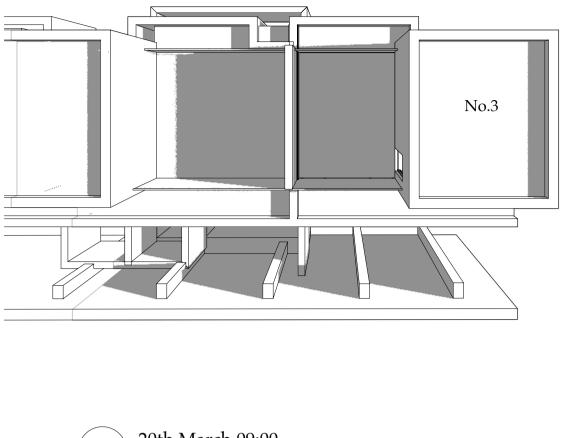
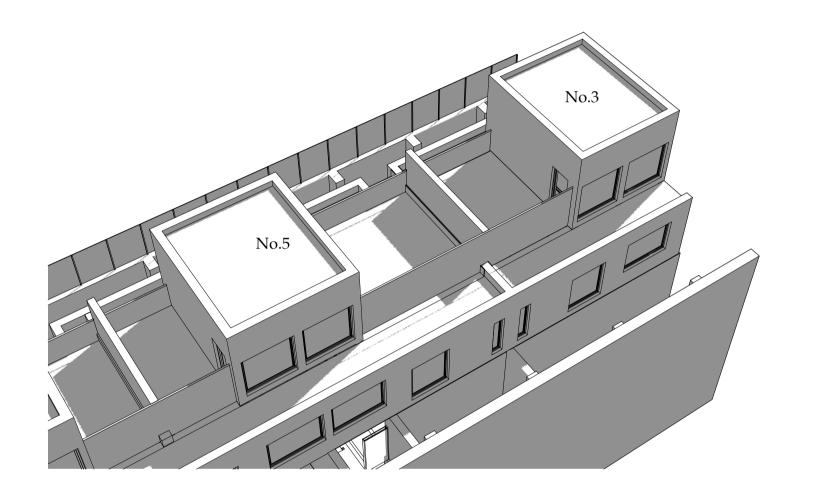
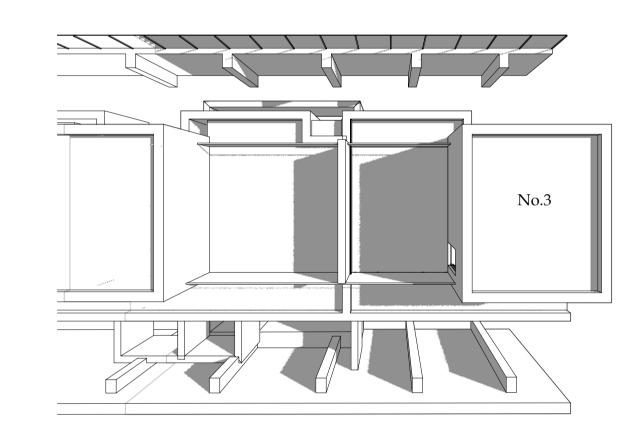


2 20th March 09:00 Top View

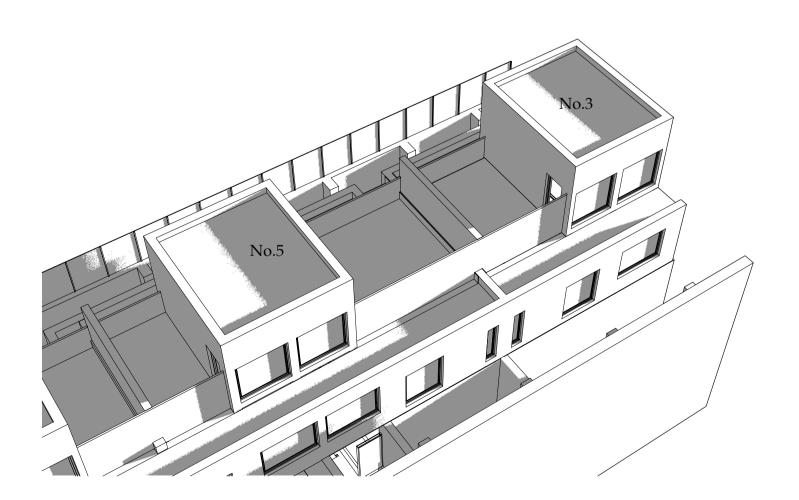




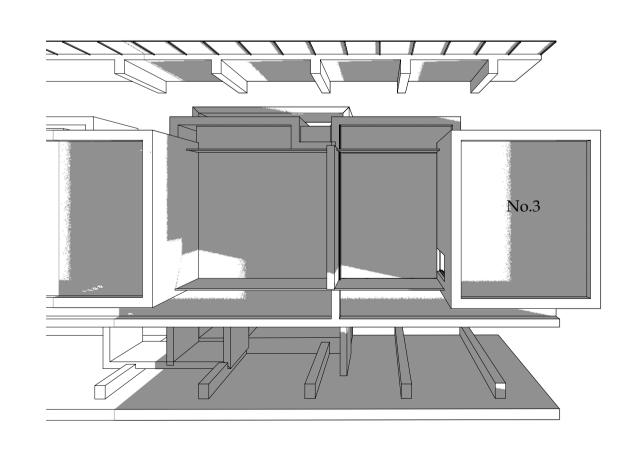
7 20th June 09:00 Southern View



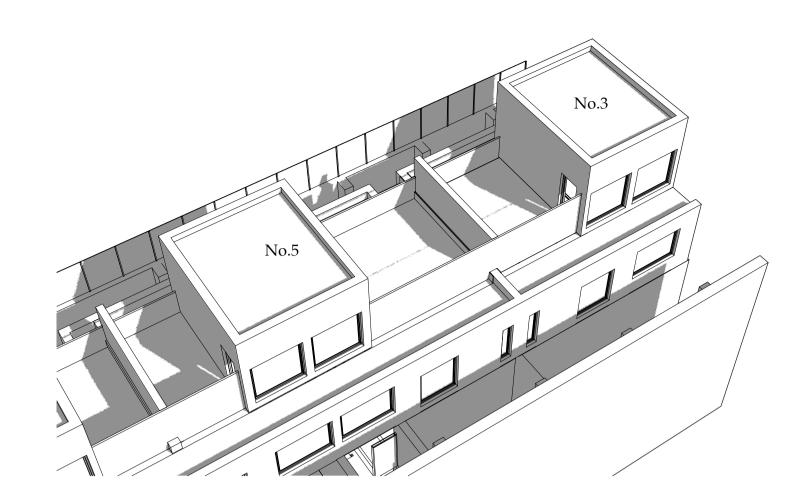
8 20th June 09:00 Top View



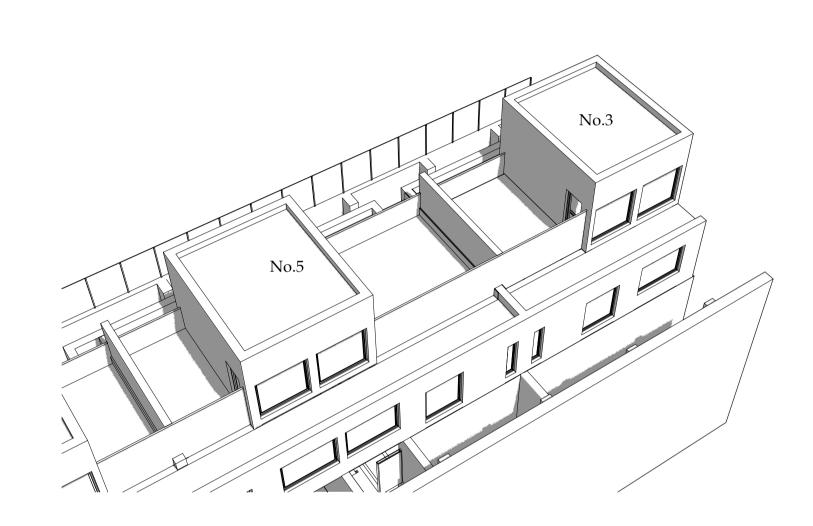
20th December 09:00 Southern View



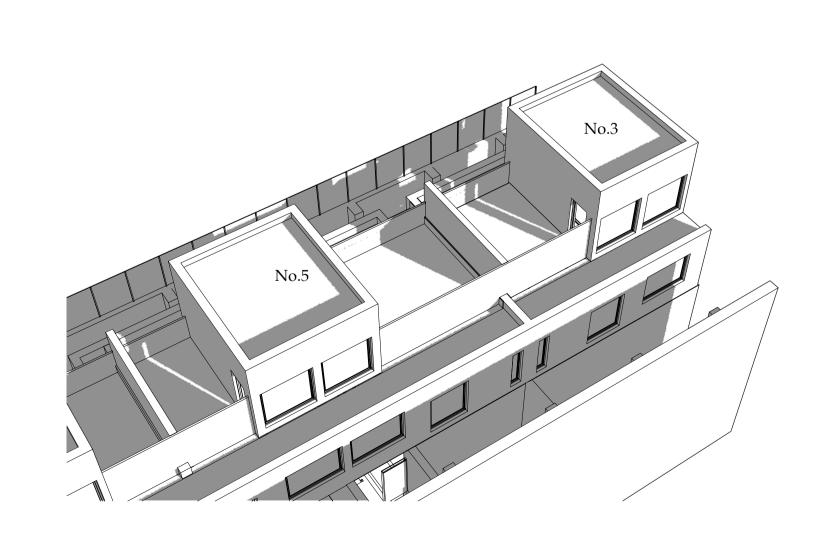
20th December 09:00 Top View



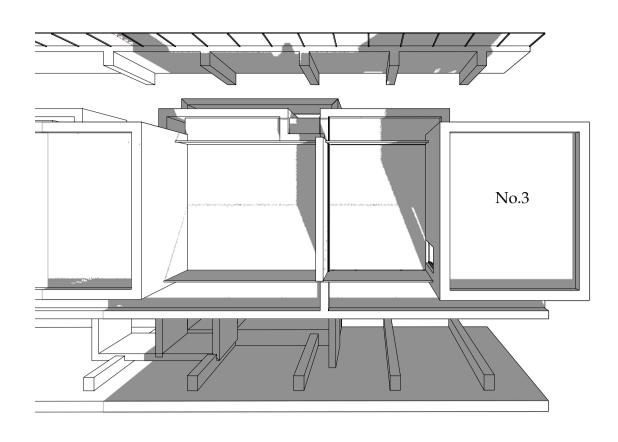
3 20th March 13:00 Southern View



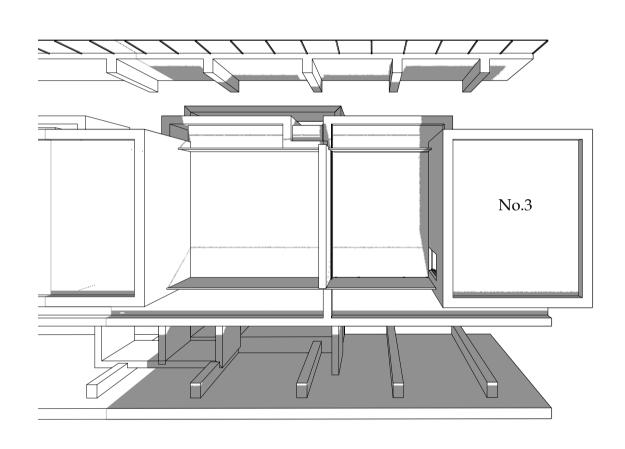
9 20th June 13:00 Southern View



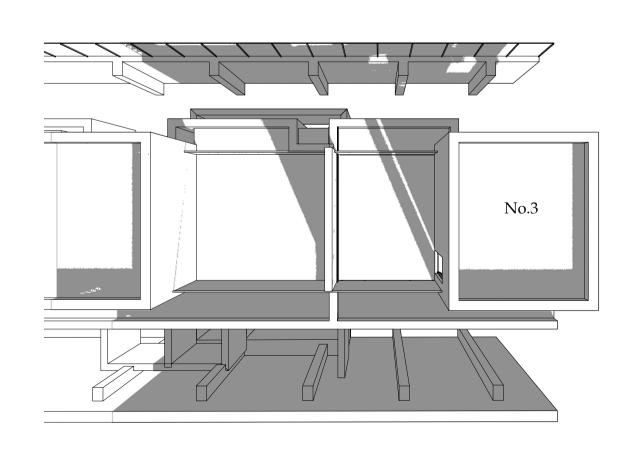
20th December 13:00 Southern View



20th March 17:00 Southern View



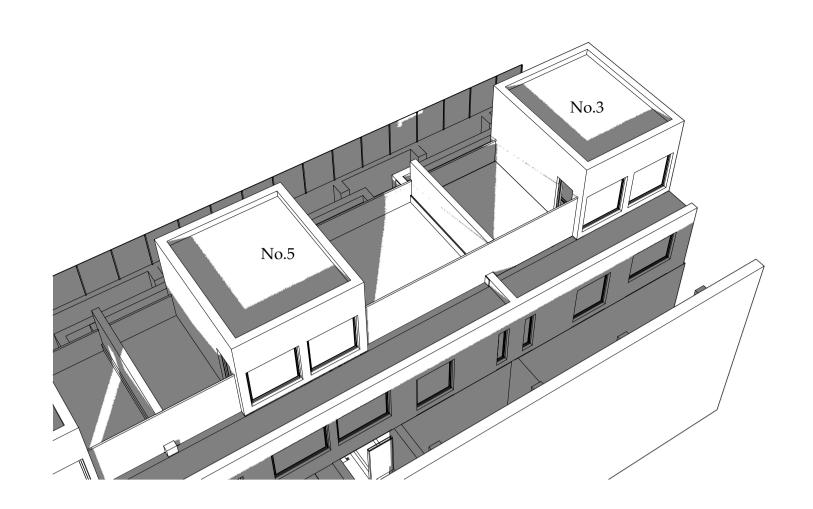
20th June 13:00 Top View



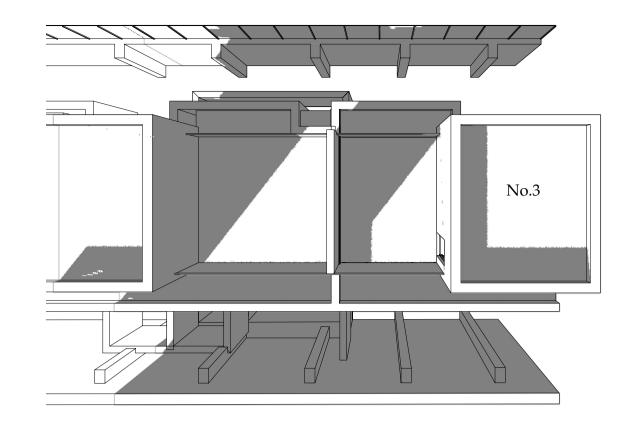
17	20th December 13:00
	Top View

Jep view				
	Purpose Planning			
	Project Name Whittlebury N	Mews West		
GWYLORDYFAIN. CRASWALL. HR2 0PP www.faegen.co.uk	Existing Sun Pa	ath Diagrams 1		Dra \
one - Drawings are for design intent only. Responsibility is not accepted for instruction information. All information is provided is on the basis that all mensions are checked on site by the contractor or their representatives to infirm or query any information or dimension given on this drawing or any	NITCOAI	FGN/22	October 2019	Rev

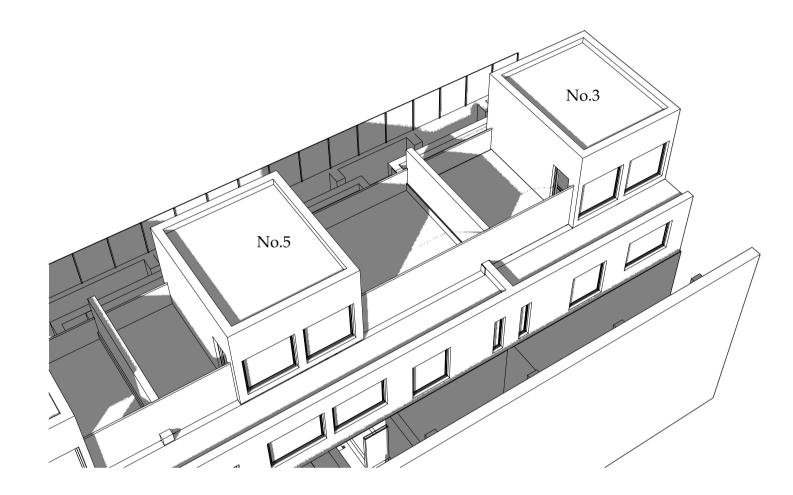
Drawing No.
WM/MAS/001



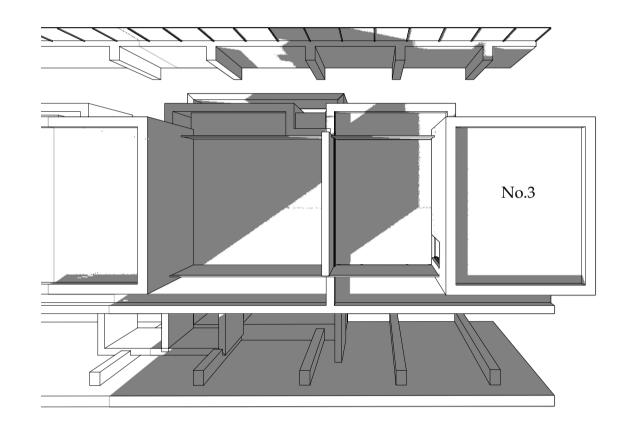




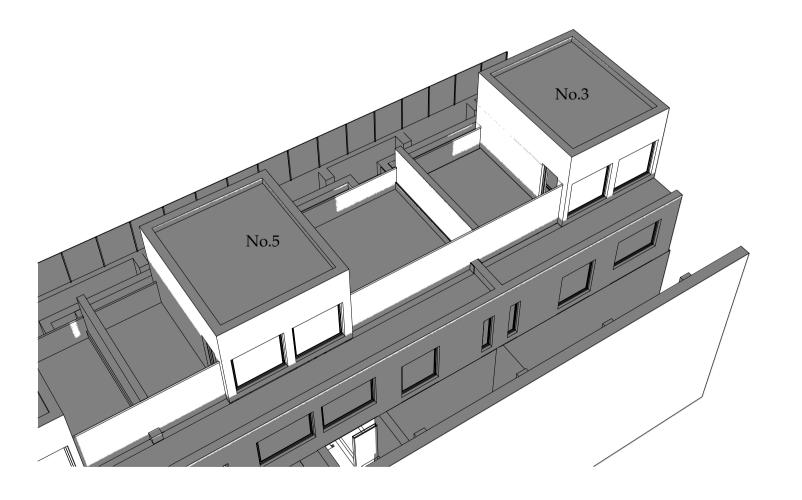
6 20th March 17:00 Top View



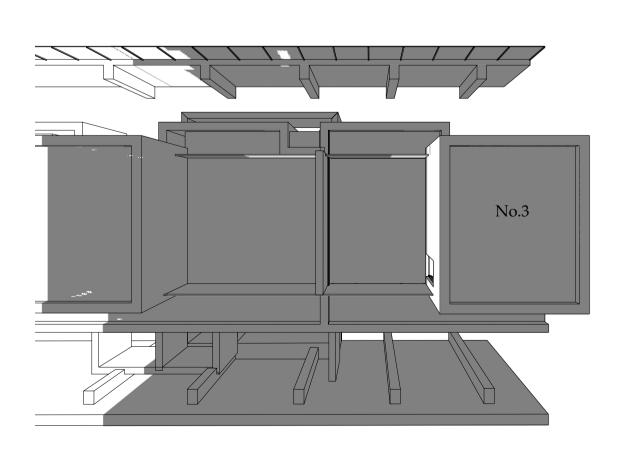
20th June 17:00 Southern View



20th June 17:00 Top View





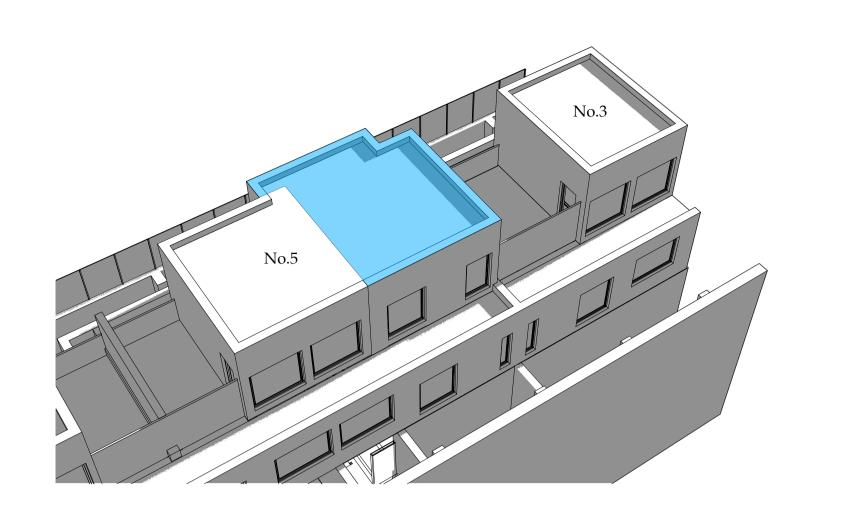


20th December 17:00 Top View

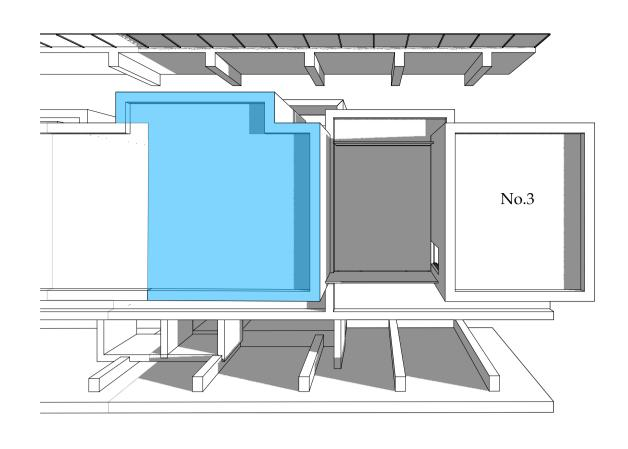
Purpose
Planning
Project Name
Whittlebury Mews West

Drawing Title
Existing Sun Path Diagrams 2

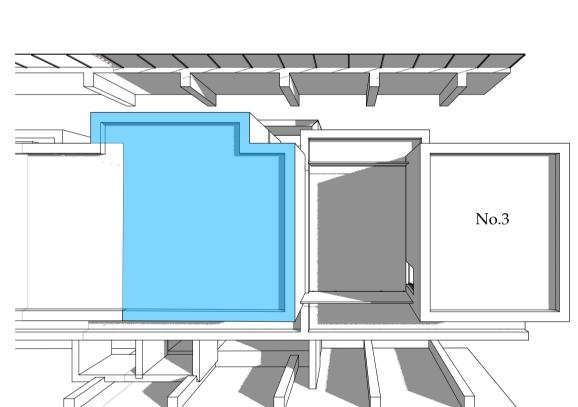
Note - Drawing are for design intent only. Responsibility is not accepted for construction information. All information is provided is on the basis that all dimensions are checked on site by the contractor or their representatives to confirm or query any information or dimension given on this drawing or any



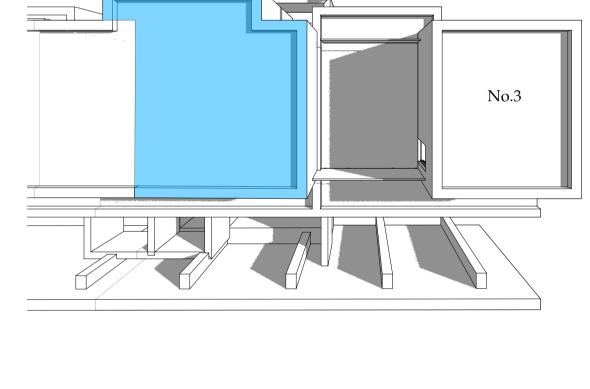




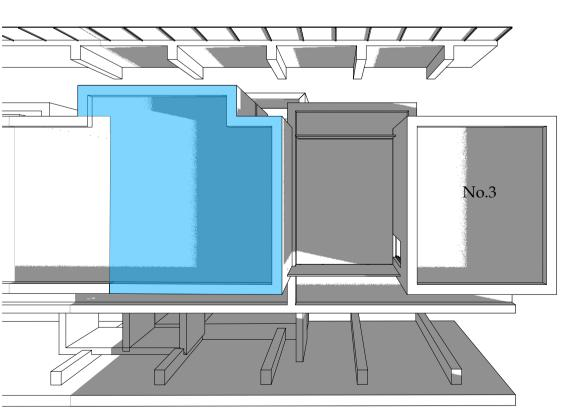
2 20th March 09:00 Top View



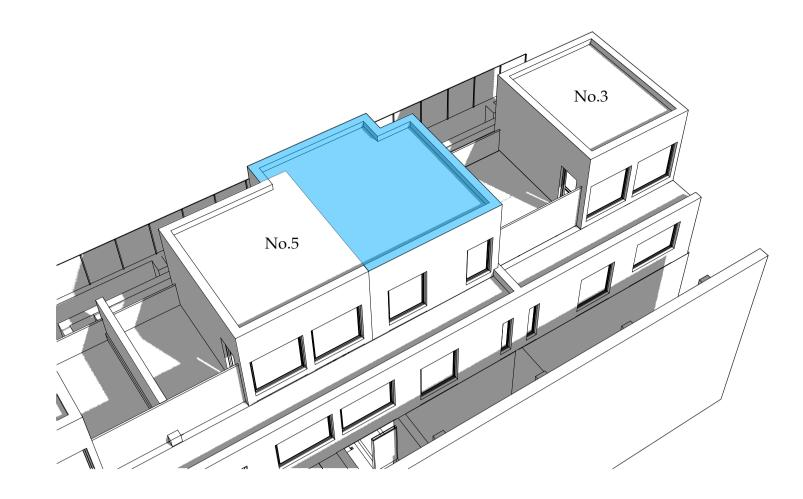
7 20th June 09:00 Southern View 8 20th June 09:00 Top View



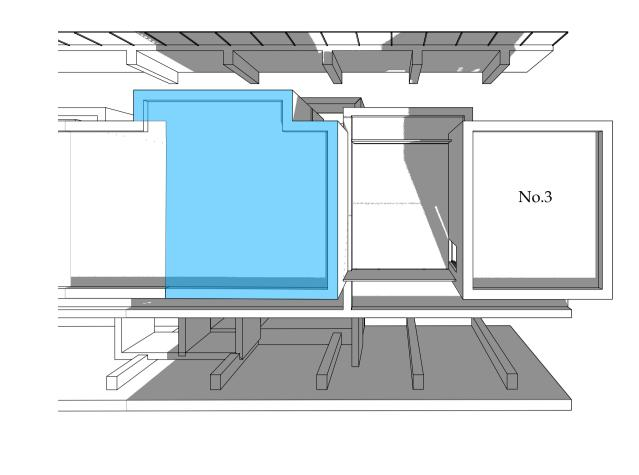




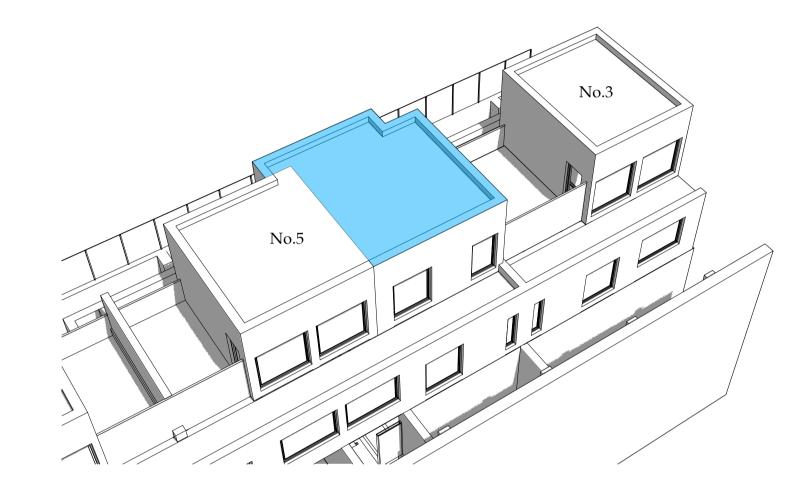
20th December 09:00 Top View



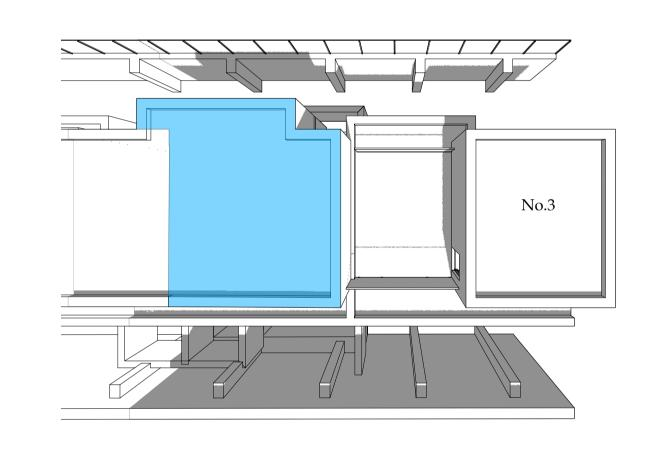
3 20th March 13:00 Southern View



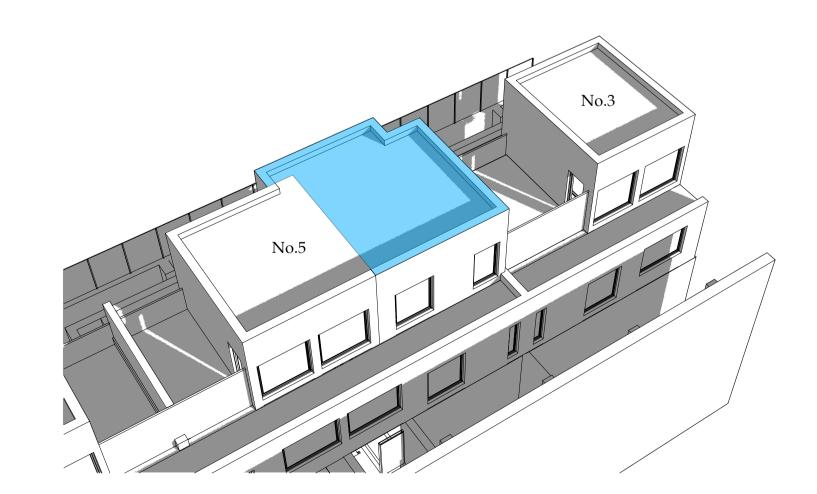
20th March 17:00 Southern View



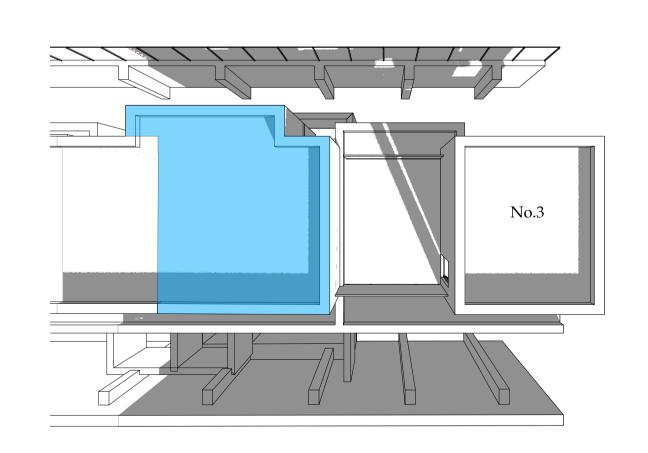
9 20th June 13:00 Southern View



20th June 13:00 Top View



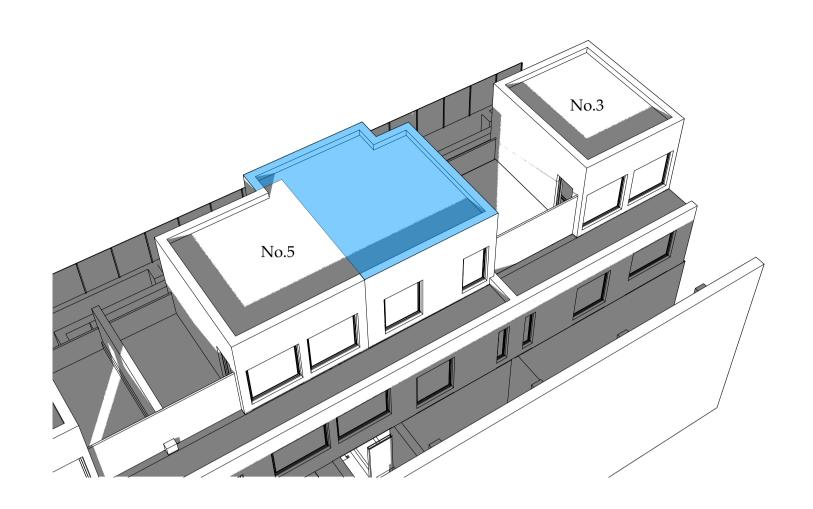




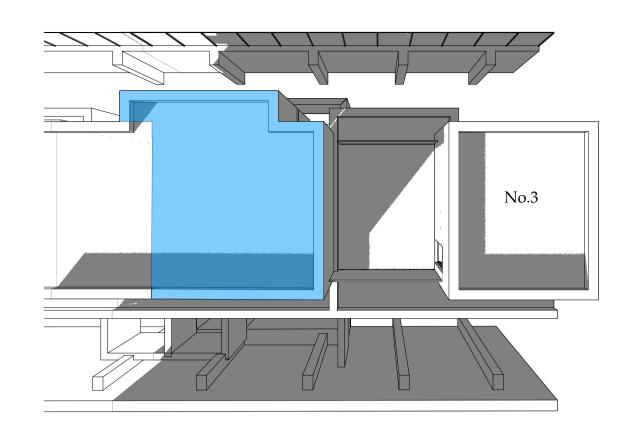
17	20th December 13:00
\ 17	Top View

Top view			
	Planning Planning		
	Whittlebury Mews West		
GWYLORDYFAIN. CRASWALL. HR2 0PP www.faegen.co.uk	Proposed Sun Path Diagrams 1		
Note - Drawings are for design intent only. Responsibility is not accepted for construction information. All information is provided is on the basis that all dimensions are checked on site by the contractor or their representatives to	NITCO A1	FGN /22	Date

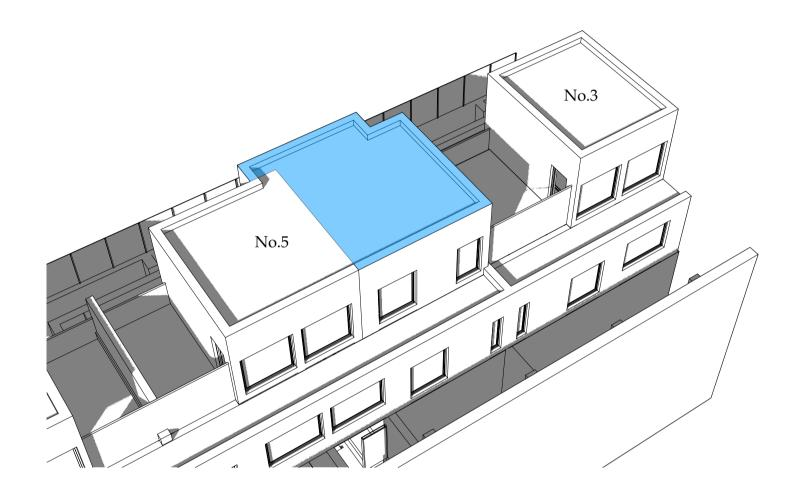
WM/MAS/101



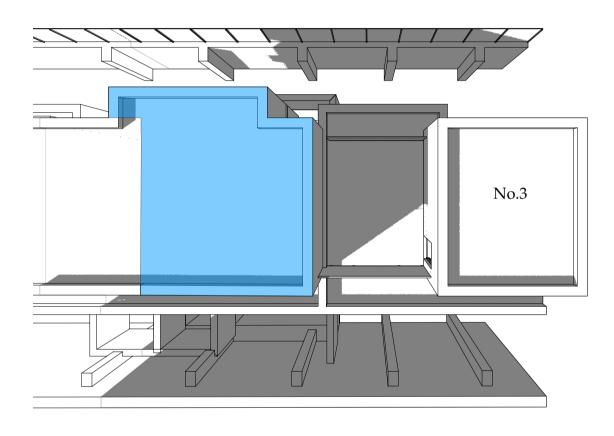




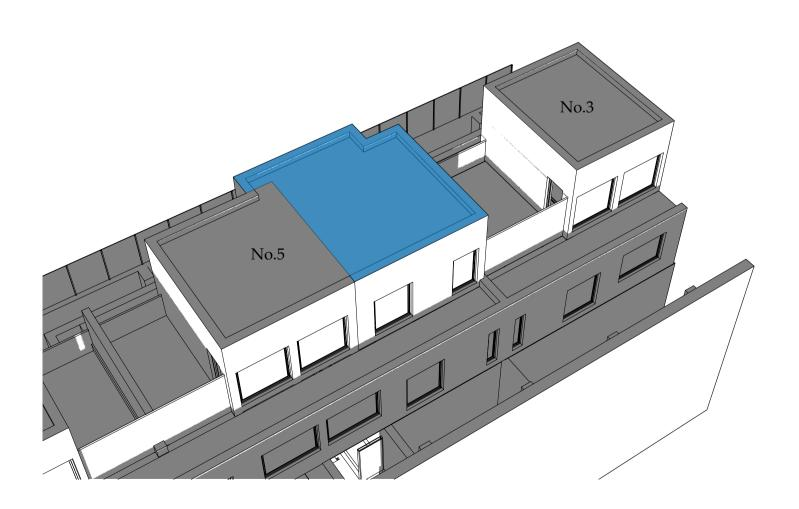




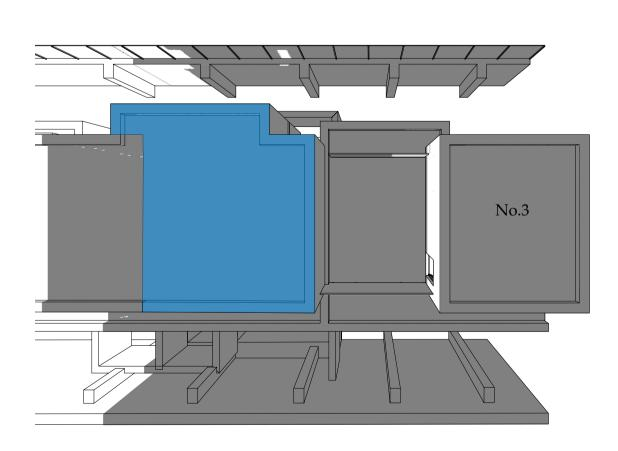
20th June 17:00 Southern View



20th June 17:00 Top View







20th December 17:00 Top View

	Purpose Planning	
	Whittlebury Mews West	
GWYLORDYFAIN. CRASWALL HR2 0PP www.faegen.co.uk	Proposed Sun	Path Diagrams
lote - Drawings are for design intent only. Responsibility is not accepted for onstruction information. All information is provided is on the basis that all imensions are checked on site by the contractor or their representatives to	NITCOAI	<sub>Гов No.</sub> FGN/22

Prawing No.
WM/MAS/102 October 2019