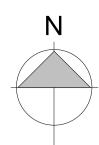
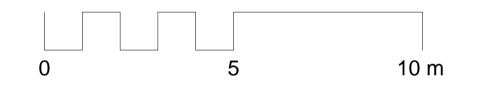


Proposed Planning Site Plan



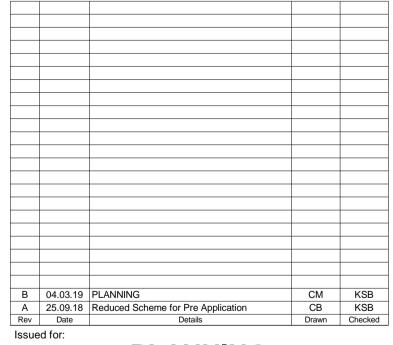


This drawing is subject to full verification by measured and structural survey, engineering design, confirmation of boundaries, easements and covenants.

This drawing is subject to full consultation with statutory bodies and associated consents.

The information is based upon OS information and topographical information supplied by third parties.

There is design development yet to take place that may affect reported areas and drawings. All drawings should be treated as approximate, therefore and decision to be made on the basis of these predictions, whether as to project viability, pre-letting, lease arrangements or the like should include allowances for possible increase or decrease inherent in the design development & construction process and should always be referred back to the legal ownership and land registry plans. All boundaries shown are 'or thereby' and are thus indicative only.



PLANNING

Project/Client:	Project No:	
The Hall Senior School Hampstead London	IALN14-0046	
	Dwg No: P10-00-02	
	Rev:	
Drawing:	Scale:	
Proposed Site Plan	As indicated	@A1
	Drawn By:	Date:
	СВ	04.11.16
	Checked By:	Date:
	KS	04.11.16

NORR

Tennyson House, 159-165 Great Portland Street, London, W1W 5PA T: +44 (0)207 5800 400 www.norr.com