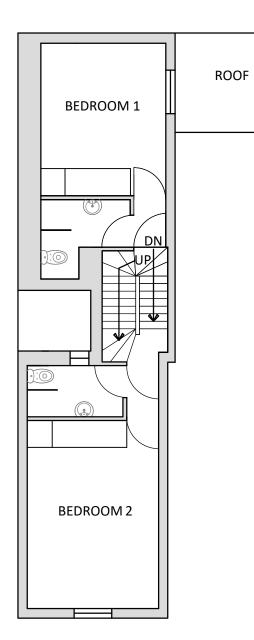
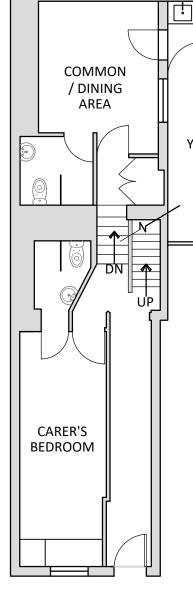
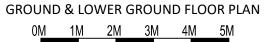


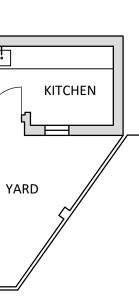
SECOND FLOOR PLAN



SPLIT LEVEL MEZZANINE & FIRST FLOOR PLAN







Reople Space Limited Intecture - Planning - Urban Design Inte drawing is for PLANNING only NOT for Construction. Do Not Scale. Copyright of People & Space Limited Key: Note: Design: Intertion: Intertion: Intertion: Intertion: Intertion: Intertion: Intertion: Intertion: Intertion:				
www.poopleandspace.co.uk This drawing is for PLANNING only NOT for Construction. Do Not Scale. Copyright of People & Space Limited Key: Note: Note: Space Limited Note: Date Note: Date PROPOSED TO THE EXISTING BUILDING Date Rev. Notes Date Pace 1 2000 2000 Image: 1 2000 2000 2000 Rev. Notes Date Pace 2 2000 2000 Image: 1 2000 2000 Image: 1 2000 2000 2000 Rev. Notes Date 2000 Image: 1 2000 2000 2000 Image: 1 2000 2000 2000 Image: 1 2000 2000 2000 </td <td colspan="4"></td>				
NOT for Construction. Do Not Scale. Copyright of People & Space Limited Key: Note: Note: NOT EXTERNAL CHANGES ARE PROPOSED TO THE EXISTING BUILDING Rev. Notes Date Buil DING International Scale. International Scale. Rev. Notes Date International Scale. International Scale. International Scale. Rev. Notes Date International Scale. International Scale. International Scale. Rev. Notes Date Rev. International Scale. International Scale. Rev. Notes Date International Scale. International Scale. International Scale. Rev. Notes International Scale. International Scale. International Scale. International Scale. International Scale. International Scale. International Scale. International Scale. International Scale. International Scale. Rev. Notes International Scale. International Scale. International Scale. International Scale. International Scale. International Scale.	E			
Note: Notes SARE proposed to the existing building PROPOSED TO THE EXISTING BUILDING Rev. Notes Rev. Date Rev. Date Image: Same Same Same Same Same Same Same Same	N Co	OT for Construction. Do Not	Scale.	
PROPOSED TO THE EXISTING BUILDING BUILDING State BUILDING Date BUILDING Date Rev. Notes Date Image: State St				
Image: section of the section of t	PROPOSED TO THE EXISTING			
Image: section of the section of t				
Image: section of the section of t				
Image: section of the section of t				
Image: section of the section of t	Rev	Notes	Data	
AREA CAMDEN GROUP Basia BAYHAM STREET LONDON NW1 0AADrawing Title PROPOSED FLOOR PLANSPurposeFor PlanningPurposeC141DateJAN. 2019Drawn byANYChecked byBALDrawing NumberC141_03	ILEV.	NOLES	Date	
AREA CAMDEN GROUP Basia BAYHAM STREET LONDON NW1 0AADrawing Title PROPOSED FLOOR PLANSPurposeFor PlanningPurposeC141DateJAN. 2019Drawn byANYChecked byBALDrawing NumberC141_03				
AREA CAMDEN GROUP Basia BAYHAM STREET LONDON NW1 0AADrawing Title PROPOSED FLOOR PLANSPurposeFor PlanningPurposeC141DateJAN. 2019Drawn byANYChecked byBALDrawing NumberC141_03				
AREA CAMDEN GROUP Basia BAYHAM STREET LONDON NW1 0AADrawing Title PROPOSED FLOOR PLANSPurposeFor PlanningPurposeC141DateJAN. 2019Drawn byANYChecked byBALDrawing NumberC141_03				
AREA CAMDEN GROUP Basia BAYHAM STREET LONDON NW1 0AADrawing Title PROPOSED FLOOR PLANSPurposeFor PlanningPurposeC141DateJAN. 2019Drawn byANYChecked byBALDrawing NumberC141_03				
AREA CAMDEN GROUP Basia BAYHAM STREET LONDON NW1 0AADrawing Title PROPOSED FLOOR PLANSPurposeFor PlanningPurposeC141DateJAN. 2019Drawn byANYChecked byBALDrawing NumberC141_03				
AREA CAMDEN GROUP Basia BAYHAM STREET LONDON NW1 0AADrawing Title PROPOSED FLOOR PLANSPurposeFor PlanningPurposeC141DateJAN. 2019Drawn byANYChecked byBALDrawing NumberC141_03				
AREA CAMDEN GROUP Basia BAYHAM STREET LONDON NW1 0AADrawing Title PROPOSED FLOOR PLANSPurposeFor PlanningPurposeC141DateJAN. 2019Drawn byANYChecked byBALDrawing NumberC141_03				
AREA CAMDEN GROUP Basia BAYHAM STREET LONDON NW1 0AADrawing Title PROPOSED FLOOR PLANSPurposeFor PlanningPurposeC141DateJAN. 2019Drawn byANYChecked byBALDrawing NumberC141_03				
AREA CAMDEN GROUP Basia BAYHAM STREET LONDON NW1 0AADrawing Title PROPOSED FLOOR PLANSPurposeFor PlanningPurposeC141DateJAN. 2019Drawn byANYChecked byBALDrawing NumberC141_03				
Project Name 33 BAYHAM STREET LONDON NW1 0AA Drawing Title PROPOSED FLOOR PLANS Purpose For Planning C141 Date JAN. 2019 ANY ANY Checked by BAL Drawing Number C141_03	-			
Drawing Title PROPOSED FLOOR PLANSPurposeFor PlanningProject numberC141DateJAN. 2019Drawn byANYChecked byBALDrawing NumberC141_03	Project Name 33 BAYHAM STREET LONDON			
Project numberC141DateJAN. 2019Drawn byANYChecked byBALDrawing NumberC141_03	Drawing Title			
Project numberC141DateJAN. 2019Drawn byANYChecked byBALDrawing NumberC141_03	Purpose For Planning			
Drawn by ANY Checked by BAL Drawing Number C141_03	Project	number	C141	
Checked byBALDrawing NumberC141_03	Date	JAN	N. 2019	
Drawing Number C141_03	Drawn	ру	ANY	
Number C141_03	Checke	d by	BAL	
Scale @ A3 AS SHOWN		C141_	_03	
	Scale @	AS SH	IOWN	