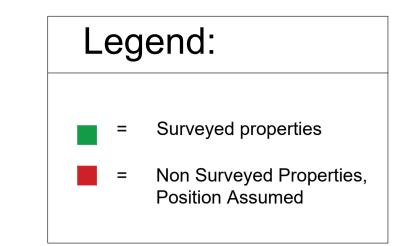
External Facade Elevation With Sonair Location Scale: 1:100 @ A1





Revision:		Amendment:	Do not reproduce this drawing without written permission.	
	12-10-2018	Issued for planning application	All dimensions are in millimetres unless stated otherwise.	
				Hig
			Drawing Not For Construction	

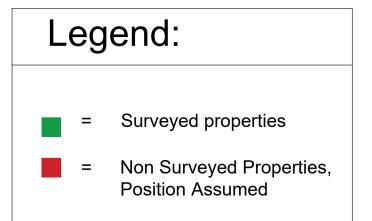


London NW1 2DN

		Site Address:	arrington Ctroot	Landon NIVA/A			
COSTAIN	SKANSKA	Cartmel, Harrington Street, London, NW1					
OUDIAIN		External Ea	st Elevation-Pro	posed			
Costain S	kanska Joint Venture						
	9th Floor	Drawn by:	Reviewed by:	Checked by:	Presentation Scale:		
The Tower		PB	AP	AB	1:100 @ A1		
1 Eversholt Street		Date:	Drawing No:			Revision:	
London NW1 2DN				ARTMEL-I	PR-EL-01	1.0	


External Facade Elevation With Sonair Location
Scale: 1:100 @ A1

All Sonairs Are Located Behind The Balcony





Revision:		Amendment:	Do not reproduce this drawing without written permission.	
	12-10-2018	Issued for planning application	All dimensions are in millimetres unless stated otherwise.	
				H
			Drawing Not For Construction	



London NW1 2DN

London NW1 2DN

Cartmel, Harring	ton Street, Lo	ndon, NW1	
awing Title:	5		
external West El	levation-Propo	sed	
Drawn by:	Reviewed by:	Checked by:	Presentation Scale:
PB	AP	AB	1:100 @ A1
ate: Drawing No	D:		

External Facade Elevation With Sonair Location Scale: 1:50 @ A1 Legend: Surveyed properties Non Surveyed Properties,Position Assumed Site Address:

Cartmel, Harrington Street, London, NW1 Revision: Date:
1.0 12-10-2018 Do not reproduce this drawing without written permission. HS2 COSTAIN SKANSKA All dimensions are in millimetres unless stated otherwise. External North Elevation-Proposed High Speed (HS2) Limited 1st - 3rd Floor The Podium Costain Skanska Joint Venture 9th Floor The Tower 1 Eversholt Street Presentation Scale: 1:50 @ A1 1 Eversholt Street

Date: Drawing No: 10-10-2018 EW-NI-CARTMEL-PR-EL-03 1.0

London NW1 2DN

London NW1 2DN

Drawing Not For Construction

External Facade Elevation With Sonair Location Scale: 1:50 @ A1 Legend: = Surveyed properties Non Surveyed Properties,Position Assumed

Revision:		Amendment:	Do not reproduce this drawing without written permission.	
1.0	12-10-2018	Issued for planning application	All dimensions are in millimetres unless stated otherwise.	
				•
				High
			Drawing Not For Construction	



A	Cartmel, Harrington Street, London, NW1						
	Drawing Title: External So	outh Elevation-Pro	pposed				
	Drawn by:	Reviewed by:	Checked by:	Presentation Scale:			
	РВ	AP	AB	1:50 @ A1			
	Date: 10-10-2018	EW-NI-CA	ARTMEL-F	PR-EL-04	Revision:		