



Verizon Outside Plant Infrastructure Dept, Room 3.31 2-6 St Pancras Way London NW1 0QG United Kingdom Tel: +44 (0) 20 7984 2654 Fax: +44 (0) 20 7984 2632 E-M: osp-team@uk.verizon.com

Dear Sir/Madam,

<u>C2 Plant Enquiry</u>

We have reviewed your proposed plan and have enclosed maps of the areas in which Verizon (Formally known as MCI WorldCom, MFS) has apparatus in the area concerned. Please note these maps are for approximate location only. To determine the exact location a trial hole must be dug using extreme caution.

Where U/G plant is affected and requires rerouting; you must submit draft details of the proposed scheme with a request for a 'C3 Budget Estimate' to email osp-team@uk.verizon.com. These should be returned to you within 30 working days on receipt of your request.

If you have any further queries, please do not hesitate to call us on the above numbers.

Yours faithfully Plant Protection Officer

C3 Budget Estimates Controller Verizon Room 3.31 2-6 St Pancras Way Camden London NW1 0QG Tel: +44 (0) 20 7984 2654 Fax: +44 (0) 20 7984 2632

Please Note. To enable us to process you enquiry as quickly as possible, please ensure that you include a post code and/or an Ordnance Survey Grid Reference. Chambers may also be marked as MCI, W-Com, MFS. Thank you for your co-operation

Ormond, Amaris

From:	UK OSP-Team <osp-team@uk.verizon.com></osp-team@uk.verizon.com>
Sent:	11 December 2018 13:22
То:	Utility Solutions GDC Requests
Cc:	UK OSP-Team
Subject:	RE: urgent Plant Enquiry - 71681 - Site off Wadham Gardens, London - Please respond by 11/12/2018
Attachments:	C2 Yes Letter.doc; Tq2683ne.pdf; TQ2684SE.pdf; TQ2783NW.pdf; Tq2784sw.pdf
Categories:	AO Dealing With

Dear Sir/Madam

Verizon is a licensed Statutory Undertaker.

We have reviewed your plans and have determined that Verizon (Formally known as MCI WorldCom, MFS) does have apparatus in the areas concerned. Please see attached location map/maps If you have any further queries please do not hesitate to call.

Yours faithfully

Plant Protection Officer E.mail osp-team@uk.verizon.com

From: Utility Solutions GDC Requests [mailto:requests.utilitysolutions@atkinsglobal.com] **Sent:** Friday, December 7, 2018 4:21 AM

To: plantenquiries@catelecomuk.com; plantenquiries@energetics-uk.com; enquiries@environment-agency.gov.uk; plantenquiries@instalcom.co.uk; opburiedservicesenquiries@networkrail.co.uk; assetrecords@utilityassets.co.uk; interoute.enquiries@plancast.co.uk; nrswa@sky.uk; UK OSP-Team; National Plant Enquiry's **Subject:** [E] urgent Plant Enquiry - 71681 - Site off Wadham Gardens, London - Please respond by 11/12/2018 **Importance:** High

Urgent- It would be greatly appreciated if you could reply ASAP, where possible by 28/12/2018. Thanks in advance.

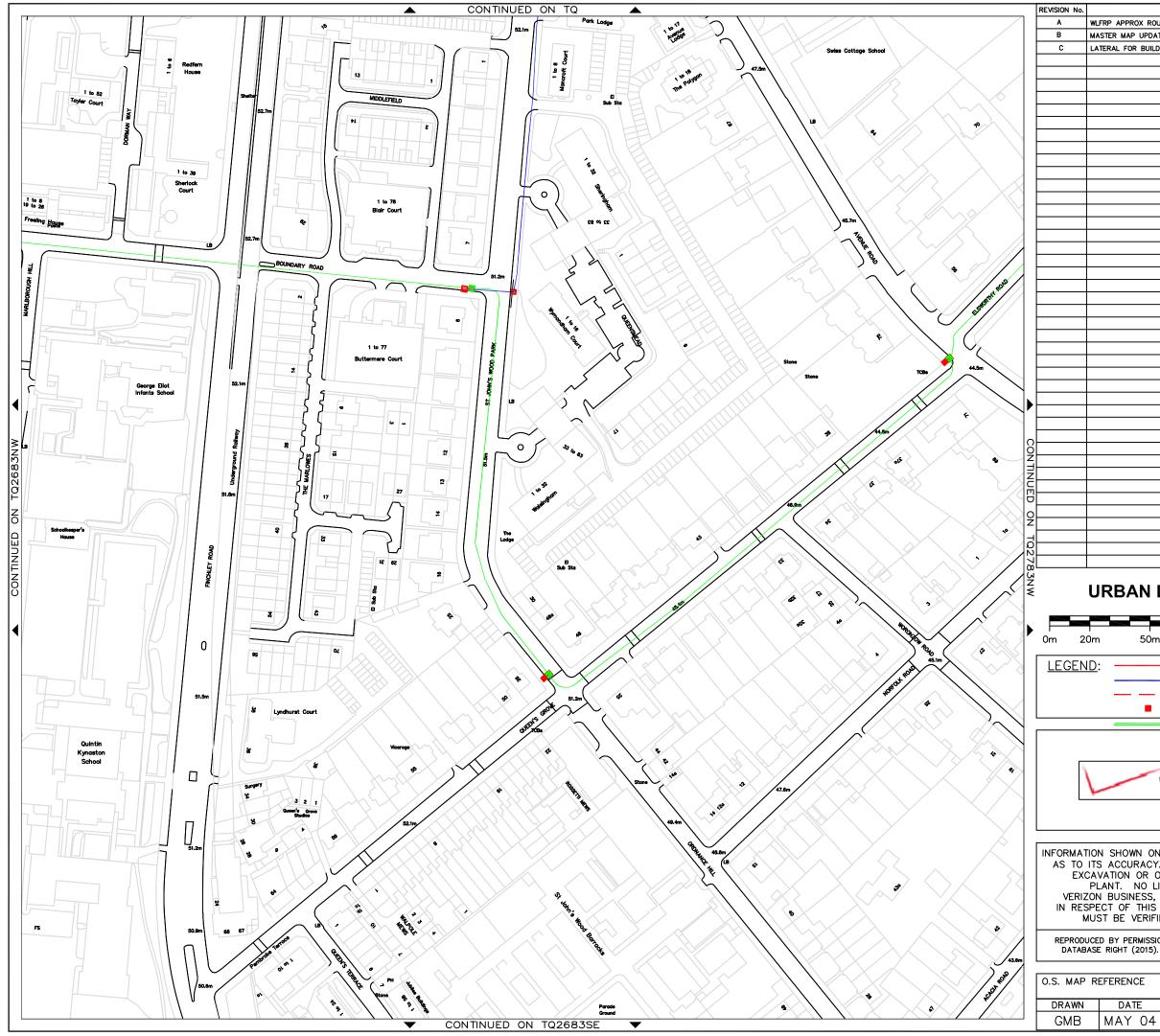
Our Reference: 71681 Site Name: Site off Wadham Gardens, London Works Description: Building Works - Low Rise Site Grid References: 527045 183942,527076 183907,527015 183979,527070 183983,527020 183902

To whom it may concern,

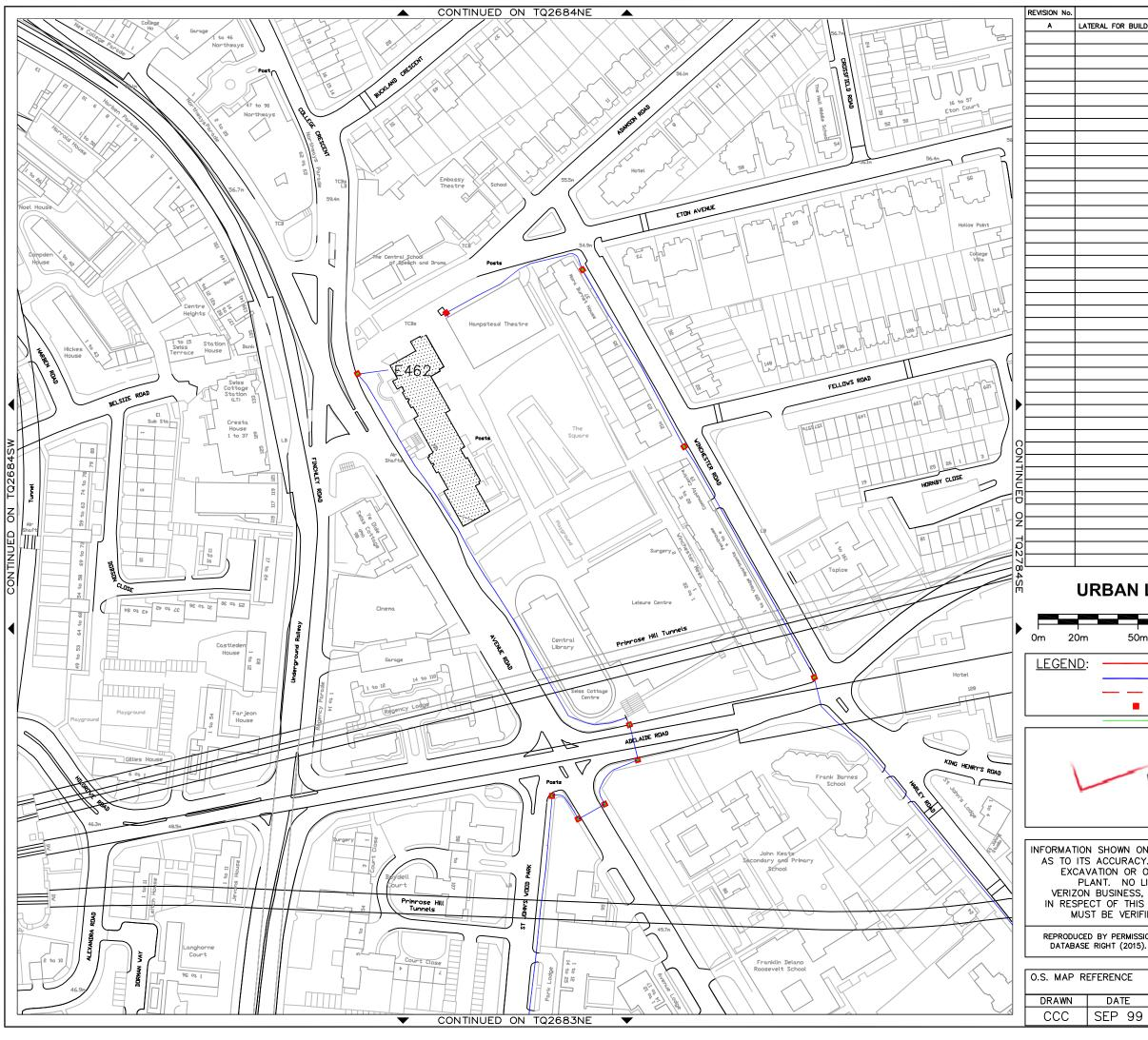
Please find enclosed a plant enquiry for your attention.

We request plans showing the location of your company's affected plant in relation to the entire site area shown within the boundary on the attached map. Grid references and postcodes relative to the site boundary are provided on the attached map to help you locate the site.

Within your response please quote our reference number and the name of the site shown above. If you do not have any apparatus in this area, please could you send written confirmation to declare that no apparatus is affected. Please also include information relating to the use and location of Radio Frequency Identification Devices (RFIDs) where available.

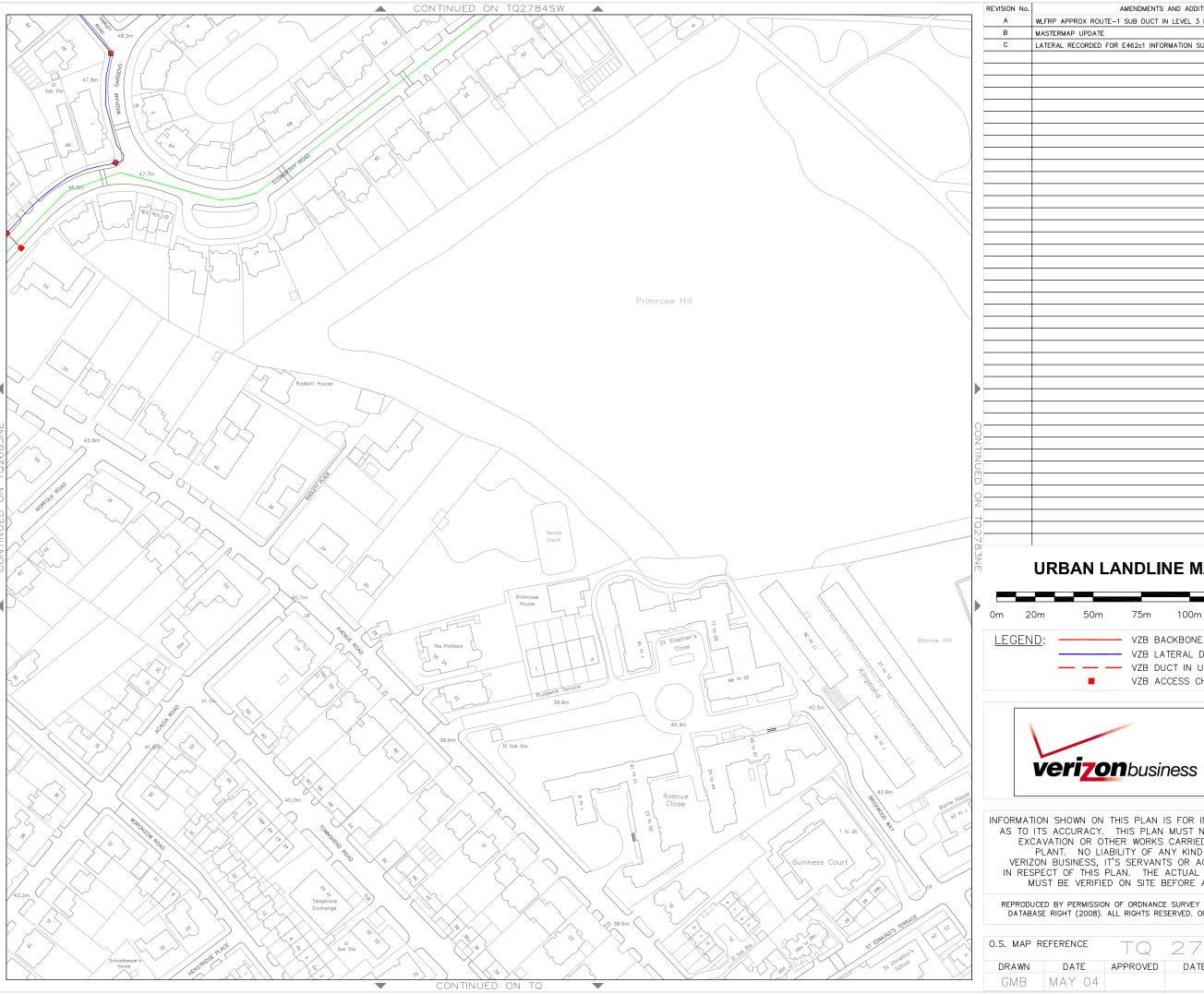


AMENDMENTS AND ADDITIONS OX ROUTE-1 SUB DUCT IN LEVEL 3 NETWORK RECORDED	DRAWN GMB	DATE 12/05/05
UPDATE R BUILDING E462c1 RECORDED INFORMATION SUPPLIED BY BQA	GMB GMB	13/10/08 04/03/09
		1 1
		1
N LANDLINE MAP TILE 500	x500m	ו
50m 75m 100m		200m
VZB BACKBONE DUCT IN CARRIAGEW	AY/FOOT	VAY
	/FOOTWA	Y
── ── VZB DUCT IN UTILITY TUNNEL VZB ACCESS CHAMBERS		
<u>MZVELABLEDUK</u> T3rd PARTY DUCT/CHAN	IBER	
Basingsto Reading,	<u>BERKS</u>	ıd
verizon RG26DĂ (<u>GBR</u>	
Tel: +44	118 90	055000
IN ON THIS PLAN IS FOR INDICATION ONLY, NO RACY. THIS PLAN MUST NOT BE RELIED UPON OR OTHER WORKS CARRIED OUT IN THE VICINIT NO LIABILITY OF ANY KIND WHATSOEVER IS ACC ESS, IT'S SERVANTS OR AGENTS FOR ANY ERRO THIS PLAN. THE ACTUAL POSITION OF UNDER A CEDIELED ON SITE BEFORE ANY MECHANICAL PLA	IN THE E Y OF VER EPTED B OR OR OM ROUND SI	VENT OF IZON Y IISSION ERVICES
/ERIFIED ON SITE BEFORE ANY MECHANICAL PLA RMISSION OF ORDNANCE SURVEY ON BEHALF OF HMSO. © C 2015). ALL RIGHTS RESERVED. ORDNANCE SURVEY LICENCE	ROWN COP	RIGHT AND
™ TQ 2683 NE		
· · · · · · · · · · · · · · · · · · ·	ET SIZE	REVISION
04 1:1875	A3	С
CAD FILE No J.DWG\Uk_n	twk\Base Maps	Worldcom Network



AMENDMENTS	AND ADDITIONS			DRAWN	DATE
BUILDING E462c1 RECO	RDED INFORMATION	N SUPPLIED BY BQ	A	GMB	04/03/09
		TILE 50)0x	500 n	n
50m 75m	100m				200m
VZ BAG	CKBONE DUCT	IN CARRIAGE	EWAY	/FOOTW	AY
VZ DUG	CT IN UTILITY		/AY/I	FOOTWAY	,
	CESS CHAMBE	ERS ARTY DUCT/C	НАМ	BFR	
wowin	~~	Basings Reading RG26D	g, E	<u>BERKS</u>	
veriz	JII	1102007			
		Tel: +·	44	118 9	055000
N ON THIS PLAN			NO V		Y IS MADE
RACY. THIS PLAN	MUST NOT E	BE RELIED UP	'ON I	N THE E	VENT OF
OR OTHER WORKS	NY KIND WH	ATSOEVER IS	ACCE	EPTED B	Y
ESS, IT'S SERVAN THIS PLAN. THE	ACTUAL POS	ITION OF UND	ERGF	ROUND S	ERVICES
ERIFIED ON SITE E	BEFORE ANY	MECHANICAL	PLAN	NT IS US	ED
RMISSION OF ORDNANC 2015). ALL RIGHTS RE					
ЭЕ Т					
ļ		84SE			
E APPROVED	DATE	SCALE 1:1875		et size A3	REVISION A

CAD FILE No. — J: DWG\Uk_ntwk\Base Maps\Worldcom Network\WC-



AMENDMENTS AND ADDITIONS	DRAWN	DATE
ROUTE-1 SUB DUCT IN LEVEL 3 NETWORK RECORDED	GMB	12/05/05
PDATE	GMB	13/10/08
RDED FOR E462c1 INFORMATION SUPPLIED BY KELLYS BQA	GMB	04/03/09
N LANDLINE MAP TILE 500	xouum	1

50m	75m	100m	200m
	VZB LAT VZB DUC	KBONE DUCT IN CARRIAGEWAY/FOOTWAY ERAL DUCT IN CARRIAGEWAY/FOOTWAY T IN UTILITY TUNNEL ESS CHAMBERS	

Basingstoke Road Reading, <u>BERKS</u> RG26DĂ <u>GBR</u>

Tel: +44 118 9055000

INFORMATION SHOWN ON THIS PLAN IS FOR INDICATION ONLY, NO WARRANTY IS MADE AS TO ITS ACCURACY. THIS PLAN MUST NOT BE RELIED UPON IN THE EVENT OF EXCAVATION OR OTHER WORKS CARRIED OUT IN THE VICINITY OF VERIZON PLANT. NO LIABILITY OF ANY KIND WHATSOEVER IS ACCEPTED BY VERIZON BUSINESS, IT'S SERVANTS OR AGENTS FOR ANY ERROR OR OMISSION IN RESPECT OF THIS PLAN. THE ACTUAL POSITION OF UNDERGROUND SERVICES MUST BE VERIFIED ON SITE BEFORE ANY MECHANICAL PLANT IS USED

REPRODUCED BY PERMISSION OF ORDNANCE SURVEY ON BEHALF OF HMSO. © CROWN COPYRIGHT AND DATABASE RIGHT (2008). ALL RIGHTS RESERVED. ORDNANCE SURVEY LICENCE NUMBER 100017989.

ICE	TQ	278	3 N V	\vee	
TE	APPROVED	DATE	SCALE	SHEET SIZE	REVISION
04			1:1875	A3	С
		С	AD FILE No J: DWG	\Uk_ntwk\Base Maps	Worldcom Network\WC



ROUTE-1 SUB DUCT IN LEVEL 3 NETWORK RECORDED GMI RDED FOR E462c1 INFORMATION SUPPLIED BY KELLY'S BQA	WN DATE
	B 04/03/09
I LANDLINE MAP TILE 500x500)m

 20m
 50m
 75m
 100m
 200m

 ND:
 VZB BACKBONE DUCT IN CARRIAGEWAY/FOOTWAY

 VZB LATERAL DUCT IN CARRIAGEWAY/FOOTWAY

 VZB DUCT IN UTILITY TUNNEL

 VZB ACCESS CHAMBERS

 LEVEL 3 DUCT

 Basingstoke Road

 Reading, <u>BERKS</u>

 RG26DA <u>GBR</u>

 Tel: +44 118 9055000

INFORMATION SHOWN ON THIS PLAN IS FOR INDICATION ONLY, NO WARRANTY IS MADE AS TO ITS ACCURACY. THIS PLAN MUST NOT BE RELIED UPON IN THE EVENT OF EXCAVATION OR OTHER WORKS CARRIED OUT IN THE VICINITY OF VERIZON PLANT. NO LIABILITY OF ANY KIND WHATSOEVER IS ACCEPTED BY VERIZON BUSINESS, IT'S SERVANTS OR AGENTS FOR ANY ERROR OR OMISSION IN RESPECT OF THIS PLAN. THE ACTUAL POSITION OF UNDERGROUND SERVICES MUST BE VERIFIED ON SITE BEFORE ANY MECHANICAL PLANT IS USED

BASED UPON THE ORDNANCE SURVEY'S 1:1250 MAP OF 1993 WITH THE PERMISSION OF THE CONTROLLER OF HER MAJESTY'S STATIONERY OFFICE, (c) CROWN COPYRIGHT

TQ 2784 SW					
TE	APPROVED	DATE	SCALE	SHEET SIZE	REVISION
05			1:1875	A3	А
		с	AD FILE No J:DWG	G\Uk_ntwk\Base Maps	Worldcom Network