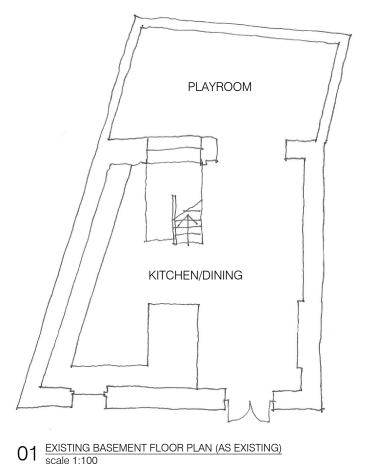
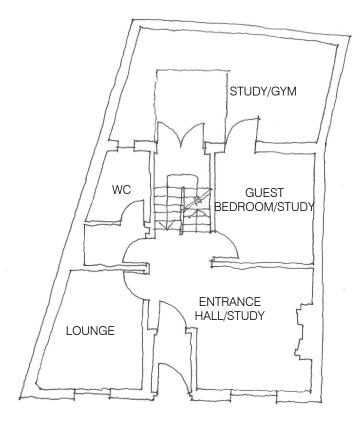
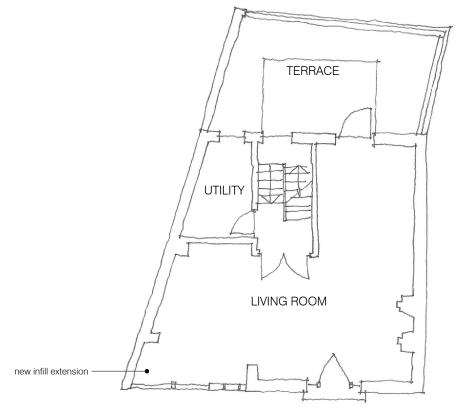
DO NOT SCALE FROM THE DRAWINGS.

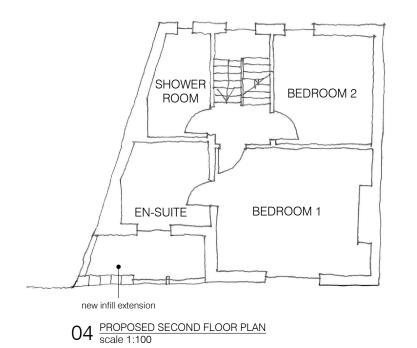


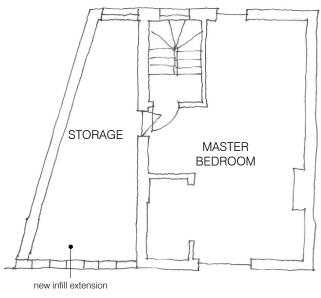


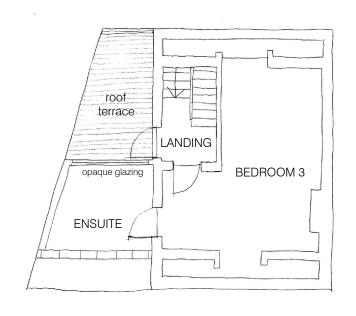


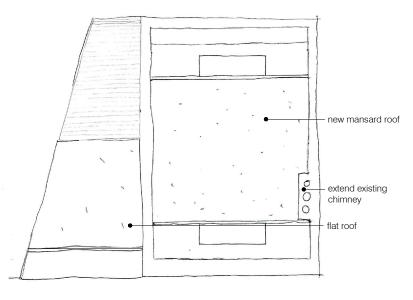
 $02 \ {\textstyle \frac{\text{PROPOSED GROUND FLOOR PLAN (AS EXISTING)}}{\text{scale 1:100}}}$











05 PROPOSED THIRD FLOOR PLAN scale 1:100

 $06 \; \tfrac{PROPOSED \; FOURTH \; FLOOR \; PLAN}{scale \; 1:100}$

 $07 \; \tfrac{PROPOSED \; ROOF \; PLAN}{\text{scale 1:100}}$

10m

project 33 INVERNESS STREET, NW1 7HB

status / number PLANNING / 438-102-P 1:100 @ A3

BRIAN O'REILLY ARCHITECTS

31 Oval Road, London, NW1 7EA +44 (0)20 7267 1184 www.brianoreillyarchitects.com mail@brianoreillyarchitects.com drawing PROPOSED PLANS

date 15.06.2017

DO NOT SCALE FROM THE DRAWINGS.



01 PROPOSED INVERNESS STREET ELEVATION scale 1:200

20m 4 8

project 33 INVERNESS STREET, NW1 7HB status / number PLANNING / 438-203-P 1:200 @ A3

BRIAN O'REILLY ARCHITECTS

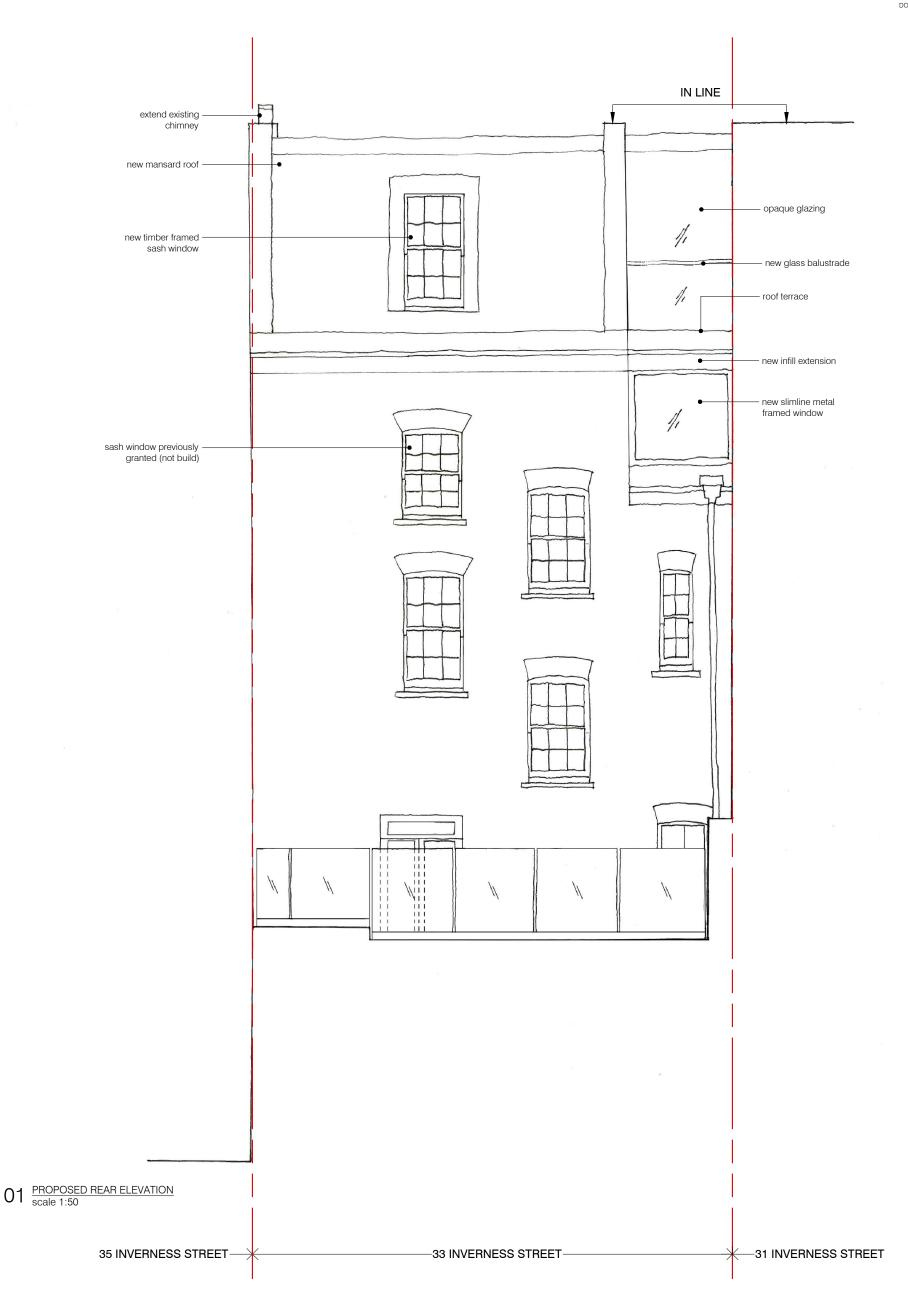
31 Oval Road, London, NW1 7EA +44 (0)20 7267 1184 www.brianoreillyarchitects.com mail@brianoreillyarchitects.com drawing STREET ELEVATION

date PROPOSED INVERNESS 15.06.2017

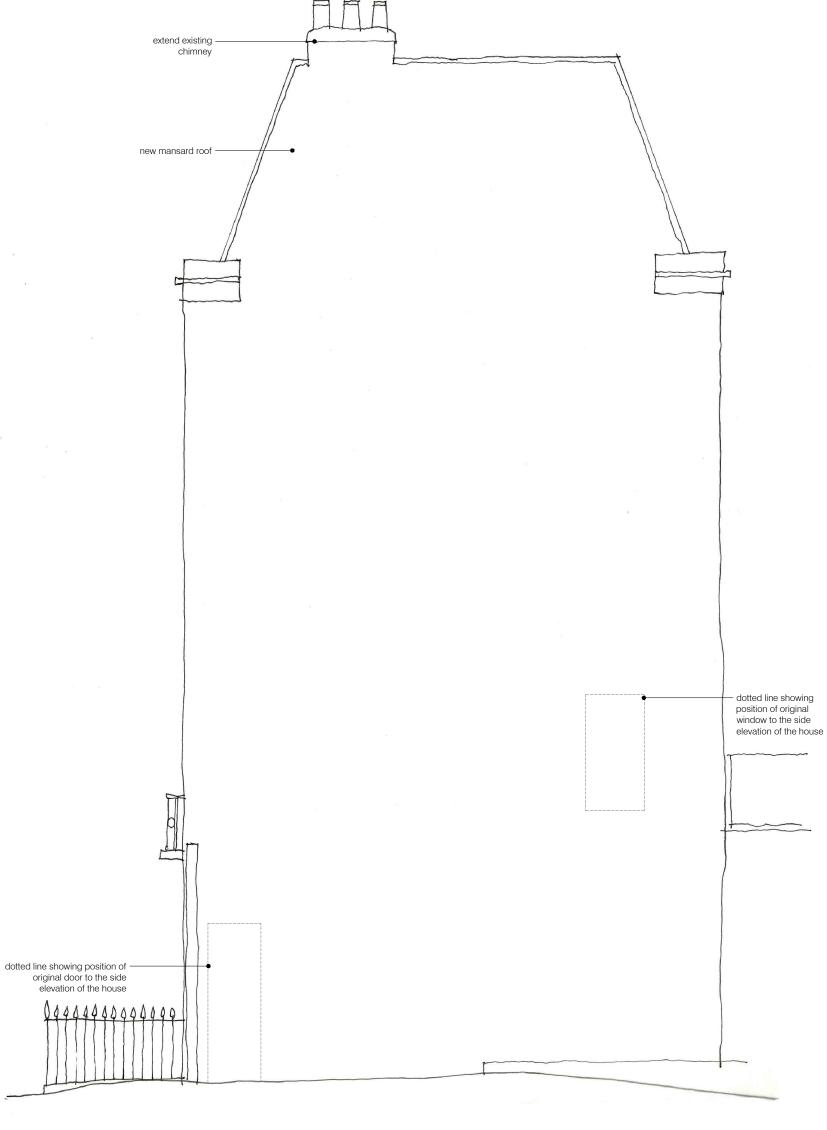
DO NOT SCALE FROM THE DRAWINGS.



DO NOT SCALE FROM THE DRAWINGS.



DO NOT SCALE FROM THE DRAWINGS.



 $01 \,\, \tfrac{PROPOSED \, SIDE \, ELEVATION}{scale \, 1:50}$

33 INVERNESS STREET, NW1 7HB

status / number

scale

PLANNING / 438-202-P 1:50 @ A3