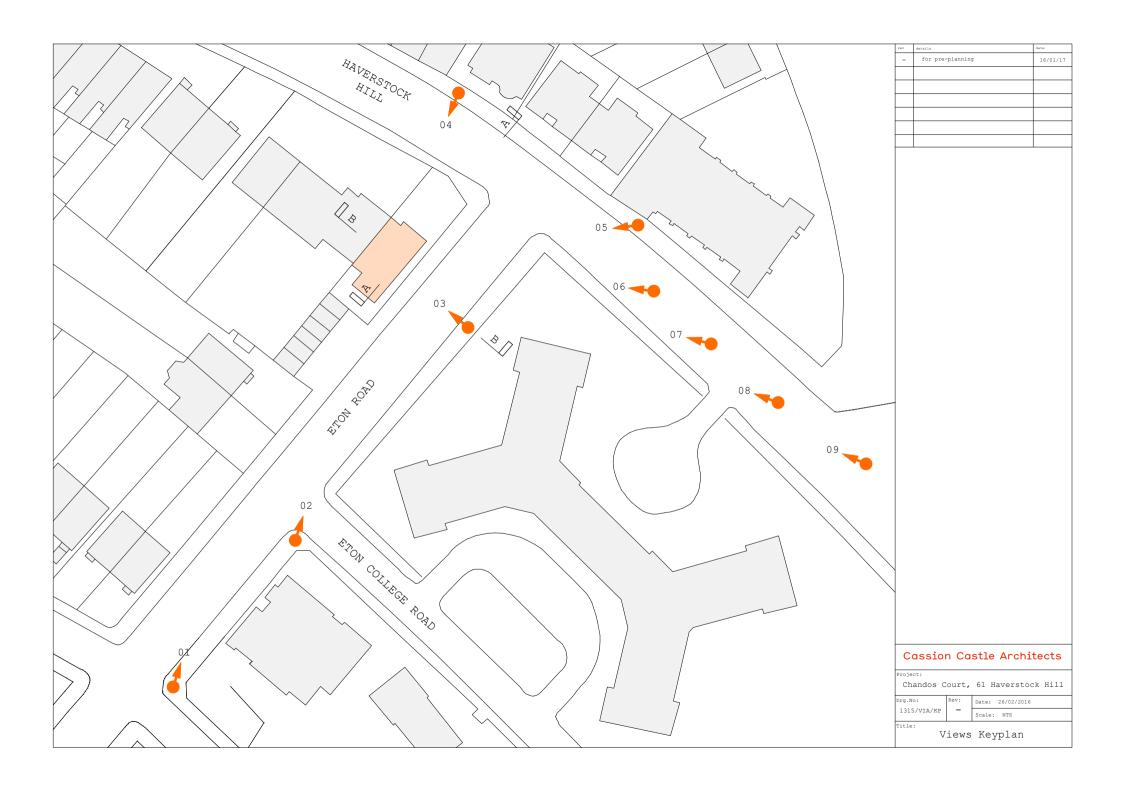
Visual Impact Assessment of Roof Extension to Chandos Court, 61 Haverstock Hill, NW3

Views 2, 3, 4, and 5, are taken from a model in Sketchup and then photoshopped into photographs taken from the locations indicated. This model includes the upper storey (even though it cannot be seen).


This assessment concludes that the upper storey is unappreciable from public view.

Cassion Castle Architects






View 1: from corner of Eton Road and Eton Villas



View 2: from corner of Eton Road and Eton College Road
Upper storey cannot be seen.



View 3: from opposite pavement on Eton Road

Upper storey cannot be seen.



View 4: from opposite pavement on Haverstock Hill

Upper storey cannot be seen.



View 5: from opposite pavement on Haverstock Hill adjacent to church
Upper storey cannot be seen.



View 6: from lower down Haverstock Hill (see plan)



View 7: from lower down Haverstock Hill (see plan)



View 8: from lower down Haverstock Hill (see plan)



View 9: from corner of Haverstock Hill and Prince of Wales Road

View of Chandos Court obscured.