



View of maximum visibility -PC









Existing Far View From Garden Boundary -P(

(No Point Cloud/foliage for clarity of model, alignment with sight lines from 24 Church Row.)




Rear Overview combined with point cloud



View from bottom of the street combined with point cloud

London NW3 6TH



Front overview combined with point cloud

RevID	ChID	Change Name	Date

0381 24, Perrins Walk Mr Chiew Y Chong 24, Perrins Walk Proposed Model Views with Point Cloud 1:200@A3

Drg No:0381.02.2.10 E Rev: File: 0381 -20-14tj.pln 07/11/2017

## **Jacques Partnership**

Architecture and Planning

Studio 5, Fosse Farm Barns
Nettleton
Chippenham
Wilts SN14 7NJ
01249 783533