

Figure 8 Ordnance Survey map, 1895 1:2,000 at A4

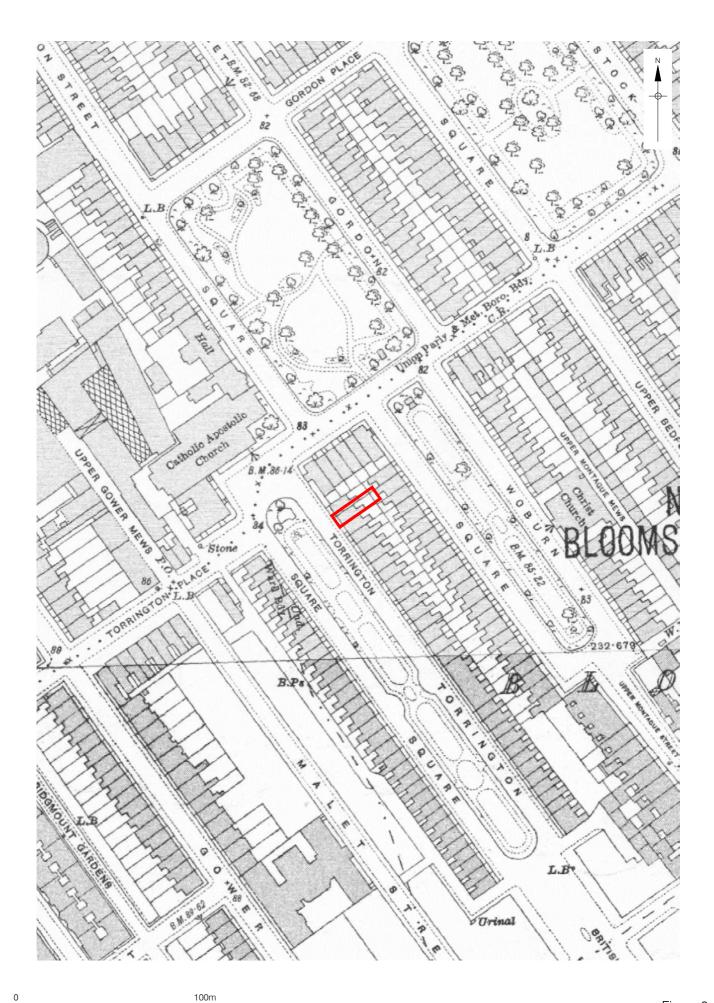
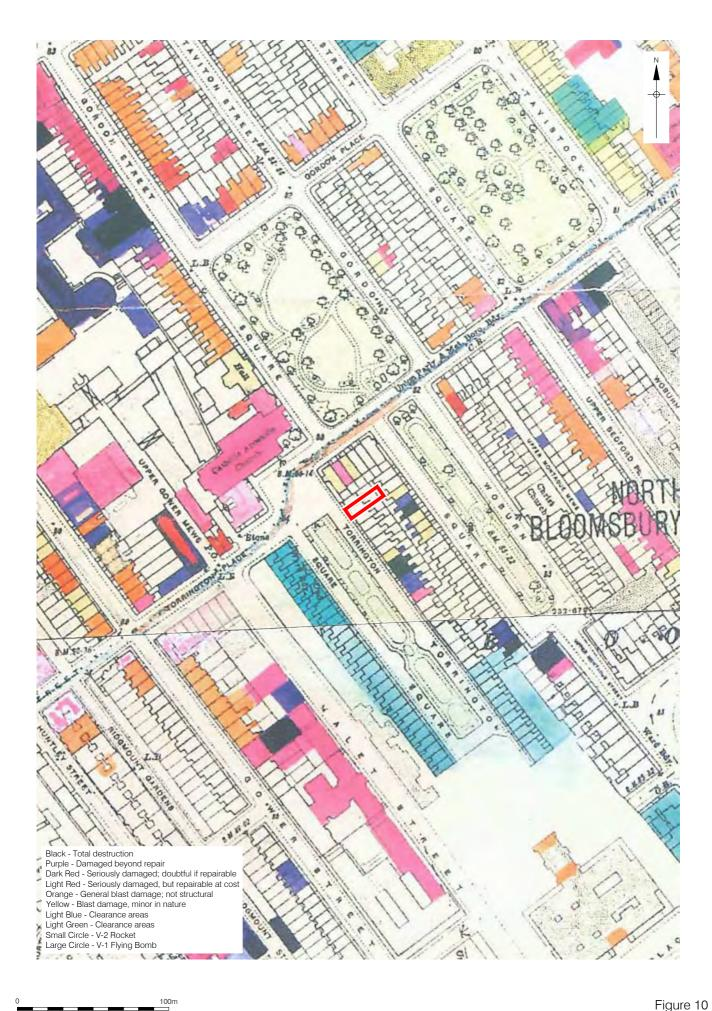
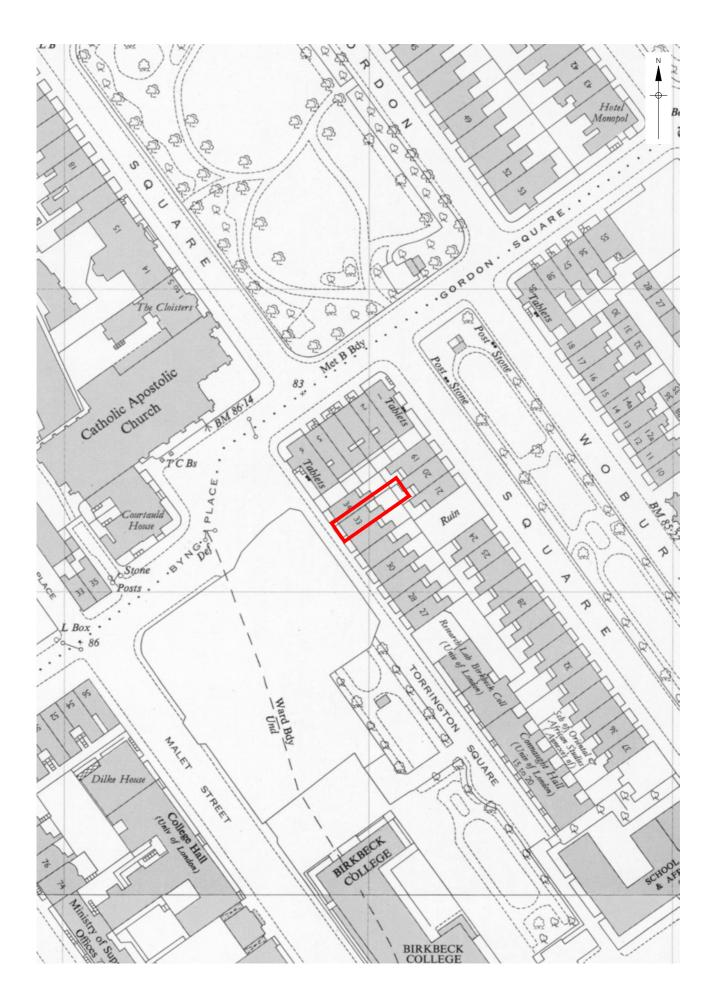


Figure 9 Ordnance Survey map, 1916 1:2,000 at A4



© Pre-Construct Archaeology Ltd 2017 21/06/17 MR Figure 10 LCC Bomb Damage map, 1939-45 1:2,500 at A4



0 50m © Pre-Construct Archaeology Ltd 2017 21/06/17 MR Figure 11 Ordnance Survey map, 1951 1:1,250 at A4