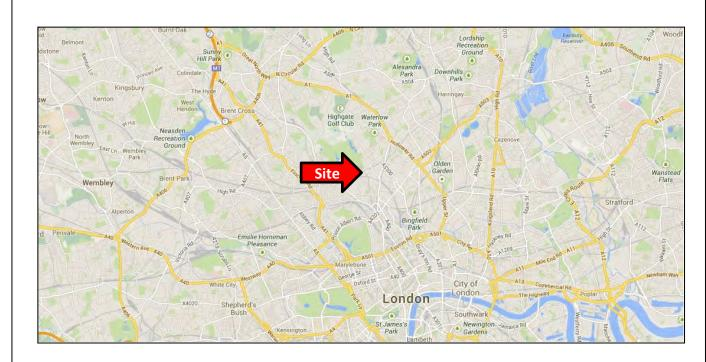
Α








Client: **Ramboll UK Limited**  Approximate site boundary

Project: Kiln Place, Camden, London

Source: Google Maps Ref: **OPN1594** 

Produced by and Copyright to 1st Line Defence Limited. Registered in England and Wales with CRN: 7717863. VAT No: 128 8833 79

Unit 3, Maple Park Essex Road, Hoddeson, Hertfordshire. EN11 0EX Email: info@1stlinedefence.co.uk Tel: +44 (0)1992 446 974





Client: Ramboll UK Limited

Approximate site boundary

Project: Kiln Place, Camden, London

Ref: **OPN1594** Source: Google Earth ™ Mapping Services

Produced by and Copyright to 1st Line Defence Limited. Registered in England and Wales with CRN: 7717863. VAT No: 128 8833 79

Ongon

e: Google Farth ™ Manning Services



**C1** 





Client: **Ramboll UK Limited**  Approximate site boundary

Project: Kiln Place, Camden, London

Source: The Client **OPN1594** Ref:

Essex Road, Hoddeson, Hertfordshire. EN11 0EX Email: info@1stlinedefence.co.uk Tel: +44 (0)1992 446 974





Essex Road, Hoddeson, Hertfordshire. EN11 0EX

Email: info@1stlinedefence.co.uk Tel: +44 (0)1992 446 974 Client: Ramboll UK Limited

Approximate site boundary

 $\bigwedge_{N}$ 

Project: Kiln Place, Camden, London

Ref: **OPN1594** Source: The Client





Essex Road, Hoddeson, Hertfordshire. EN11 0EX

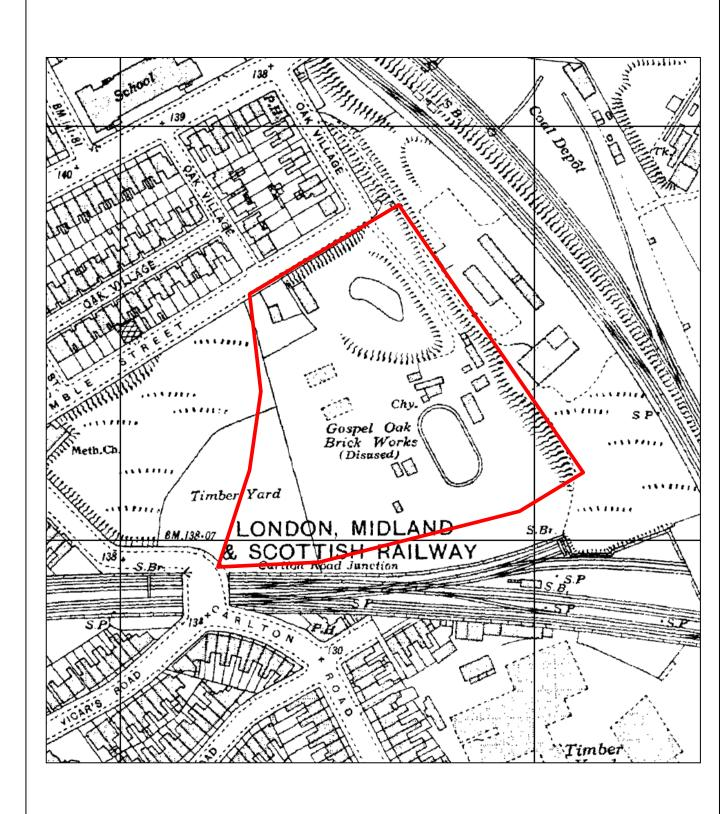
Email: info@1stlinedefence.co.uk Tel: +44 (0)1992 446 974 Client: Ramboll UK Limited

Approximate site boundary

N

Project: Kiln Place, Camden, London

Ref: **OPN1594** Source: Landmark Maps





Essex Road, Hoddeson, Hertfordshire. EN11 0EX

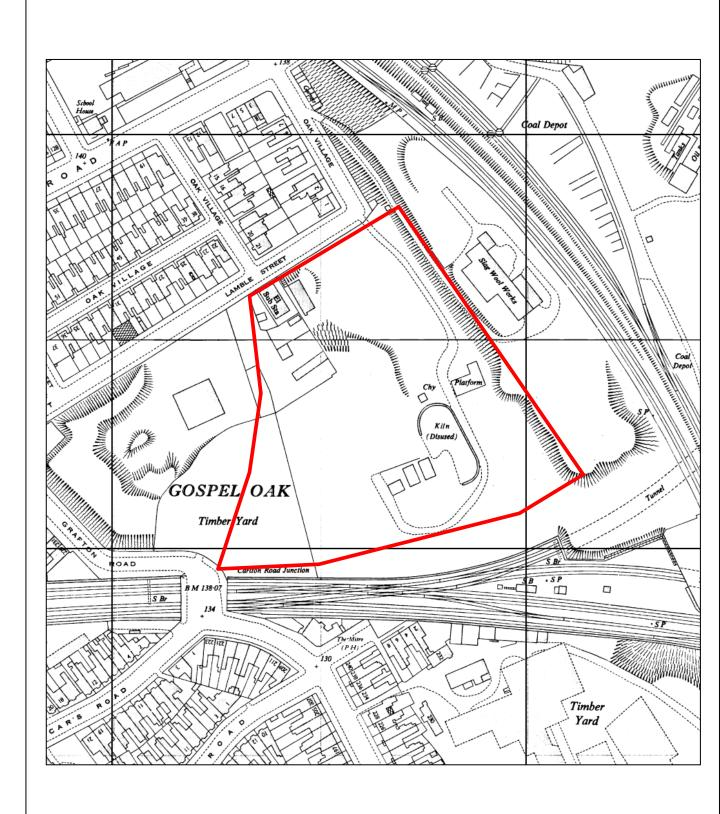
Email: info@1stlinedefence.co.uk

**Ramboll UK Limited** Client:

Approximate site boundary

Project: Kiln Place, Camden, London

Source: Landmark Maps Ref: **OPN1594** 



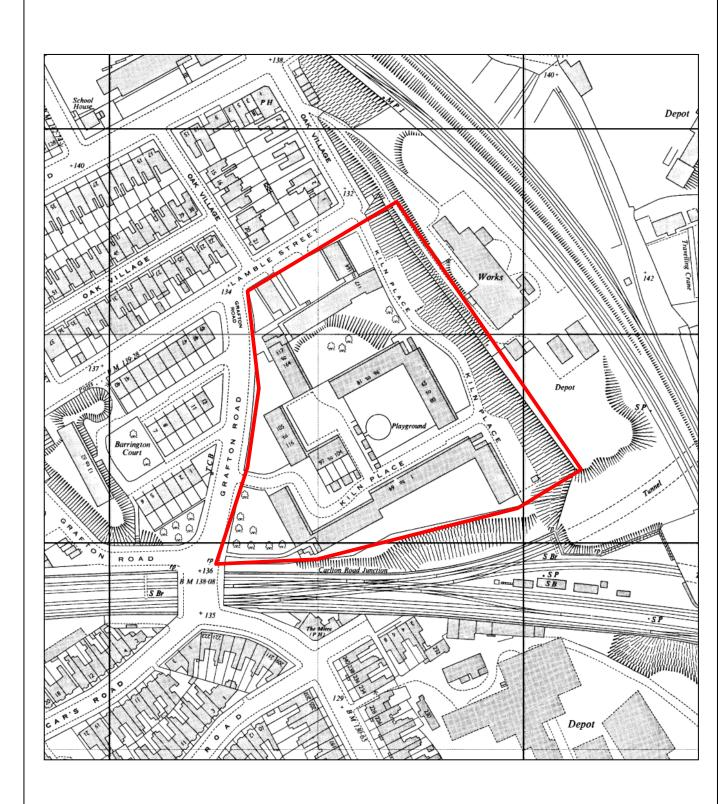


**Ramboll UK Limited** Client:

Approximate site boundary

Project: Kiln Place, Camden, London

Source: Landmark Maps Ref: **OPN1594** 





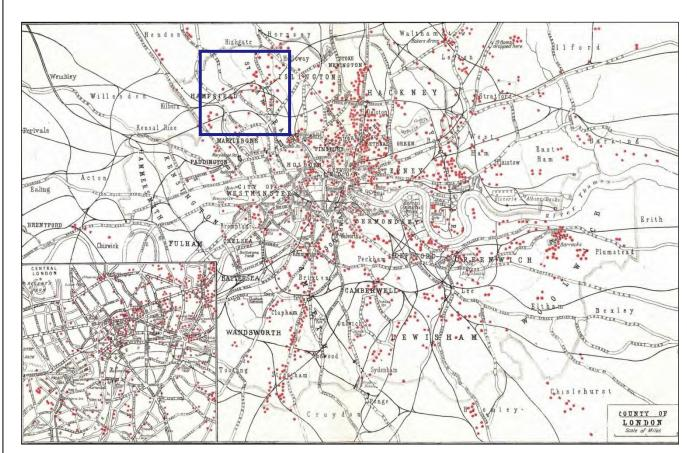
Client: Ramboll UK Limited

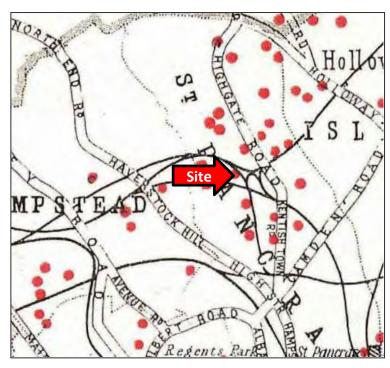
Approximate site boundary

N

Project: Kiln Place, Camden, London

Ref: **OPN1594** Source: Landmark Maps







Examples of 50 and 100kg German WWI bombs



Client: Ramboll UK Limited

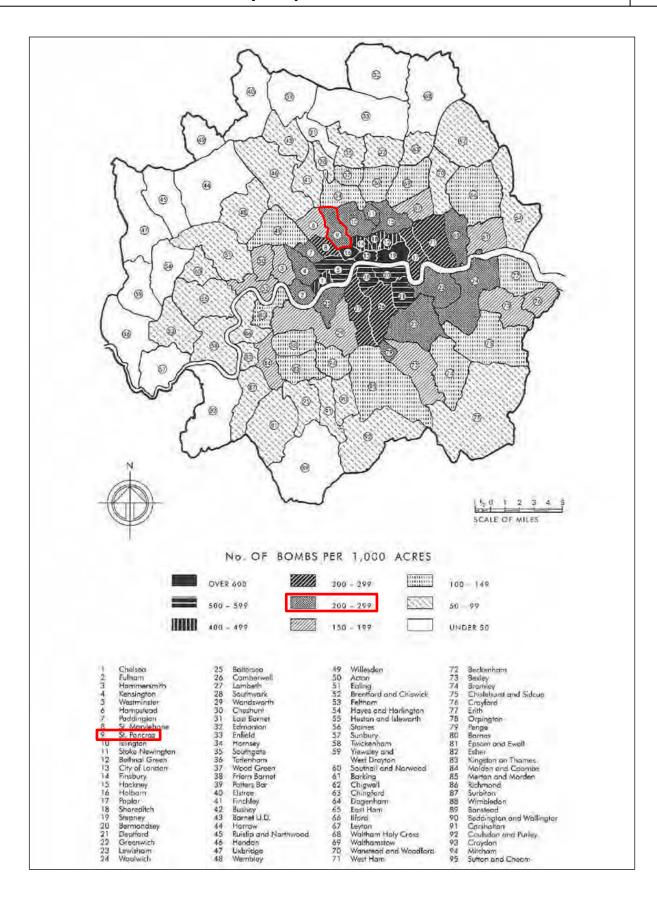
Project: Kiln Place, Camden, London

Ref: **OPN1594** Source: The National Archives, Kew

Essex Road, Hoddeson, Hertfordshire. EN11 0EX Email: info@1stlinedefence.co.uk Tel: +44 (0)1992 446974

\_\_\_\_\_







Fssex Road, Hoddeson,

Hertfordshire. EN11 0EX Email: info@1stlinedefence.co.uk Tel: +44 (0)1992 446 974 Client: **Ramboll UK Limited** 

Project: Kiln Place, Camden, London

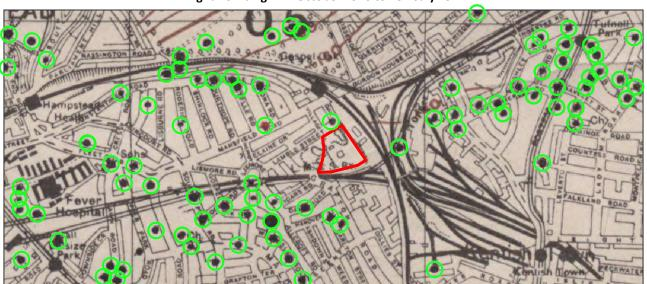
Ref: **OPN1594** Source: The London Metropolitan Archives

G1

## Night Bombing up to 7th October 1940



Night Bombing - 7th October 1940 to 28th July 1941







Essex Road, Hoddeson, Hertfordshire. EN11 0EX

Email: info@1stlinedefence.co.uk Tel: +44 (0)1992 446 974



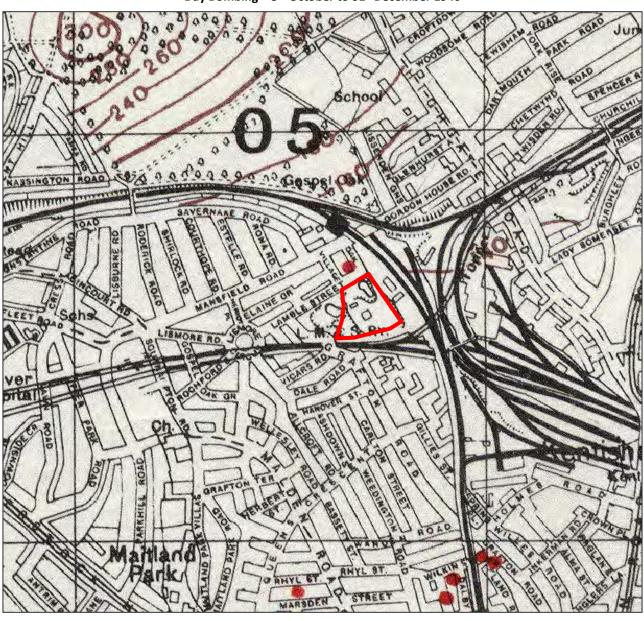
Client: **Ramboll UK Limited**  Approximate site boundary

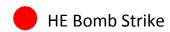
Project: Kiln Place, Camden, London

**OPN1594** Source: The National Archives, Kew Ref:

G2

Day Bombing - 8th October to 31st December 1940







Client: **Ramboll UK Limited**  Approximate site boundary

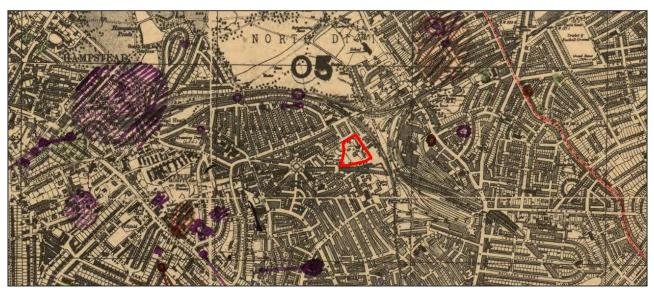
Project: Kiln Place, Camden, London

Source: The National Archives, Kew Ref: **OPN1594** 

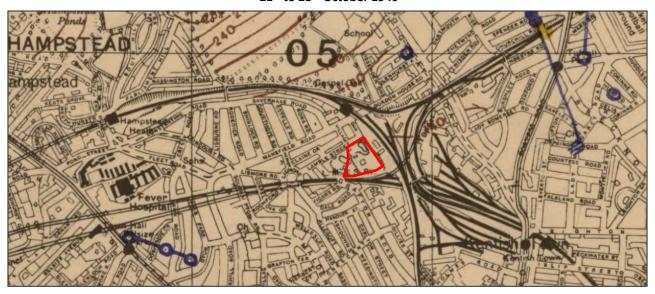
Essex Road, Hoddeson, Hertfordshire. EN11 0EX Email: info@1stlinedefence.co.uk Tel: +44 (0)1992 446 974

H1

7<sup>th</sup> to 14<sup>th</sup> October 1940



21st to 28th October 1940

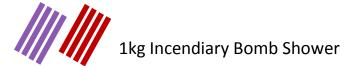






Essex Road, Hoddeson, Hertfordshire. EN11 0EX

Email: info@1stlinedefence.co.uk Tel: +44 (0)1992 446 974





Client: **Ramboll UK Limited**  Approximate site boundary

Project: Kiln Place, Camden, London

**OPN1594** Source: The National Archives, Kew