Appendix 3: Historic Mapping



Figure 1: A mapp of the parish of St Giles's in the Fields, 1720, by Richard Blome (British Library)

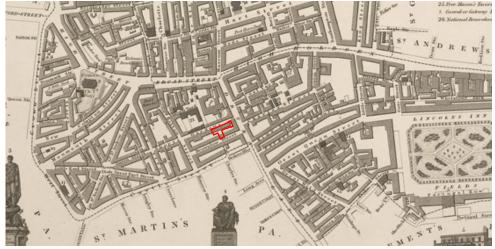


Figure 3: To the most noble John, Duke of Bedford. This plan of the united parishes of St. Giles in the Fields & St. George, Bloomsbury, 1824, by James Wyld (British Library)

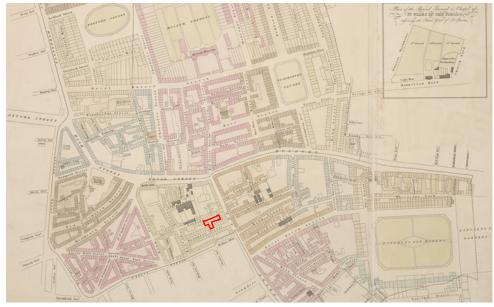


Figure 2: Plan of the parishes or division of St. Giles in the Fields and St. George, Bloomsbury, 1815 by Nathaniel Rogers Hewitt (British Library)

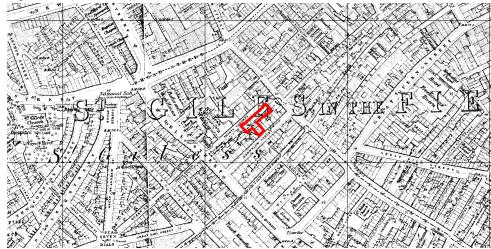


Figure 4: OS Map of 1875-1878, 1:2,500