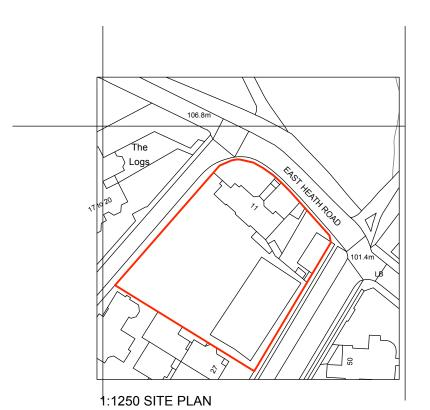
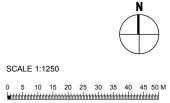


1:500 BLOCK PLAN

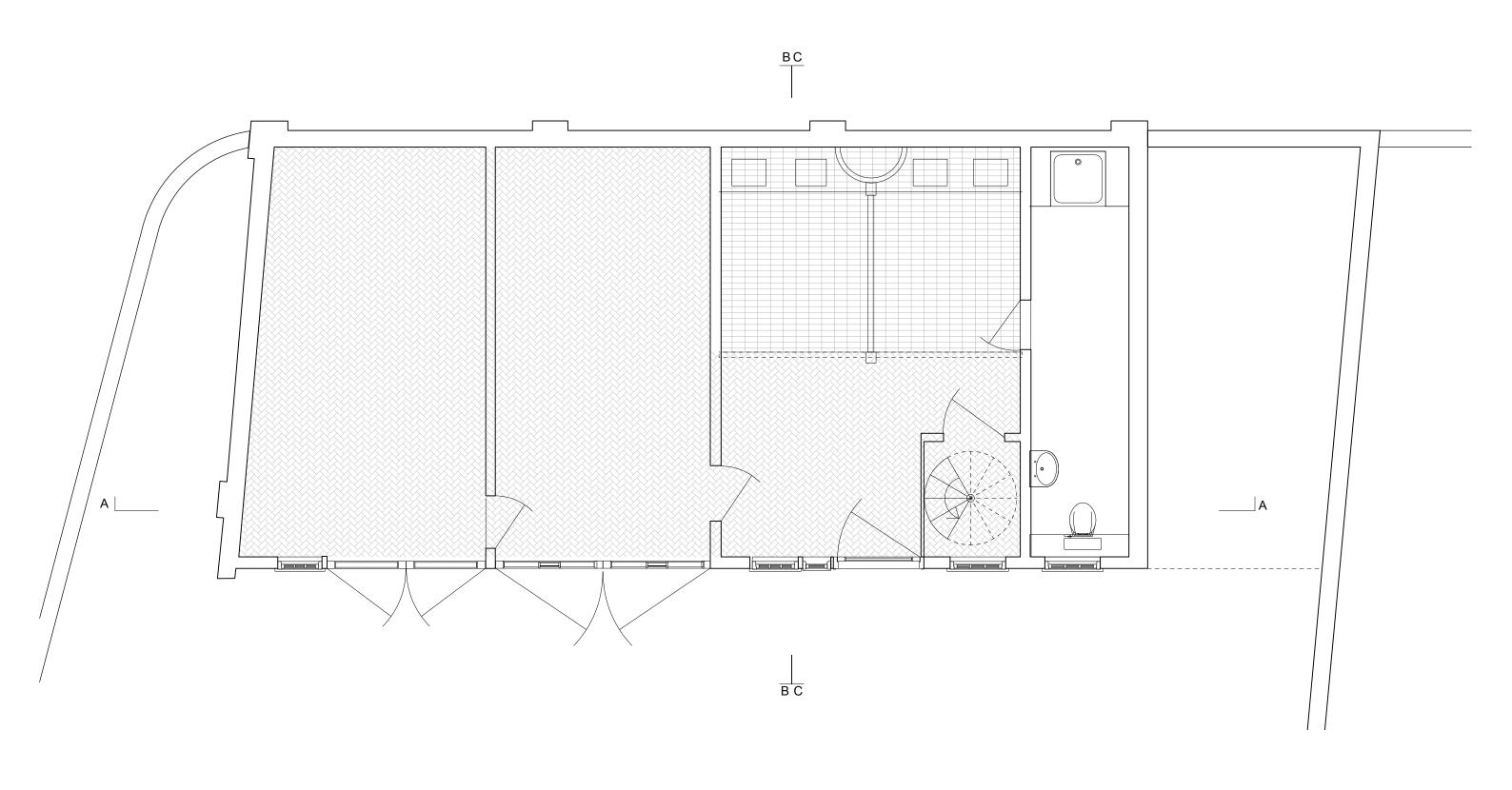




Foley Stables House, East Heath Road, NW3 1DA PLANNING

Site Location
Location Plan and Block Plan

February 2017 1701/ **100** Rev -

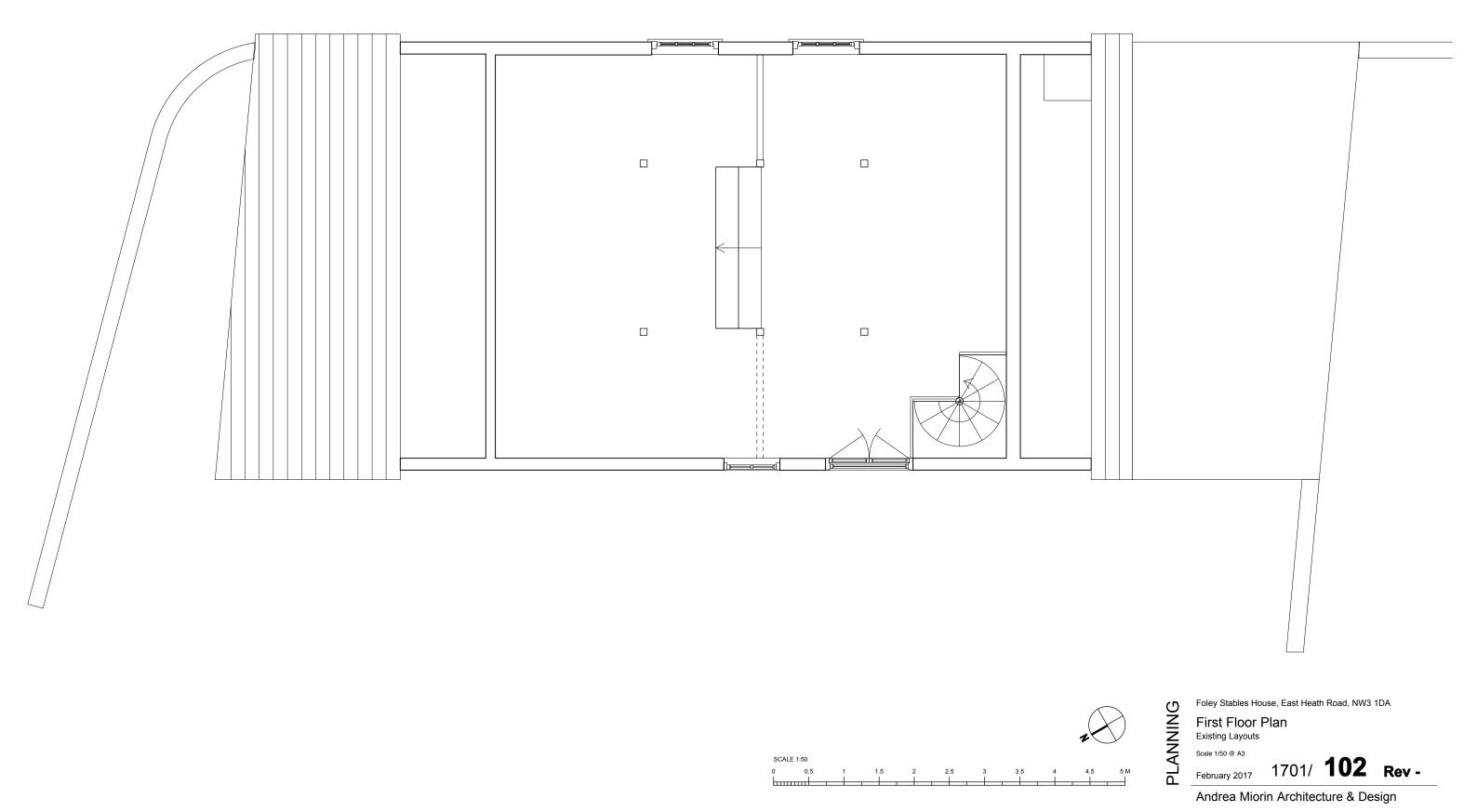


Foley Stables House, East Heath Road, NW3 1DA

Foley Stables House, East Head
Ground Floor Plan
Existing Layouts
Scale 1/50 @ A3
February 2017

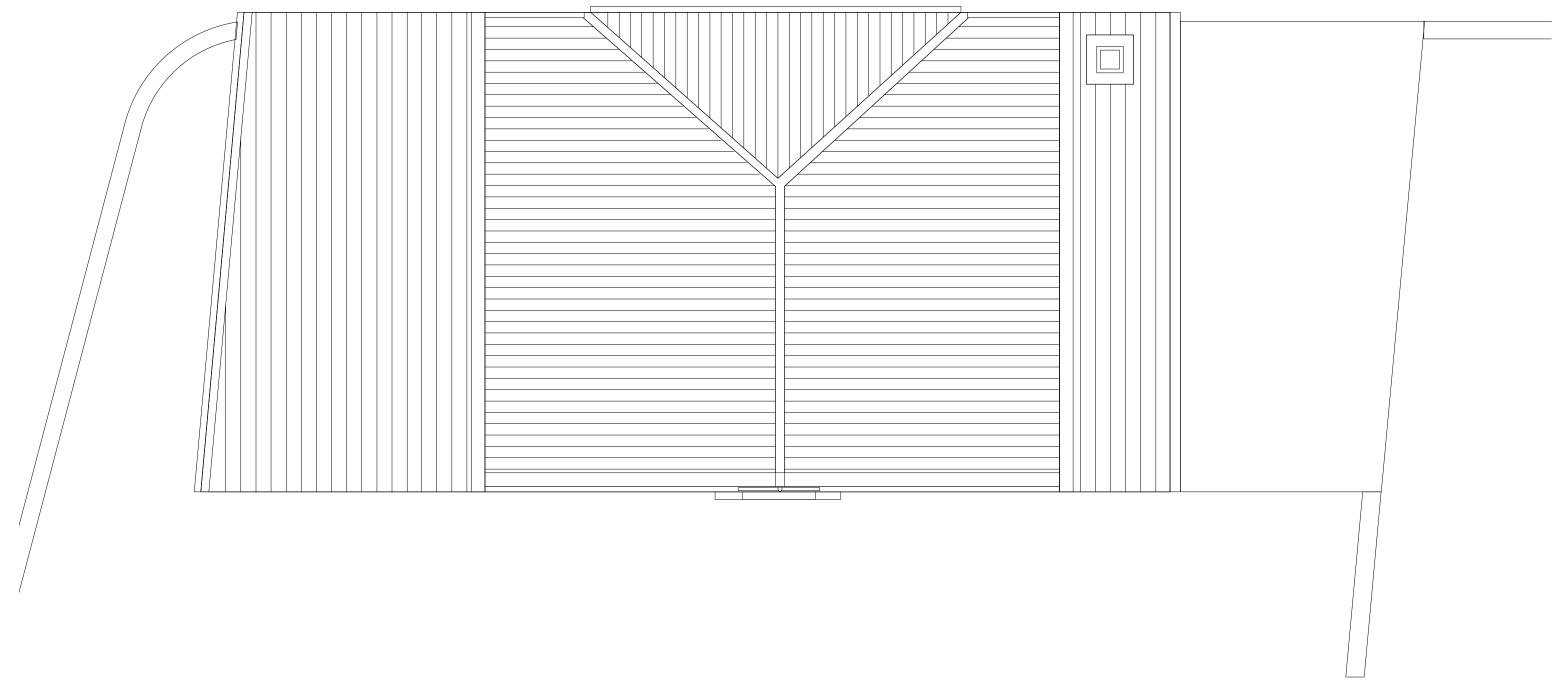
Andrea Miorin Arch

February 2017 1701/ **101** Rev -



Foley Stables House, East Heath Road, NW3 1DA

February 2017 1701/ **102** Rev -

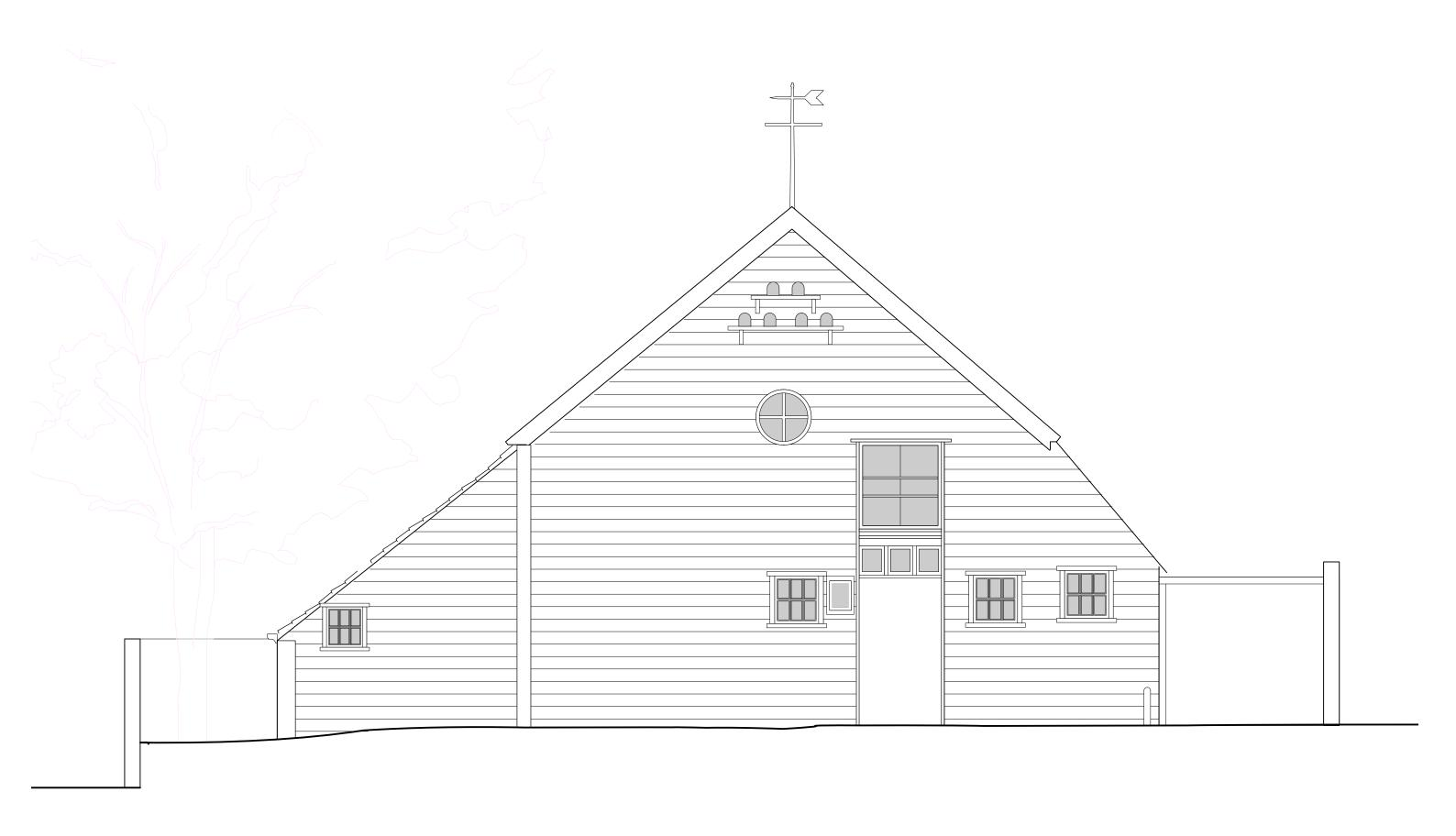


SCALE 1:50 0 0.5

Foley Stables Houndary
Roof Plan
Existing Layouts
Scale 1/50 @ A3
February 2017

Foley Stables House, East Heath Road, NW3 1DA

February 2017 1701/ **103** Rev -



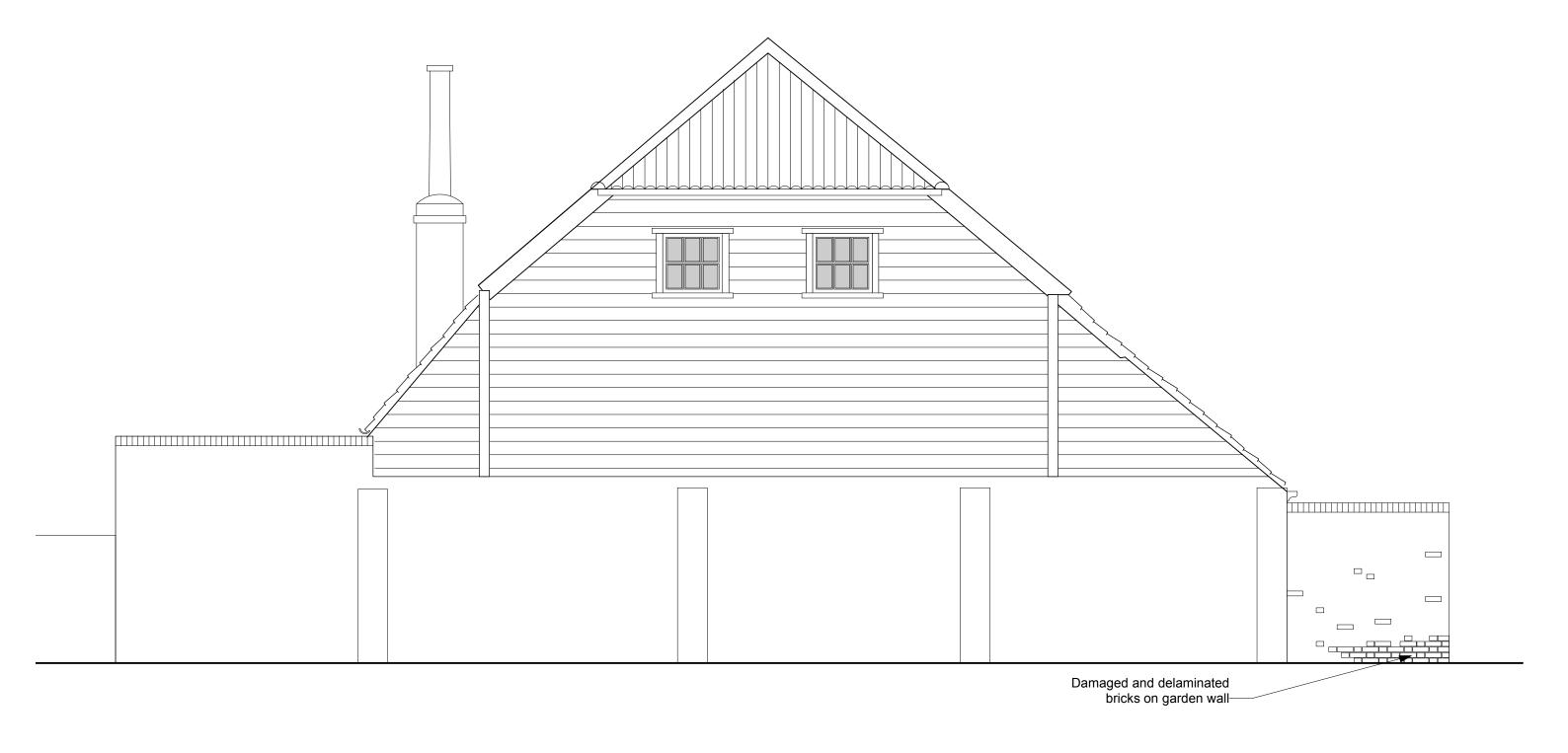
SCALE 1:50 0 0.5

Foley Stables House, East Heath Road, NW3 1DA PLANNING

Front Elevation
Existing North-West Elevation

Scale 1/50 @ A3

February 2017 1701/ 110 Rev -

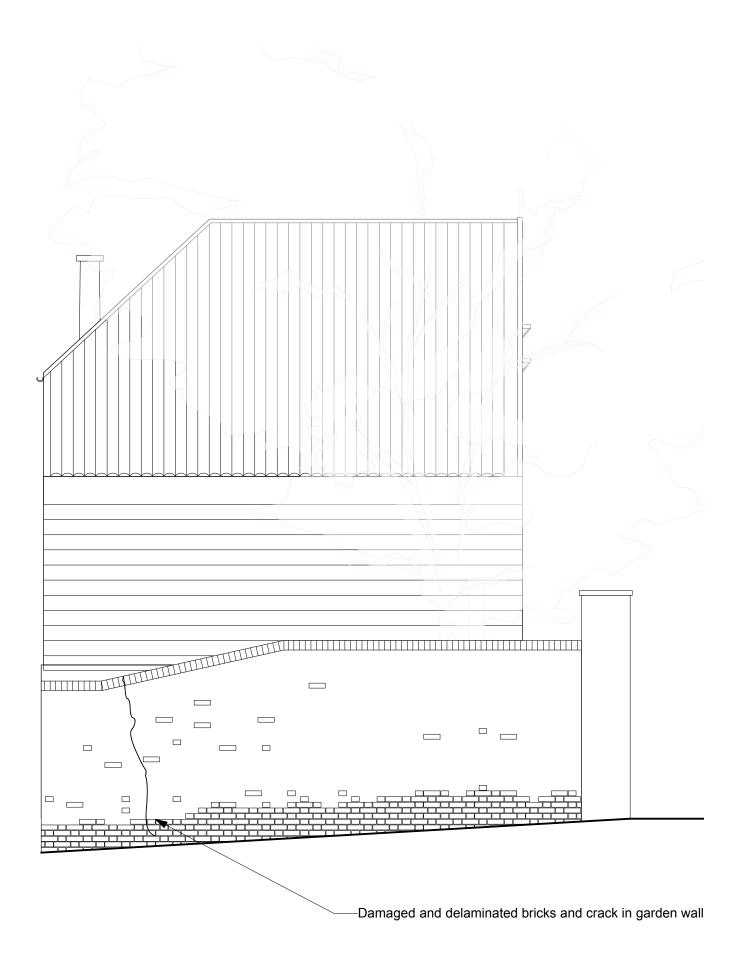


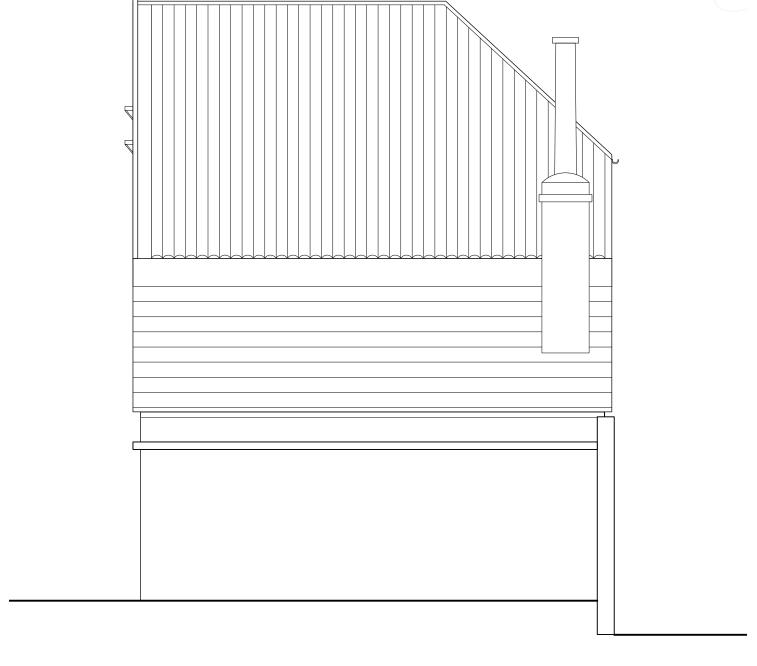
PLANNING Scale 1/50 @ A3

Foley Stables House, East Heath Road, NW3 1DA

Rear Elevation
Existing South-East Elevation

February 2017 1701/ 111 Rev -





Foley Stables House, East Heath Road, NW3 1DA PLANNING

Side Elevations
Existing Elevations

Scale 1/50 @ A3

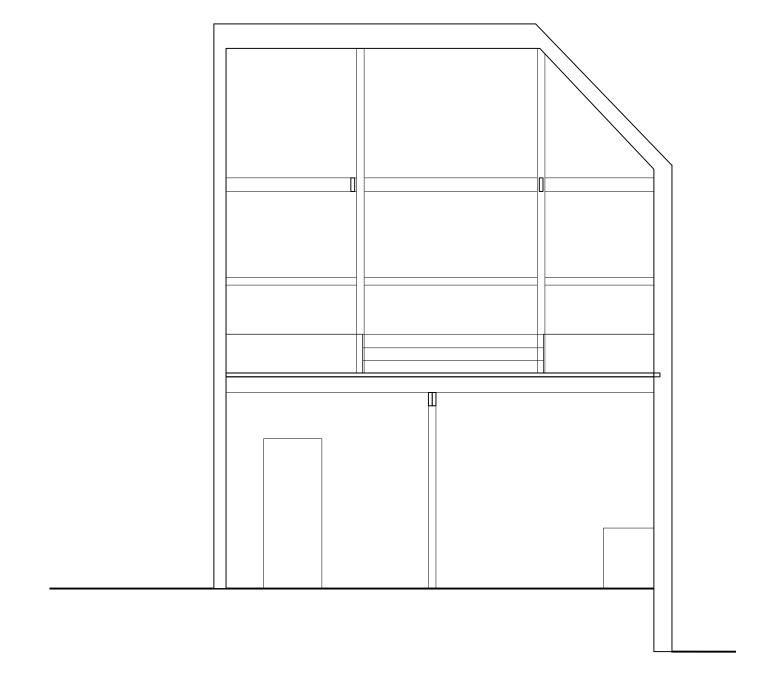
February 2017 1701/ 112 Rev -



Foley Stables House, East Heath Road, NW3 1DA

PLANNING Section AA
Existing Sections

Scale 1/50 @ A3 February 2017 1701/ 115 Rev -

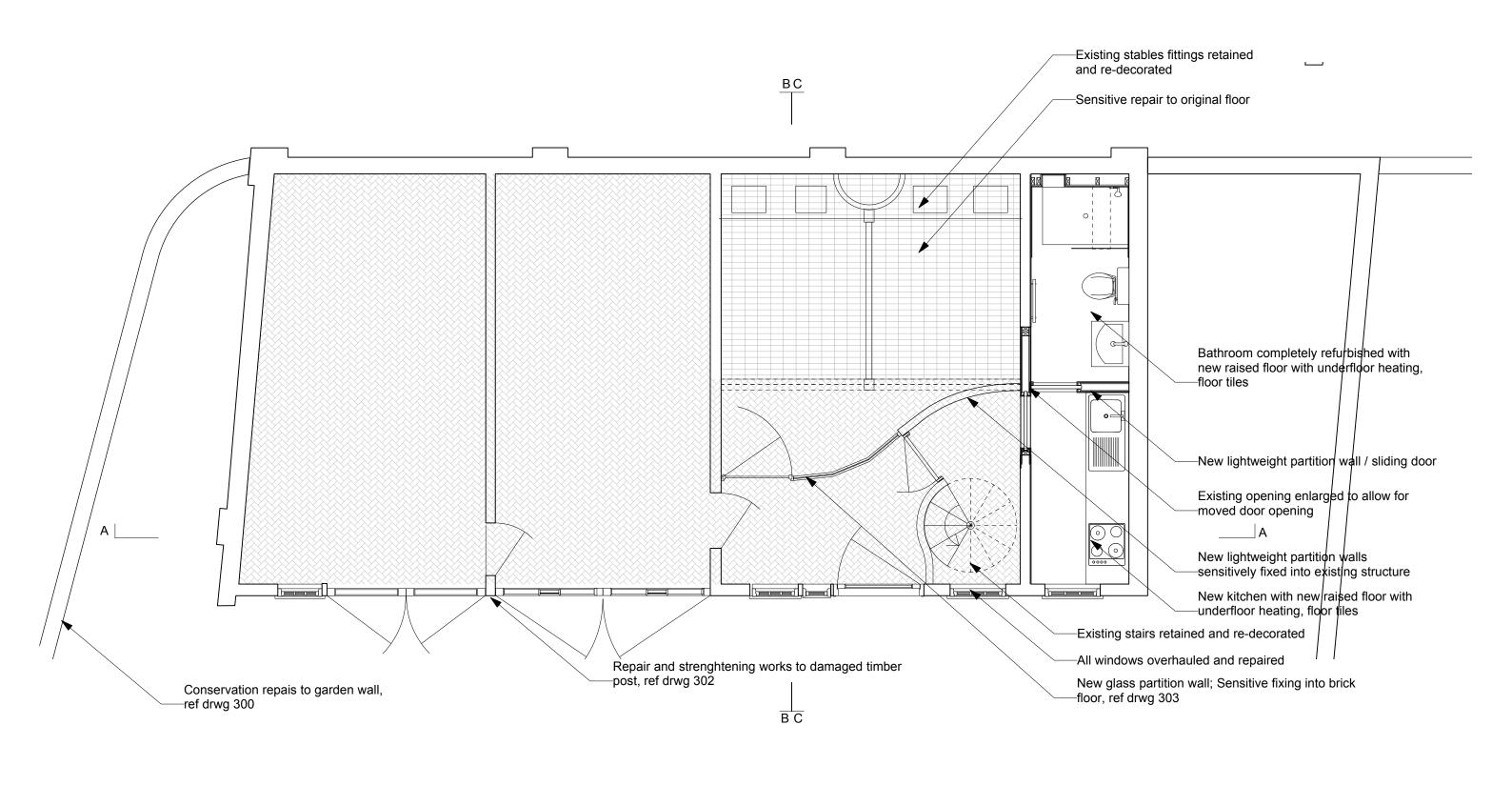


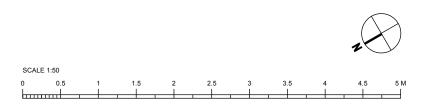
Foley Stables House, East Heath Road, NW3 1DA

Section BB
Existing Sections

Scale 1/50 @ A3
February 2017

1701/ 116
Re February 2017 1701/ 116 Rev -



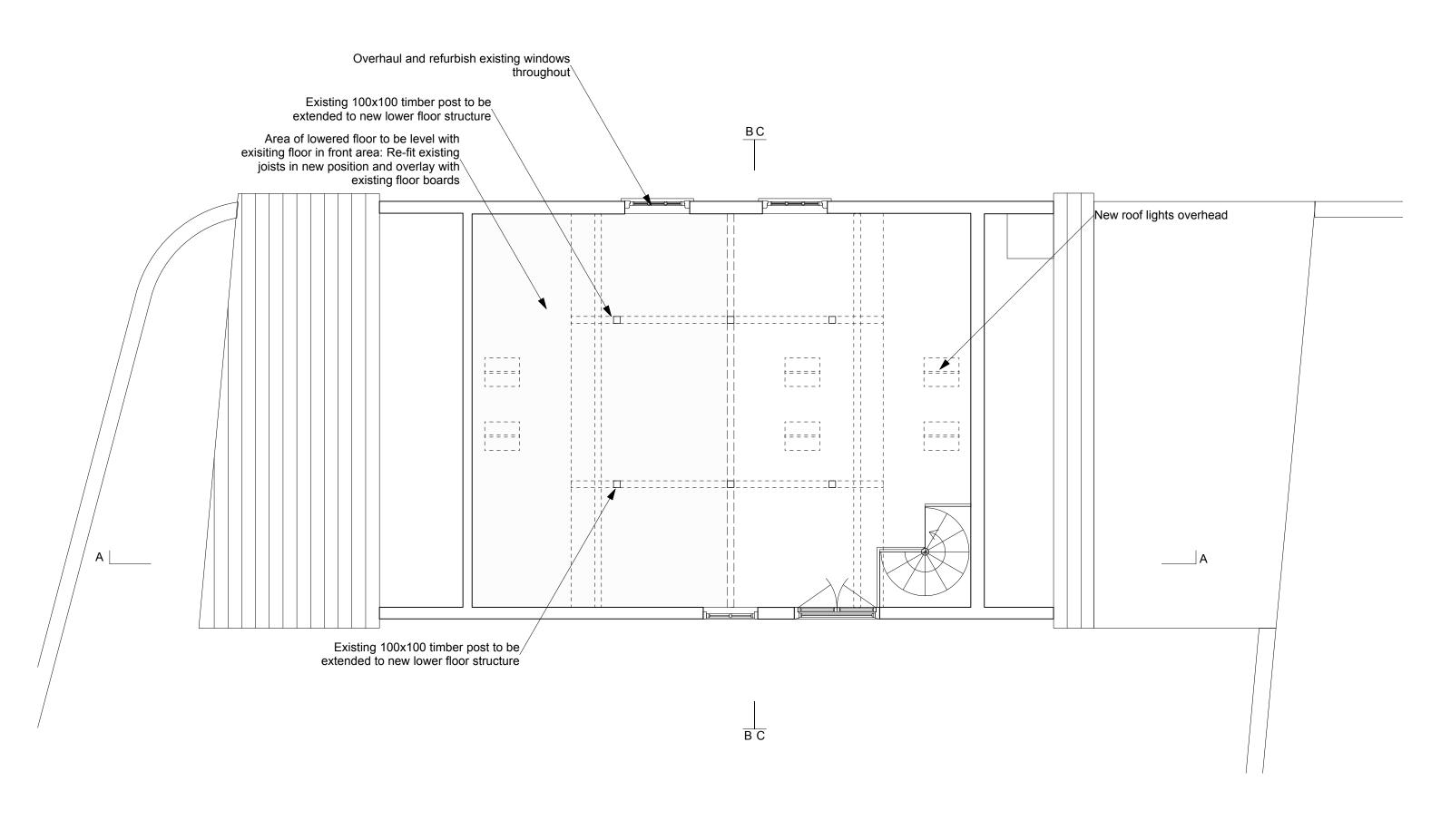


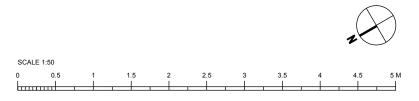
Foley Stables House, East Heath Road, NW3 1DA

Ground Floor Plan
Proposed Layouts

Scale 1/50 @ A3

February 2017 1701/ **201** Re



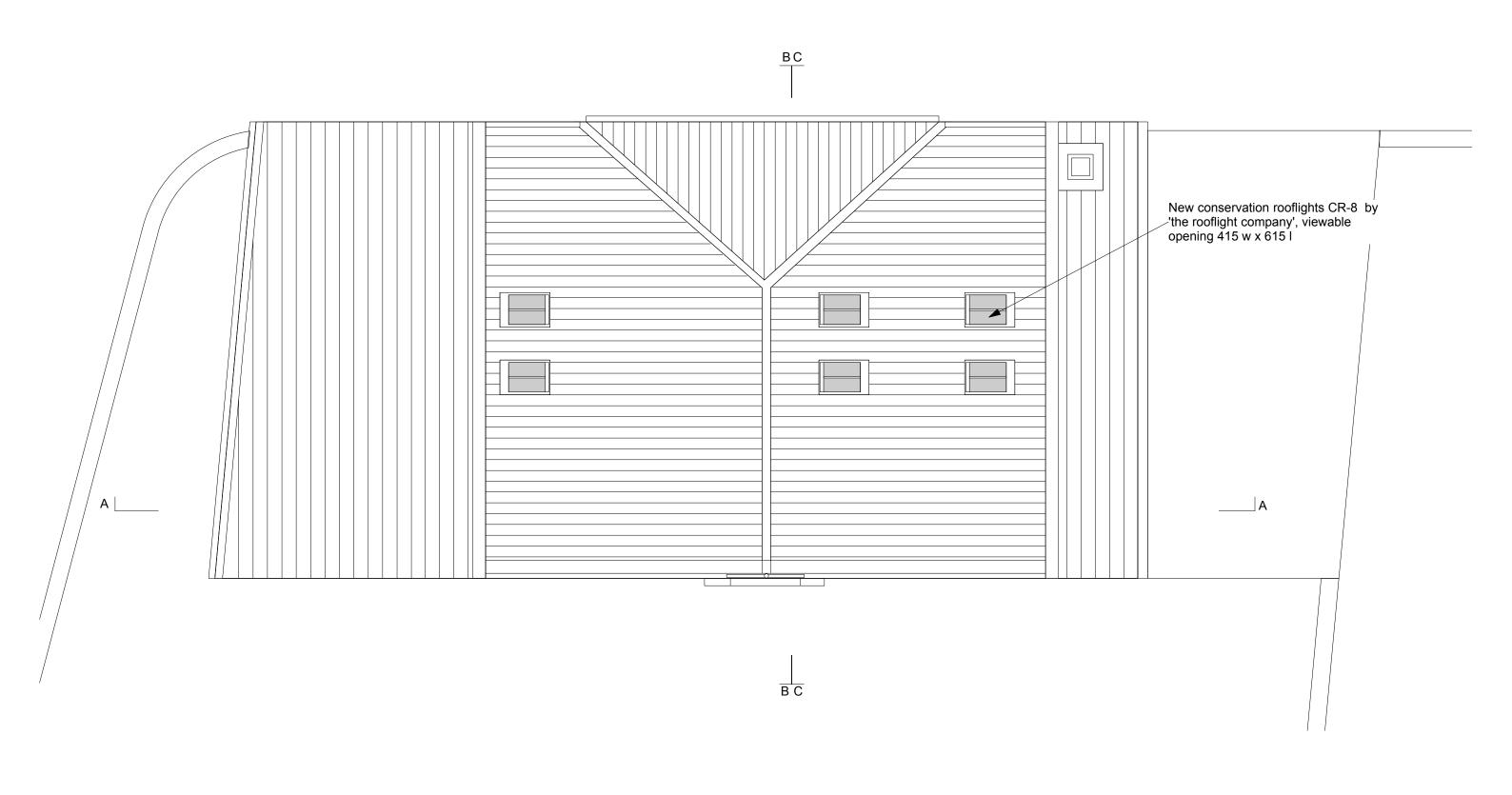


Foley Stables House, East Heath Road, NW3 1DA

First Floor Plan
Proposed Layouts

Scale 1/50 @ A3

February 2017 1701/ **202** Rev -





Foley Stables House, East Heath Road, NW3 1DA

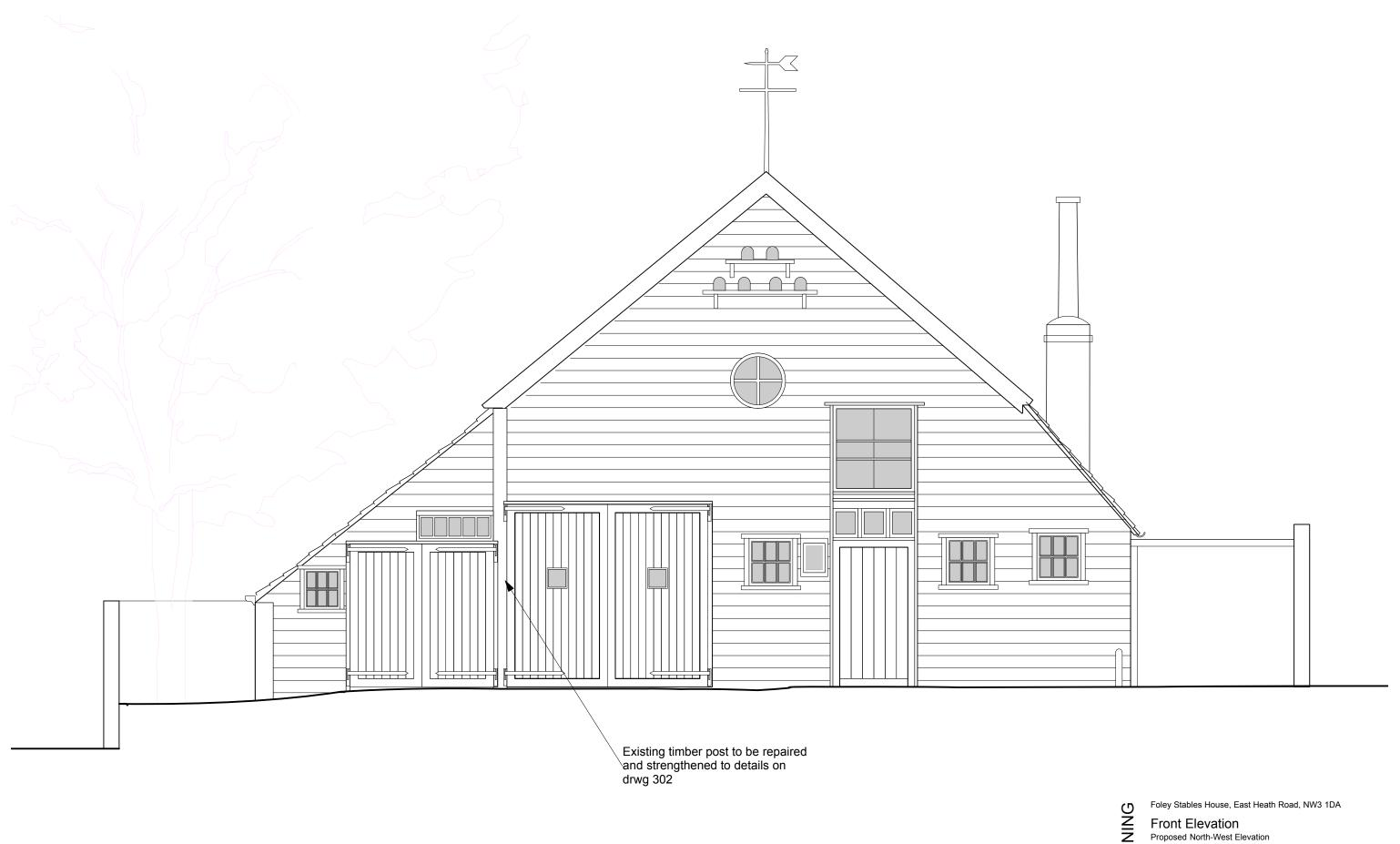
Roof Plan
Proposed Layouts

Scale 1/50 @ A3

February 2017

1701/ 203 Ref

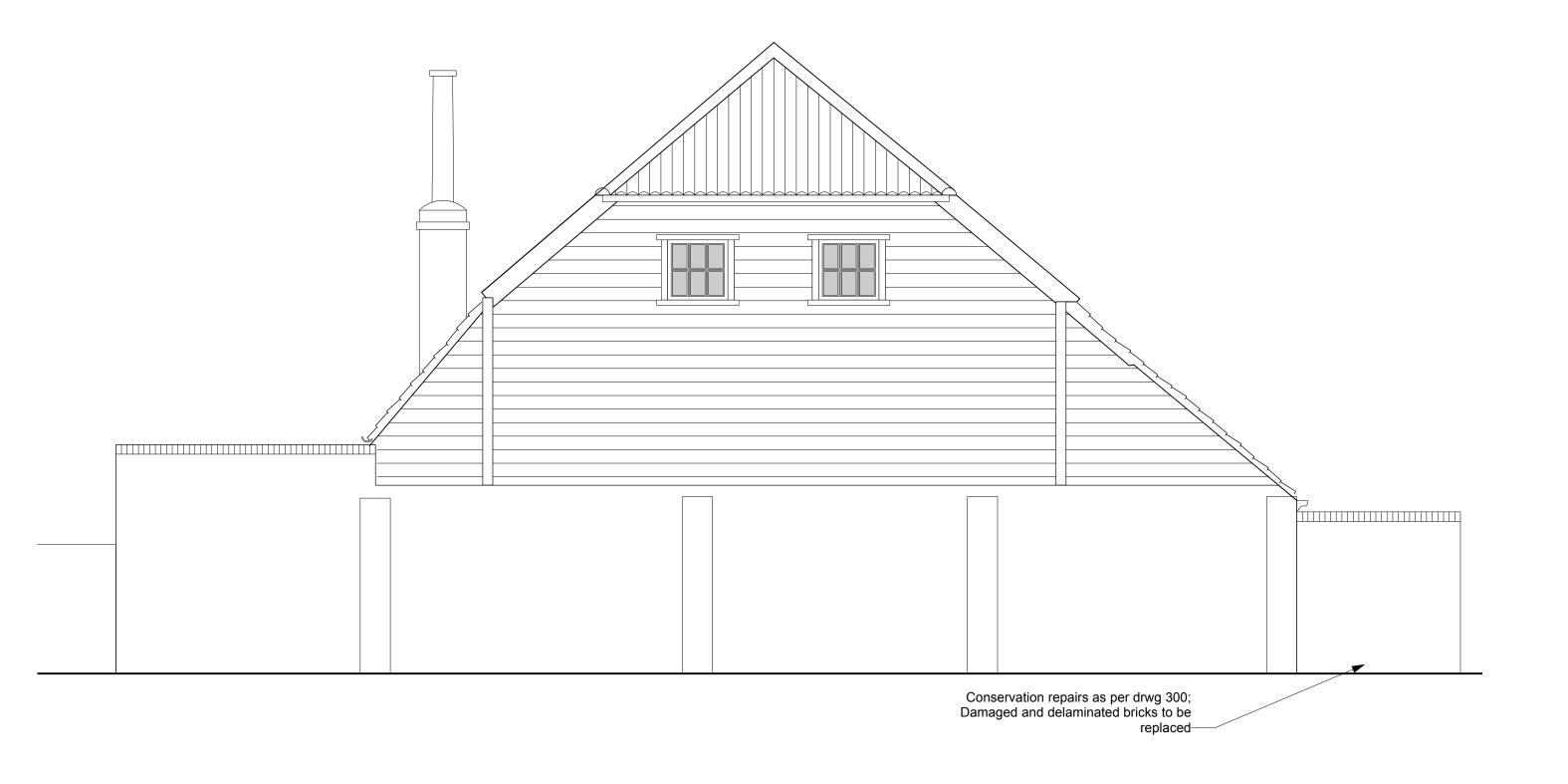
February 2017 1701/ **203** Rev -



PLANNING

Scale 1/50 @ A3

February 2017 1701/ **210** Rev -

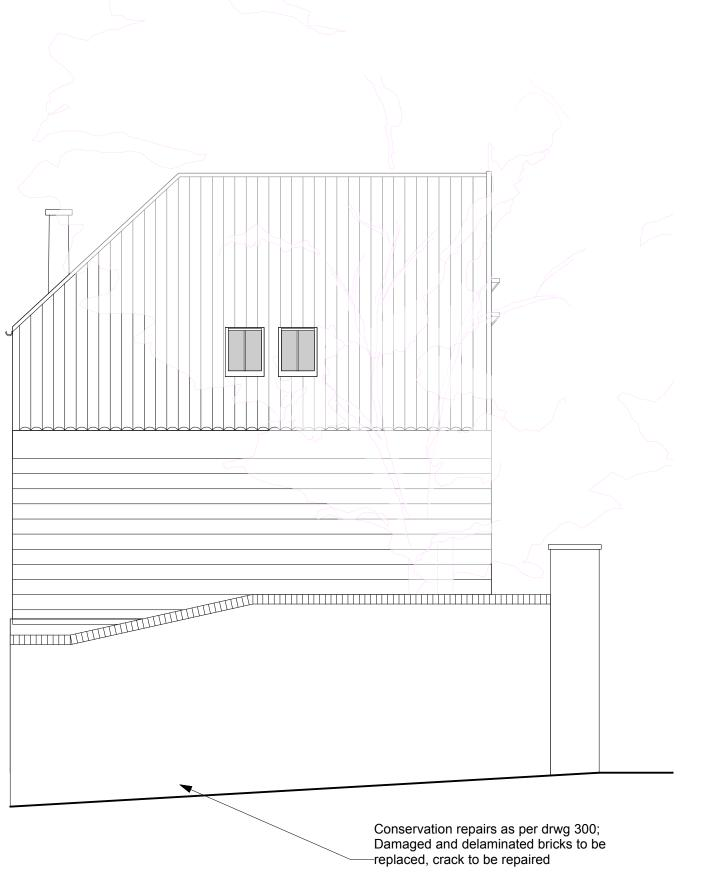


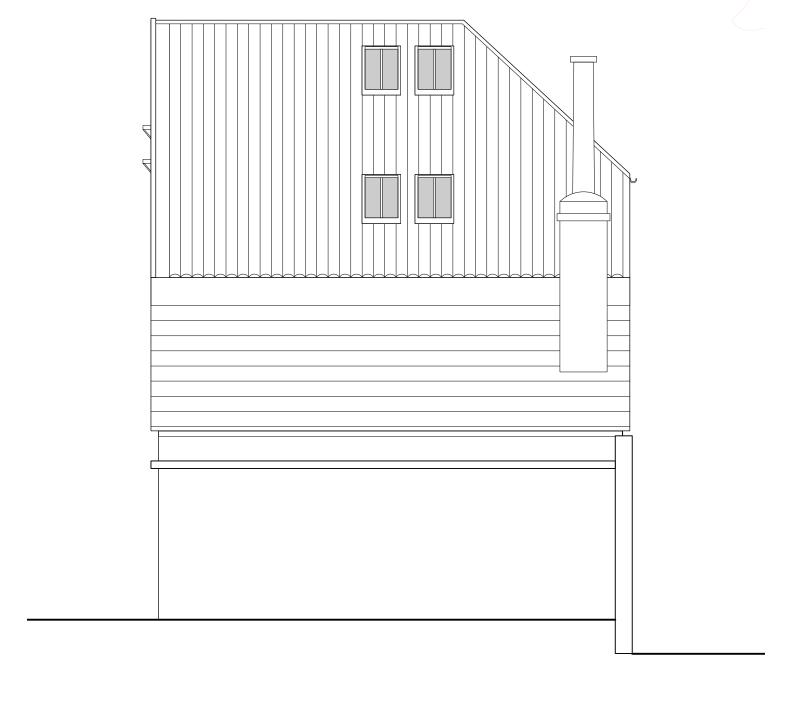
Foley Stables House, East Heath Road, NW3 1DA PLANNING

Rear Elevation
Proposed South-East Elevation

Scale 1/50 @ A3

February 2017 1701/ **211** Rev -



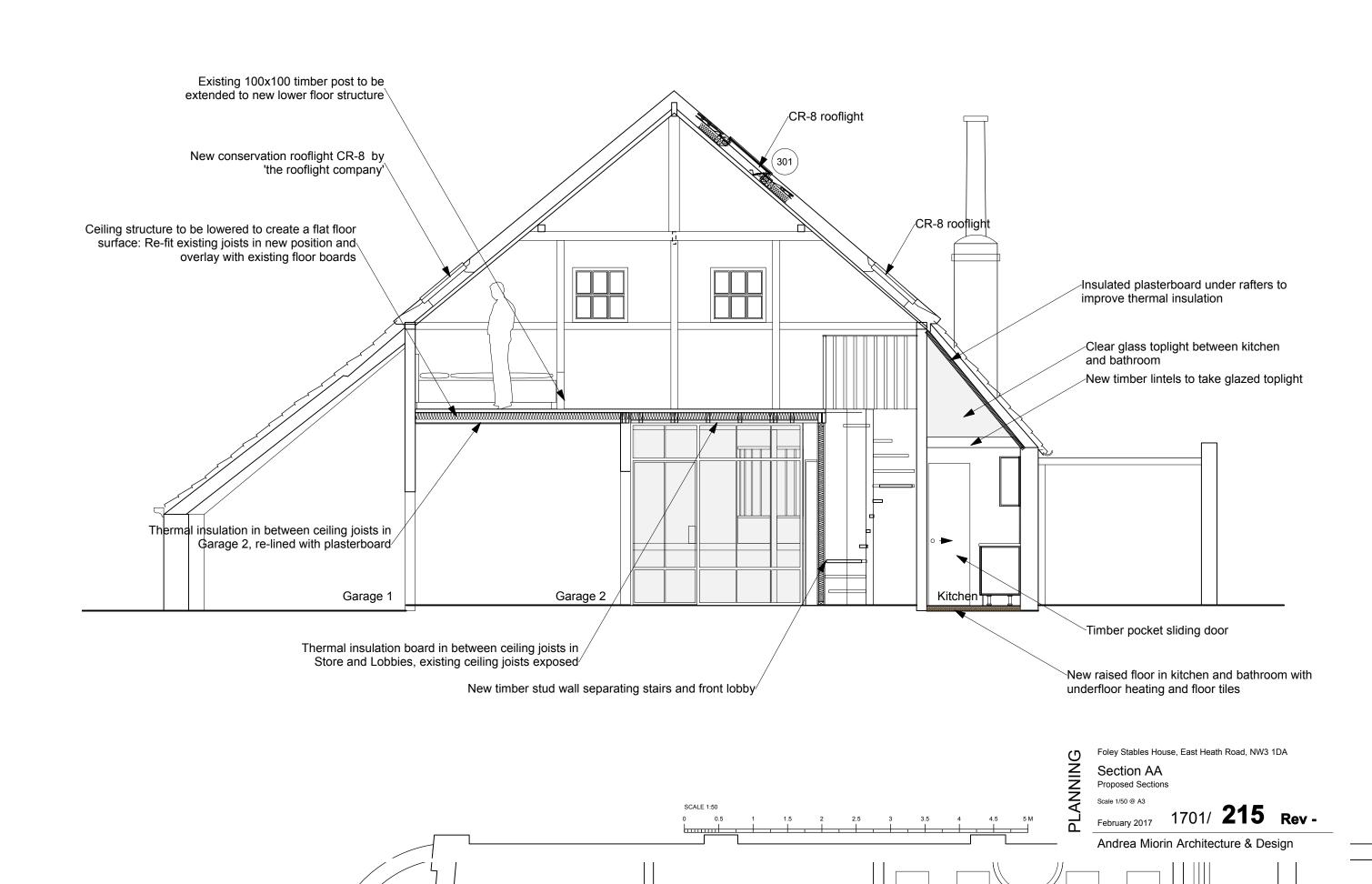


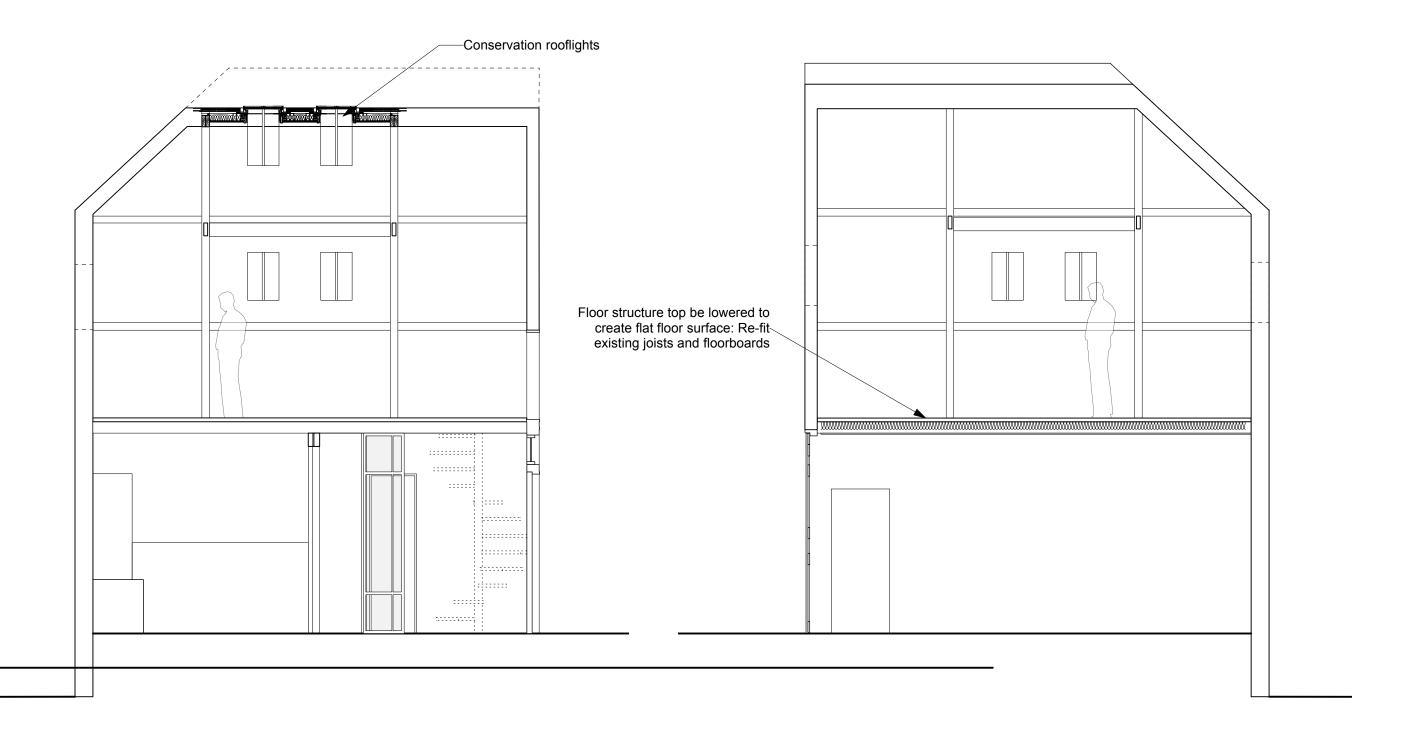
Foley Stables House, East Heath Road, NW3 1DA PLANNING

Side Elevations
Proposed Elevations

Scale 1/50 @ A3

February 2017 1701/ **212** Rev -





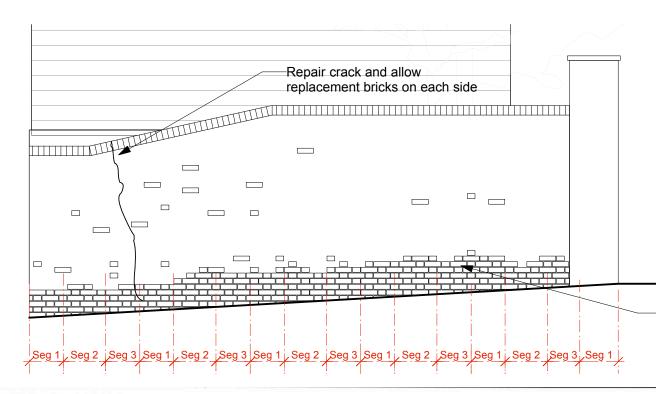
PLANNING

Foley Stables House, East Heath Road, NW3 1DA

Section BB Proposed Sections


Scale 1/50 @ A3

February 2017 1701/ **216** Rev -



Damaged and delaminated bricks to be replaced in 'underpinning' sections as per written spec





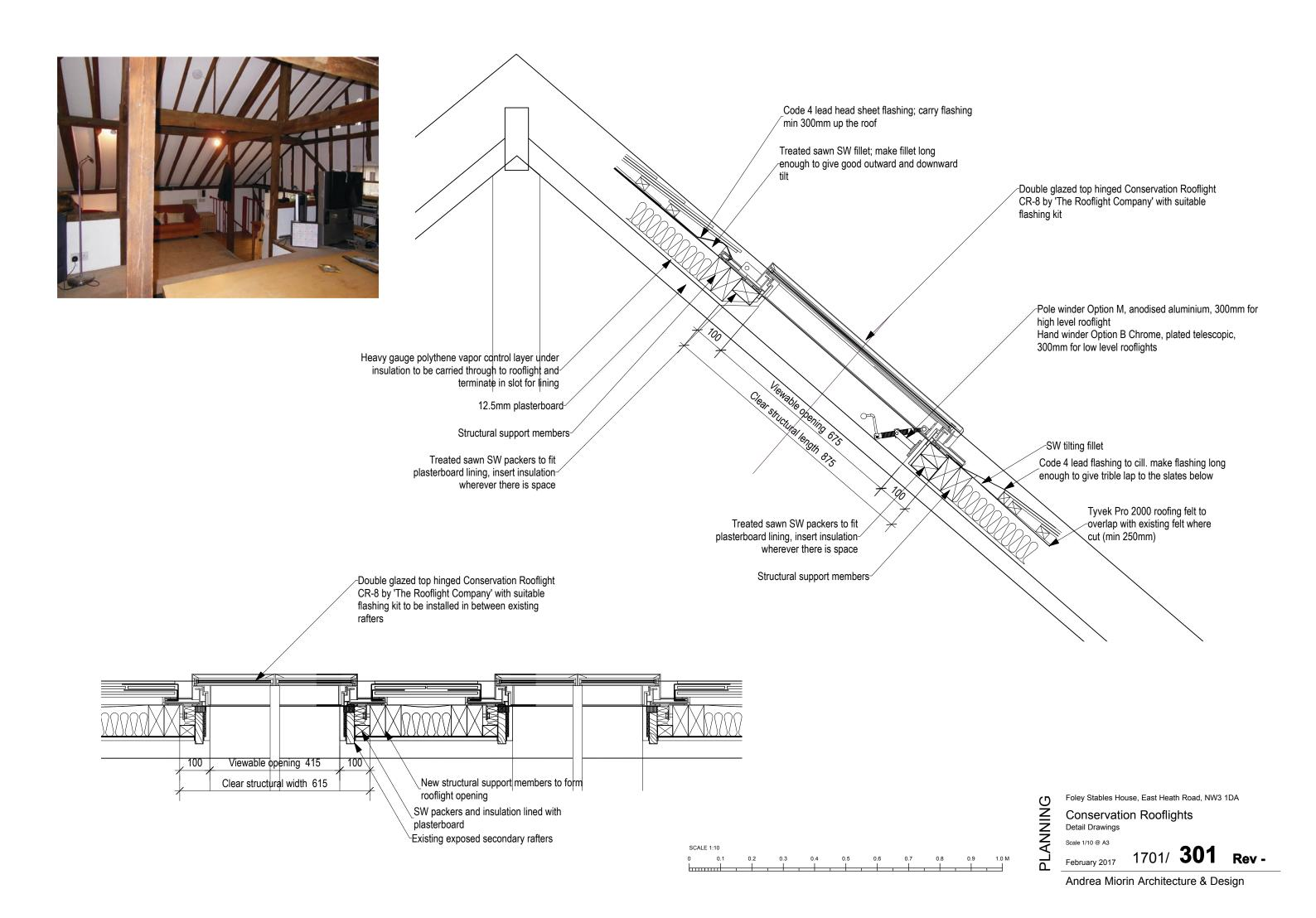
Foley Stables House, East Heath Road, NW3 1DA

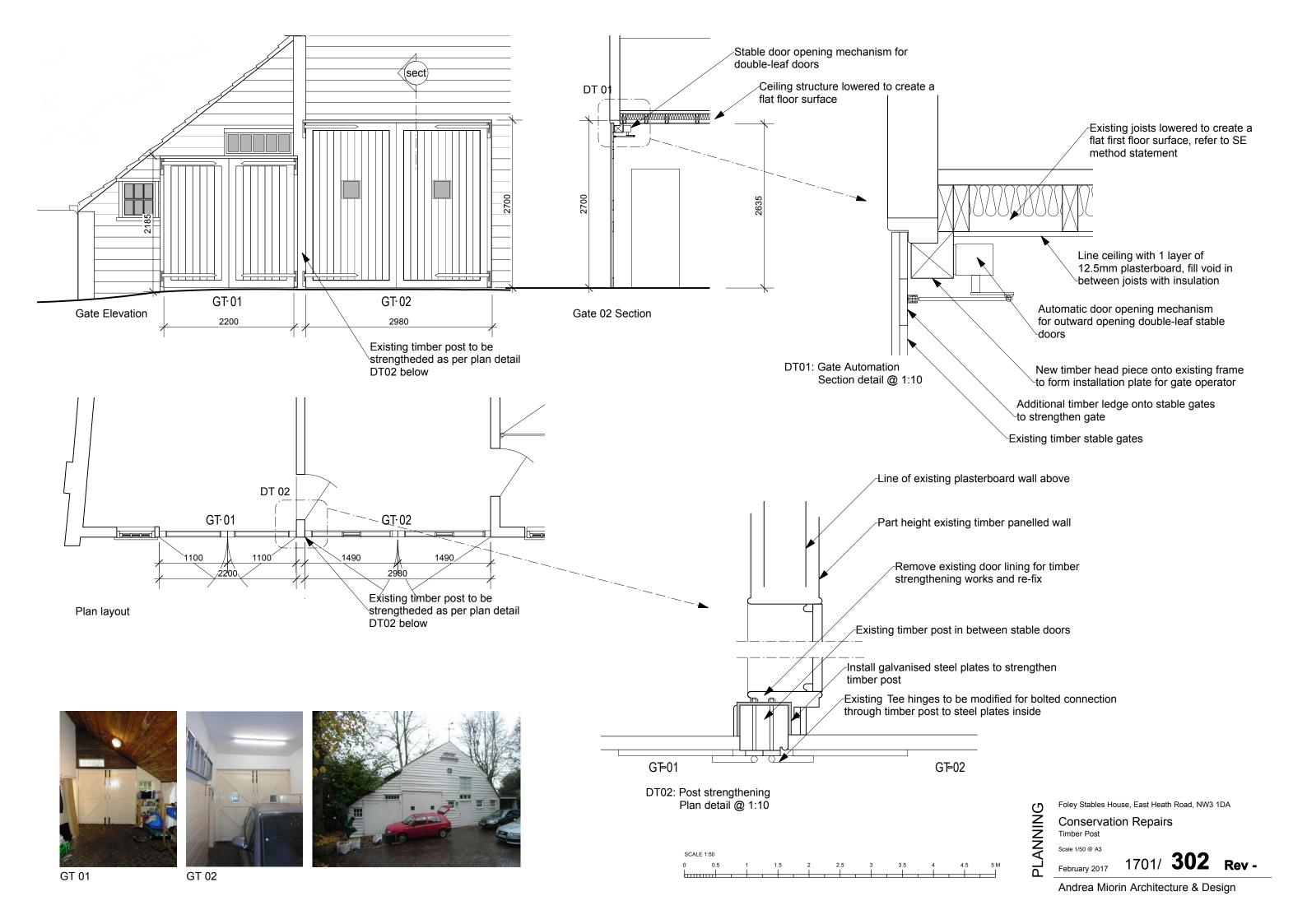
Conservation Repairs Garden wall

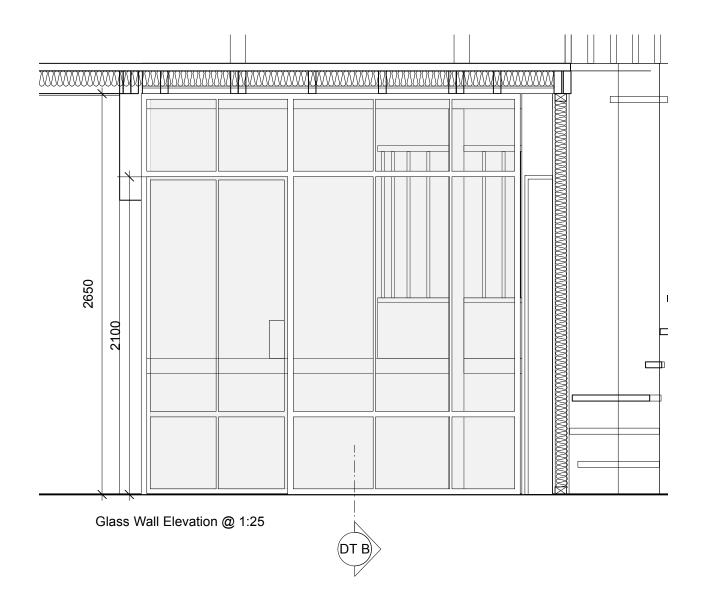
Scale 1/50 @ A3

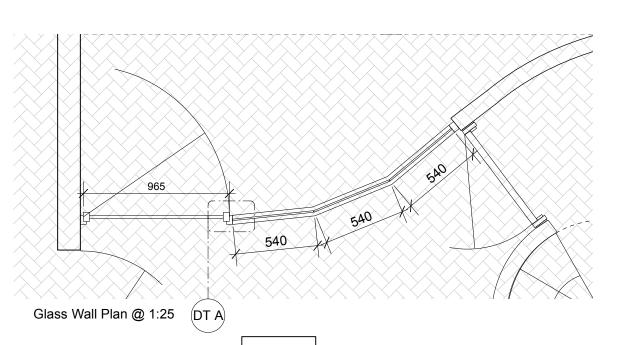
PLANNING

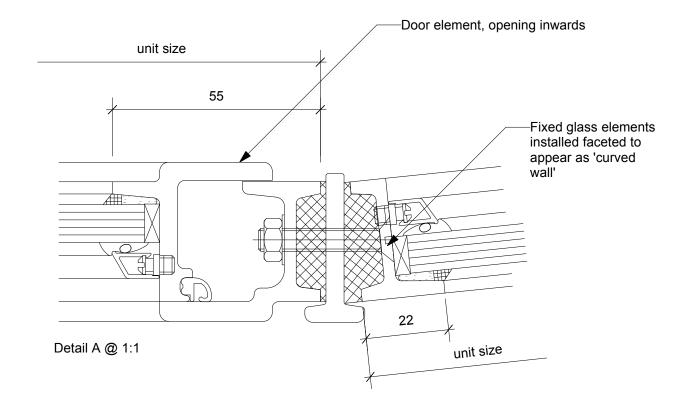
February 2017 1701/ **300**

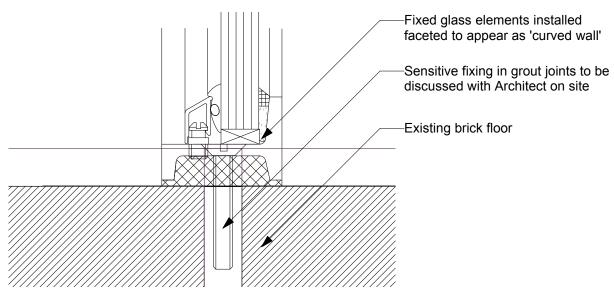












Detail B @ 1:1

Foley Stables House, East Heath Road, NW3 1DA -ANNING Conservation Glass Wall

Detail Drawings

SCALE 1:25

Scale 1/50 @ A3

1701/ **303** Rev -

1.75 2.0 2.25