




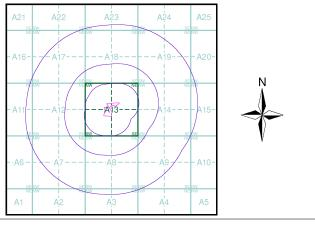
Ordnance Survey Plan Published 1991 - 1996 Source map scale - 1:10,000

The historical maps shown were reproduced from maps predominantly held at the scale adopted for England, Wales and Scotland in the 1840's. In 1854 the 1:2,500 scale was adopted for mapping urban areas; these maps were used to update the 1:10,560 maps. The published date given therefore is often some years later than the surveyed date. Before 1938, all OS maps were based on the Cassini Projection, with independent surveys of a single county or group of counties, giving rise to significant inaccuracies in outlying areas. In the late 1940's, a Provisional Edition was produced, which updated the 1:10,560 mapping from a number of sources. The maps appear unfinished - with all military camps and other strategic sites removed. These maps were initially overprinted with the National Grid. In 1970, the first 1:10,000 maps were produced using the Transverse Mercator Projection. The revision process continued until recently, with new editions appearing every 10 years or so for urban areas.

Map Name(s) and Date(s)



Historical Map - Slice A



Order Details

Order Number: 38669898_1_1 Customer Ref: 12-0083 Bacton National Grid Reference: 528120, 185290

Slice:

Site Area (Ha): Search Buffer (m):

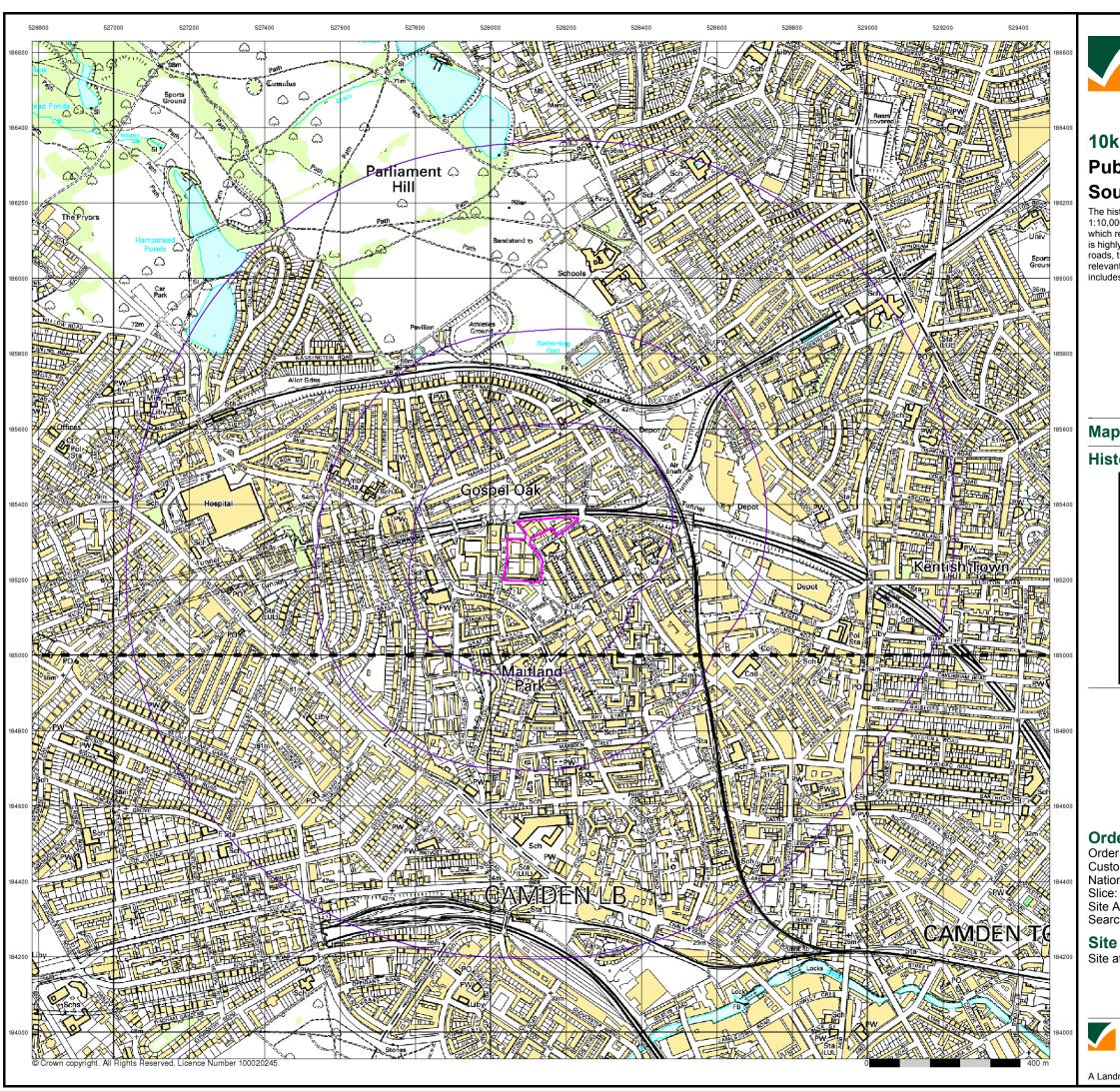
Site Details

Site at 528080, 185250



0844 844 9952

A Landmark Information Group Service v47.0 23-Apr-2012 Page 16 of 18



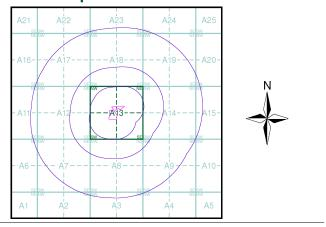


10k Raster Mapping Published 2006 Source map scale - 1:10,000

The historical maps shown were produced from the Ordnance Survey's 1:10,000 colour raster mapping. These maps are derived from Landplan which replaced the old 1:10,000 maps originally published in 1970. The data is highly detailed showing buildings, fences and field boundaries as well as all roads, tracks and paths. Road names are also included together with the relevant road number and classification. Boundary information depiction includes county, unitary authority, district, civil parish and constituency.

Map Name(s) and Date(s)

Historical Map - Slice A



Order Details

Order Number: 38669898_1_1 Customer Ref: 12-0083 Bacton National Grid Reference: 528120, 185290

Site Area (Ha): Search Buffer (m):

Site Details

Site at 528080, 185250



0844 844 9952 0844 844 9951

A Landmark Information Group Service v47.0 23-Apr-2012 Page 17 of 18