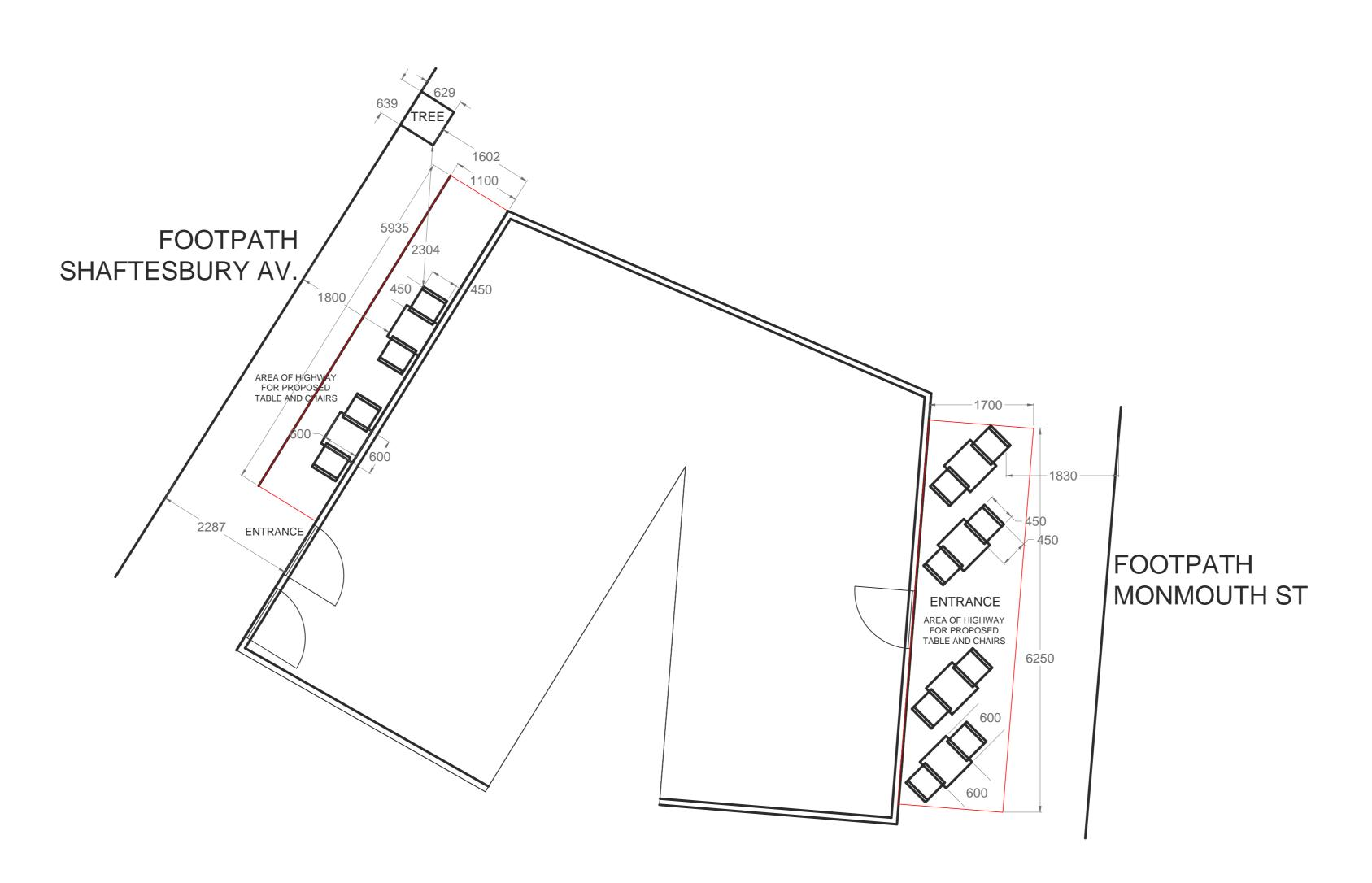


EXISTING GROUND FLOOR PLAN

SCALE 1:50 @ A0 1m 2 3 4 5

scale FOR PLANNING PURPOSES



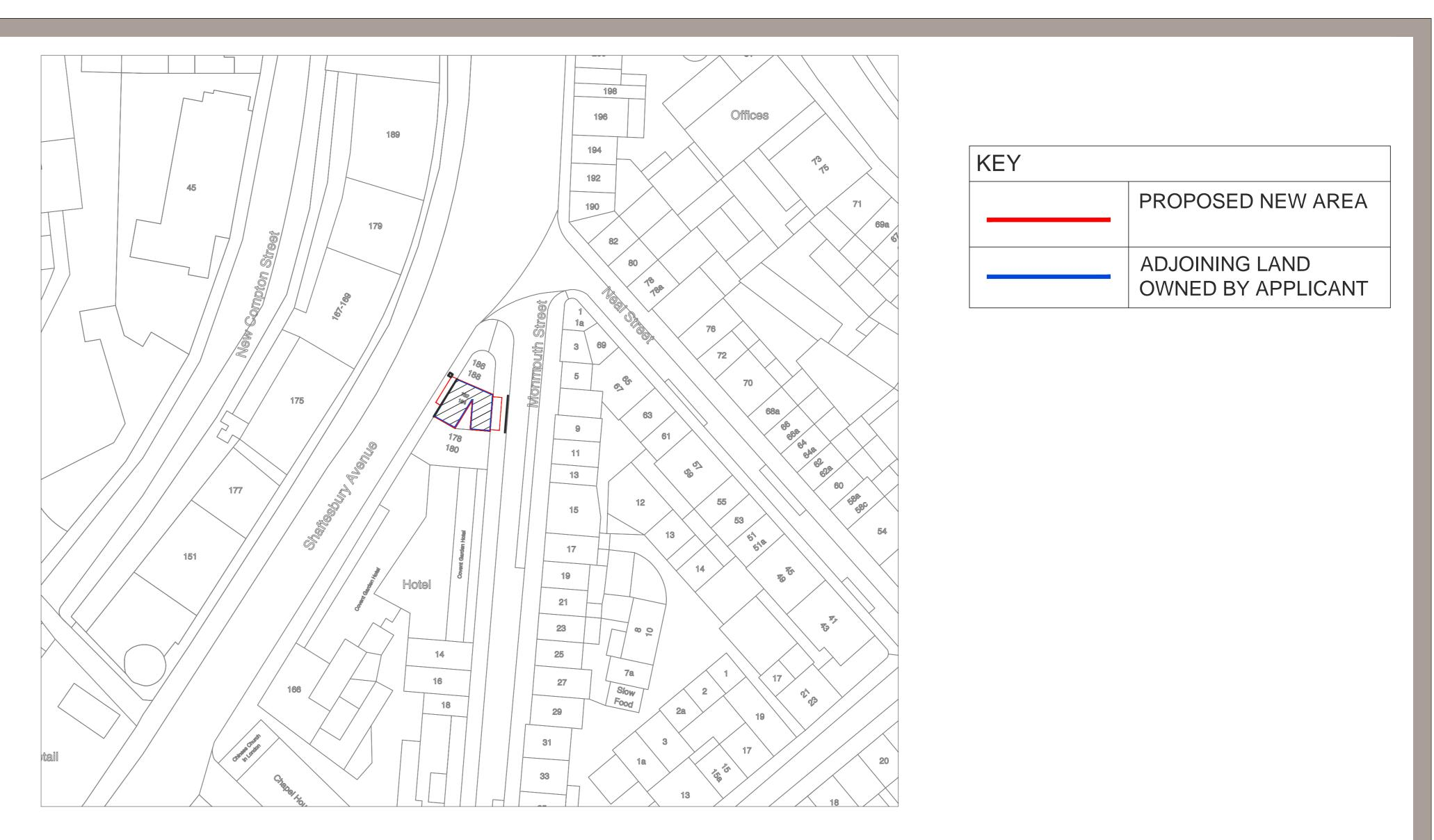
PROPOSED GROUND FLOOR PLAN

SCALE 1:50 @ A0

0 1m 2 3 4 5

scale FOR PLANNING PURPOSES

	Drawing No:	Scale:
OR SEATING PROPOSAL	PL01	VARIES @ A0

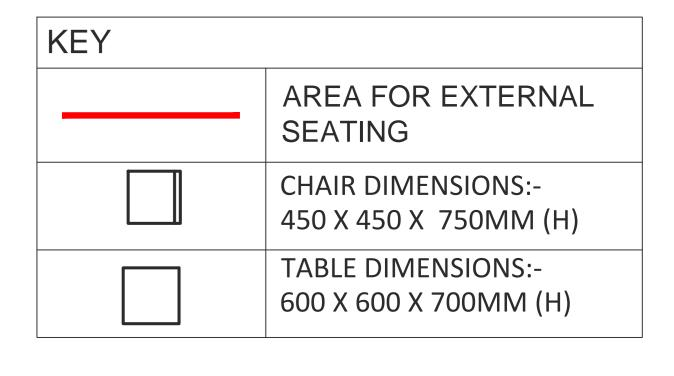


SITE LOCATION PLAN 1:500 @ A0 0 10 20 30 40

Drawn:	Status:	Revision:	Date:	Do not scale from this drawing. All dimensions to be checked on site & any discrepancies reported immediately to the Architect.
СМ	PL		23 / 08/ 16	



GOOGLE VIEW TREE TO LEFT SIDE OF WILDWOOD SITE





C copyright reserved by design command Itd