Date - May 2016

Ref: PP-05112757

Full Planning Application for Listed Building Consent

Islamic Centre of England 140 Maida Vale, London W9 1QB

Proposal:

New Front Boundary Railings

Please refer to JAA Drgs No: 2137/002 For Key Plan

Photographs:

The following photographs show the existing street elevation and views from the adjacent pavement on Maida Vale.



Photo 1 – Front Street Elevation



Photo 2 – View of South Boundary Looking South East



Photo 3 – View of South Boundary Looking North West




Photo 4 – North West Boundary




Photo 5 – North East Boundary



Photo 6 – Existing Vehicular Sliding Gate




Photo 7-Line of Boundary on Edge of Brick Paviours