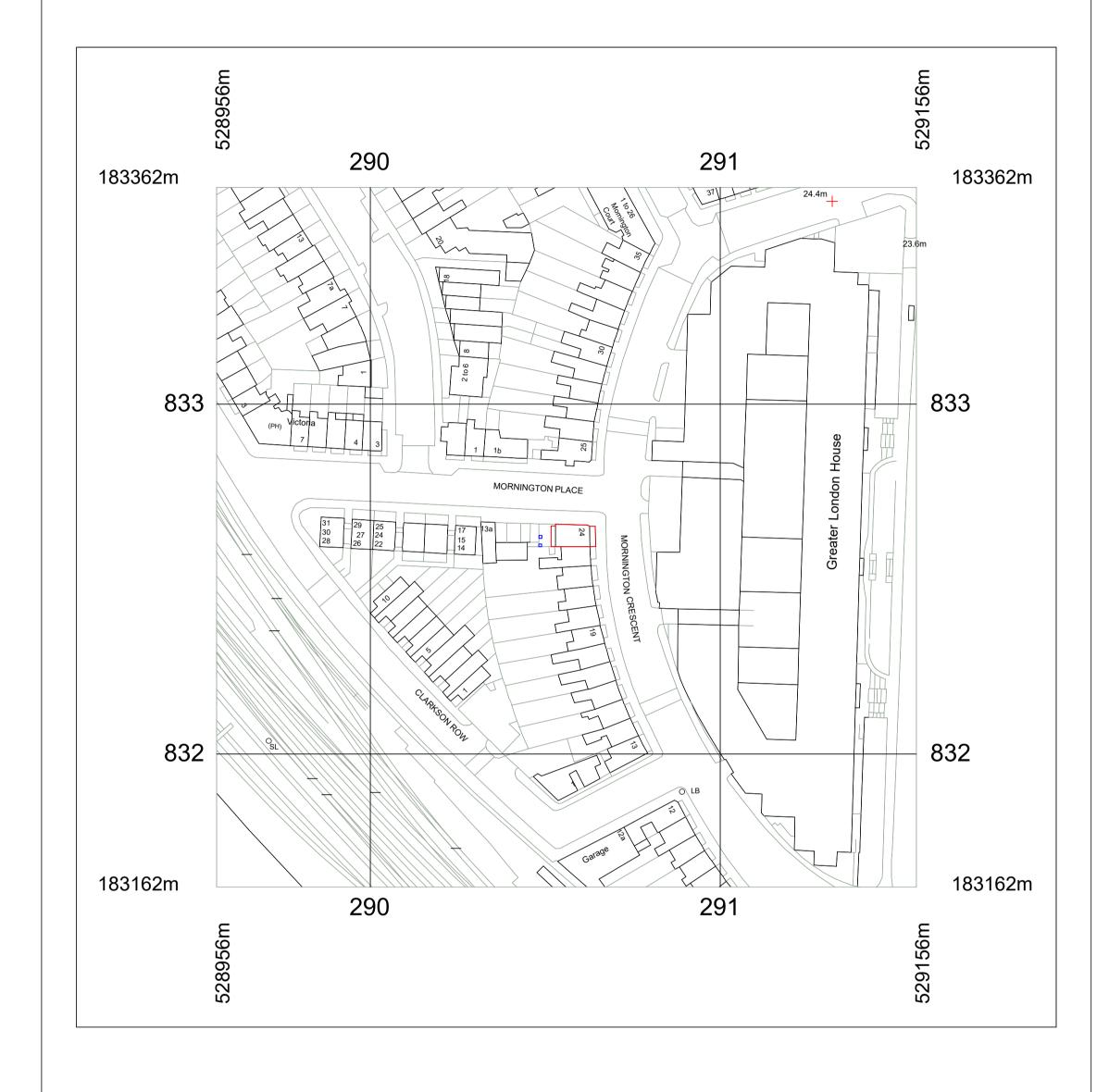
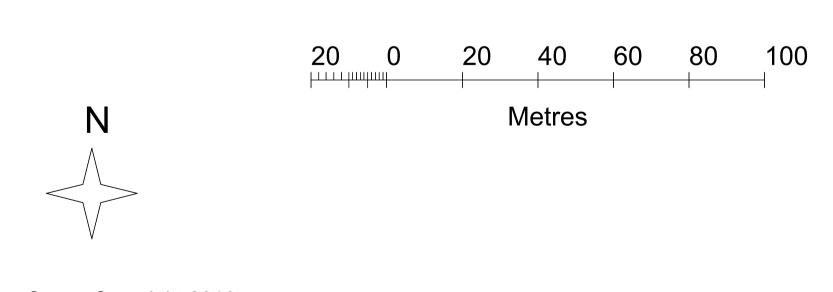
Stanfords VectorMap

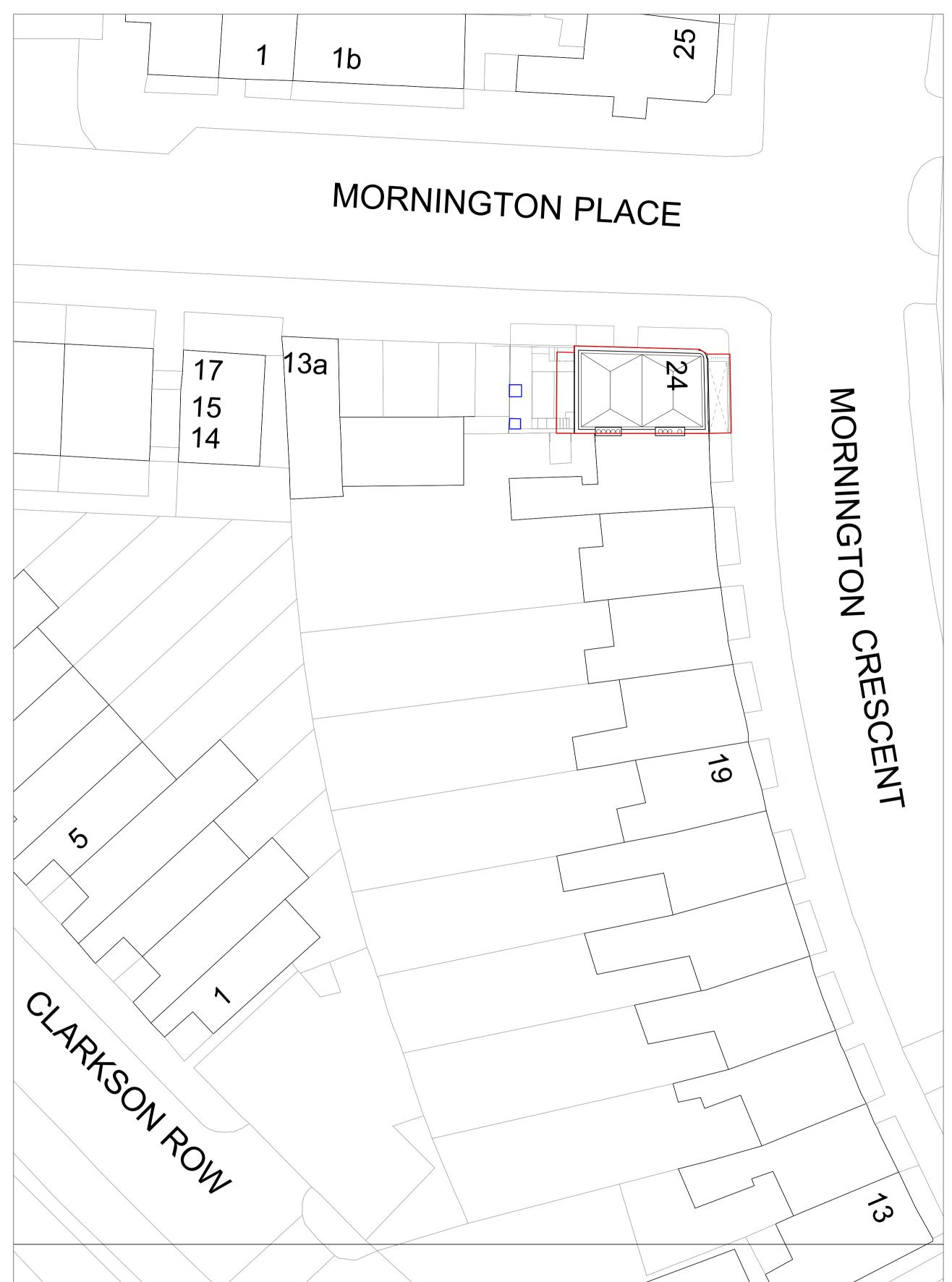




© Crown Copyright 2016

Reproduction in whole or in part is prohibited without the prior permission of Ordnance Survey.

1. Site Plan at Scale 1: 200 at A1



Key

- Dovolonment Si

Other land owned by the Applic

FOR PLANNING

Notes

 Copyright and right of reproduction of this drawing or any portion thereof is reserved.

 Contractor to verify any levels, heights, and dimensions on site and check same against drawings before putting any work in hand. Any discrepancies to be reported to the Architect for clarification.

- Do not scale. Refer to written dimensions. If in doubt, contact the Architect.

- All work to be carried out in accordance with Local Authorities' requirements and national building regulation and the relevant specifications and/or schedules as may be issued.

Rev.	Date	Notes	

ehk!

engelhadleykirk Unit 5, First Floor, EB, Panther House, 38 Mount Pleasant, London WC1X 0AN

tel: 02038 374894

Project: **24a Mornington Crescent**24a Mornington Crescent, London, NW1 7RG

Date of 1st Issue: Scale: March 2016 varies

Location Plan and Site Plan

 Project No:
 Drawing No:
 Revision:

 014MC
 E000
 P00

1. Location Plan at Scale 1: 1000 at A1