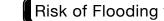


Enter a postcode or place name:

Other topics for this area...



Go

Risk of Flooding from Surface Water

View other Interactive Maps

Risk of Flooding from Surface Water

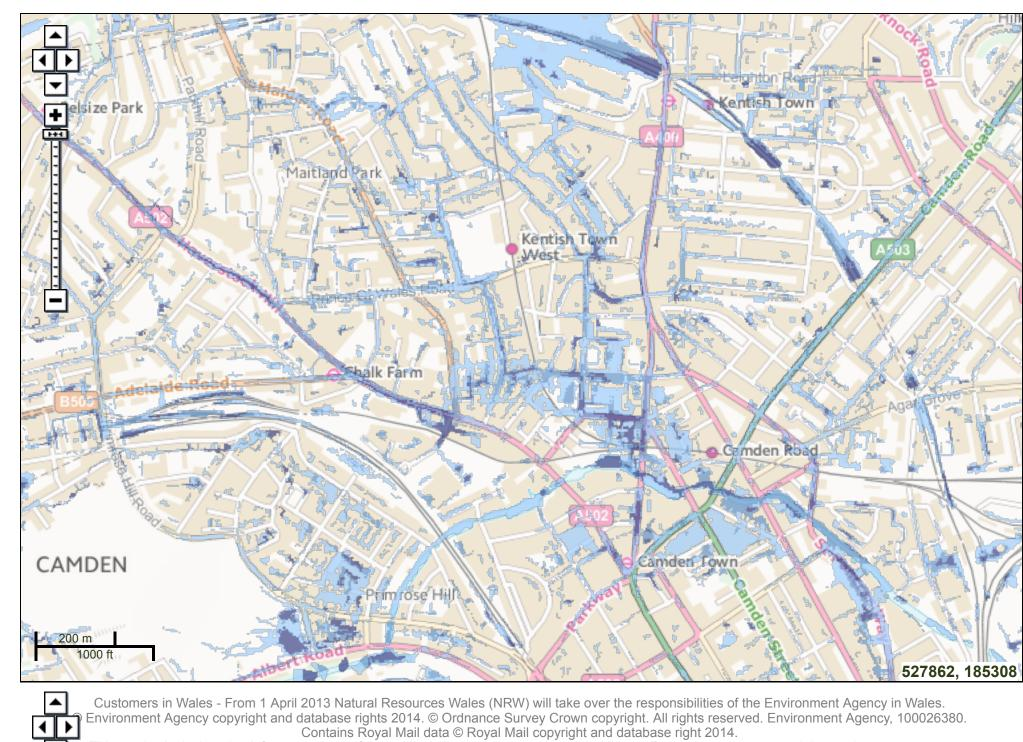
Surface water flooding happens when rainwater does not drain away through the normal drainage systems or soak into the ground, but lies on or flows over the ground instead.

The shading on the map shows the risk of flooding from surface water in this particular area.

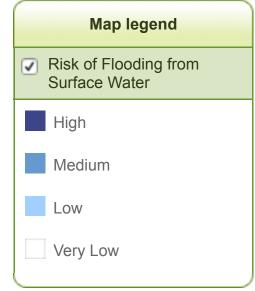
Click on the map for a more detailed explanation.

Map of NW1 9JX at scale 1:10,000

Data search



This service is designed to inform members of the public, in line with our terms and conditions. For business or commercial use, please contact us.



₹

creating a better place



Author: The Environment Agency | enquiries@environment-agency.gov.uk Last updated: 24 November 2014

Privacy policy | Terms and conditions | Contact us | Cymraeg © Environment Agency 2014