

## STABLES MARKET CHALK FARM STABLE

# DESIGN AND ACCESS AND HERITAGE STATEMENT

February 2015

Prepared for Stanley Sidings

by



Stephen Levrant Heritage Architecture Ltd 62 British Grove, Chiswick, London W4 2NL t: 020 8748 5501 f: 8748 4492

| Stables Market: Chalk farm Stable – Design and Access and Heritage Statement  |
|---|
| Stables Market. Chair faill Stable - Design and Access and Heritage Statement   |
| All Rights reserved.  |
| Copyright © Stephen Levrant Heritage Architecture Ltd.  |
| While Copyright in this volume document report as a whole is vested in Stephen Levrant Heritage Architecture Ltd., copyright to individual contributions regarding sections of referenced works belongs to their respective authors, an no part may be reproduced, transmitted stored in a retrieval system in any form or by any mean whether electronic, mechanical, via photocopying, recording or otherwise, without the previous consent from Stephen Levrant Heritage Architecture Ltd. |
| Document production © Stephen Levrant Heritage Architecture Ltd 2015.   |
| Issued February 2015  |
| Stephen Levrant Heritage Architecture Ltd is a Limited Liability Partnership registered in England, number Registered in England 3053944 • VAT GB656883581.   |
| Registered office 62 British Grove, London, W4 2NL  |
|   |
|   |

### CONTENTS

| 1 | INT                          | 4  |    |
|---|------------------------------|--|----|
|   | 1.1                          | Reference to other documentation         | 4  |
|   | 1.2                          | Planning Policy Guidance and Legislation | 5  |
| 2 | CO                           | NTEXT                                    | 5  |
|   | 2.1                          | Regents Canal Conservation Area          | 6  |
|   | 2.2                          | Setting                                  | 6  |
|   | 2.3                          | Historical Background                    | 7  |
|   | 2.4                          | Chalk Farm Stable                        | 8  |
| 3 | 3 ASSESSMENT OF SIGNIFICANCE |  | 9  |
|   | 3.1                          | Criteria                                 | 9  |
|   | 3.2                          | Chalk Farm Stable                        | 10 |
| 4 | PROPOSED WORKS               |  | 11 |
| 5 | IMPACT ASSESSMENT            |  |    |
| 6 | NP                           | PF CONSIDERATIONS                        | 15 |
| 7 | LO                           | CAL PLANNING POLICY                      | 16 |
| 8 | CO                           | NCLUSION                                 | 17 |
| Α | PPEN                         | DIX I LISTED BUILDING DESCRIPTION        | 18 |

#### 1 NTRODUCTION

#### **Executive Summary**

This Design and Access Statement and Heritage Statement has been prepared as supporting documentation for the application for Listed Building Consent and Planning Application for alterations to the Chalk Farm Stable (Building A). The building is Grade II listed and located within The Stables Market, Chalk Farm Road, London NW1 8AH.

The proposed works to the Chalk Farm Stable comprise:

- Replacement of later central casements in lunette windows with pivot casements of 9 panes to match original examples
- Replacement of missing/severely damaged lunette windows with central pivot 9 pane casement lunette windows and side lights to match original examples.
- Replacement of lunette windows which have their lower part embedded in in-situ concrete lintels, on the ground floor of the southern elevation, with central pivot 6 pane casement lunette windows and side lights to suit the modified opening height.
- Replacement of poor quality modern timber windows at first floor level, to the west end of the south elevation, with new timber casement windows face fixed externally with timber slats to recreate the historic appearance of timber slatted ventilated openings.
- Replacement of existing later timber doors at first floor level to west end of the south elevation with fixed recessed glazed screens to recreate the external appearance of the original Hay Loft high level openings.

The Chalk Farm Stable is in the Heritage at Risk Register, which replaced the Buildings at Risk Register on July 8th, 2008. It is registered as Category C in the priority ranking. Priority for action is assessed on a scale of A to F, where 'A' is the highest priority for a site which is

deteriorating rapidly with no solution to secure its future, and 'F' is the lowest priority. Buildings in category C are assessed as suffering 'Slow decay; no solution agreed' (English Heritage, HAR 2014, p. XVII). The description of the site in the HAR 2014 reads: 'Important complex of industrial stabling built 1883-1895 for the Camden Goods Yard of the London and North Western Railway. The Local Planning Authority is dealing with Planning and Listed Building Consent applications for the repair and sensitive adaptation of the Tack Room, with a view to works commencing on site in summer 2014. Applications for remedial works to the Provender Store are also expected in summer 2014. The LPA is hoping to work collaboratively with the building owners to avoid serving repairs and enforcement notices'.

The Design Documents have been prepared by and with the input of the Project Team who are:

Client: Stanley Sidings Limited

Local Authority: London Borough of Camden

Planning Consultants: Gerald Eve

Heritage Architects: Stephen Levrant Heritage Architecture

#### 1.1 Reference to other documentation

This document should be read in conjunction with:

Scheme drawings prepared by Stephen Levrant Heritage Architecture Ltd., February 2015.

- A-LP Location plan
- A-WP-01 Window details North Elevation Proposed Lunette window – Type 1
- A-WP-02 Window details North Elevation Proposed Lunette window – Type 2
- A-WP-03 Window details South Elevation Proposed Lunette

window - Type 1

- A-WP-04 Window details South Elevation Proposed Lunette window – Type 2
- A-WP-05 Window details South Elevation Proposed Lunette window – Type 3
- A-WP-06 Window details South Elevation Proposed Slatted Casement Window
- A-WP-07 Window details Proposed glazed Openings

#### 1.2 Planning Policy Guidance and Legislation

The assessments of the listed buildings and conservation area have been prepared taking into account the information contained in:

- NPPF National Planning Policy Framework, 27 March 2012.
- Planning practice guidance for the National Planning Policy Framework and the planning system., 12 June 2014.
- Conservation principles, policies and guidance for the sustainable management of the historic environment, EH, April 2008.
- The Setting of Heritage Assets: English Heritage Guidance, October 2011.
- BS 7913:1998 Guide to the Principles of the Conservation of Historic Buildings.
- Understanding Place: Historic Area Assessments in a Planning and Development Context, EH, June 2010;
- Camden Development Policies 2010 2025, Local Development Framework
- Local Development Framework Camden Core Strategy 2010 – 2025

#### 2 CONTEXT

.

This complex of multi-storey stables was developed by the London and North Western Railway Company (LNWR) from 1854. The horses stabled here supplied much of the power for the large LNWR goods yard at Chalk Farm.

'The heart of Stables Market was previously a part of the Camden Goods Yard and a large area was occupied by warehousing for W. A. Gilbey's wines and spirits from the mid-19th century. The remaining buildings on the site comprise the stables for railway horses known as Stanley Sidings [...], a later block of 1883-85, and the surviving bonded warehouse, Gilbey's No.2 Bond, built c.1885' (Regent's Canal Conservation Area Appraisal and Management Strategy, adopted 11 September 2008, pp.17). The Chalk Farm Stable, subject of this application, was built during the first phase of stabling. These four western ranges, which also include the Tack Room, the Provender Store, and the Long Stable, form the triangular group A-D built between 1854 and 1856 as indicated on a site plan of 1856 (The National Archives, RAIL 410/2072).

Note: From Royal Commission on the Historical Monuments of England; Historic Building Report; Former LNWR Stables, Chalk Farm Road, Camden, London NW1; September 1995. Crown Copyright. Unless stated otherwise.

#### Location

The Chalk Farm Stable (Building A) lies within the triangular site described above part of the internationally recognised Stables Market, in the northwest corner of Regents Canal Conservation Area. (Fig. 1). The area is bounded to the north by Chalk Farm Road (Hampstead Road as it was known until 1862), and is separated from the former lands of the the goods yard to the south by the railway viaducts (Fig. 2).

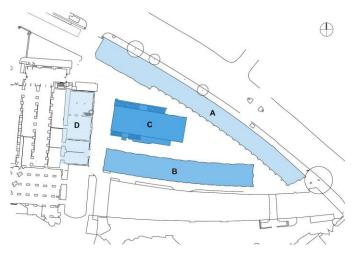


Figure 1 Stables Market - Four western ranges, subject site Building A.




Figure 2 The Stables Market shown in red line; the stables range circled in blue.

#### 2.1 Regents Canal Conservation Area

The Regent's Canal Conservation Area was originally designated in 1974 and subsequently extended in 1981 to include the Stanley Sidings and the Stable Buildings. The conservation area was designated due to its unique character. "It is an important feature of historic and visual interest in the wider townscape and, following the decline of traditional canal-related commercial activities, has been increasingly recognized as a valuable resource for water-based leisure activities, for its tranquil seclusion, for its ecological value and its potential for transportation and informal recreation" (Regent's Canal Conservation Area Appraisal and Management Strategy, adopted 11 September 2008, pp.5).

Many of the industrial buildings and structures are fine examples of industrial brickwork, illustrating styles of engineering and construction characteristics of the 19th and early 20th centuries and using various types of brick, some produced in London and others brought in by the railways from their respective regions. Cast iron and wrought iron are also represented on the site.

#### 2.2 Setting

The National Planning Policy Framework (NPPF) defines 'setting of a heritage asset' as 'the surroundings in which a heritage asset is experienced. Its extent is not fixed and may change as the asset and its surroundings evolve. Elements of a setting may make a positive or negative contribution to the significance of an asset, may affect the ability to appreciate that significance or may be neutral' (NPPF, Annex 2: Glossary, p.52)

The Setting of Heritage Assets: English Heritage Guidance 2011, highlights para 114 of the NPPF: 'The extent and importance of setting is often expressed by reference to visual considerations. Although views of or from an asset will play an important part, the way in which we experience an asset in its setting is also influenced by other

environmental factors such as noise, dust and vibration [...]' (NPPF, para 114).

The site partly falls within the Regent's Canal Conservation Area, a heritage corridor of unique character, but the elements which contribute towards the neighbourhood identity, are not necessarily confined to the conservation area or other boundaries.

The character of the environs developed over the years and, today largely derives from the presence of four distinct but interrelated elements: the Regent's Canal, Chalk Farm Road, the Railway viaduct and the market activities.

Chalk Farm Road is the principal thoroughfare of the area. The sequence of diverse views along Chalk Farm Road, defined by the built form and the curve of the road, prevents long distance views.

The built environment is defined on the East side by 19th century terraced buildings which have shops, café, and restaurants at the ground floor; and on the West side by predominant structures, such as the Roundhouse, the 'Camden Wall' and the railway bridge, which come into view on a northerly progression.

The Roundhouse is a major focal point, almost providing a gateway to the area from the north.

The 'Camden Wall' confers to Chalk Farm Road a sense of continuity and calmness with its regular progression of openings, but it is also a distinct barrier with its non-active frontage. A strong change of character occurs behind the Stables Market gate, where the original industrial stables subject of this application, still remain. The market is enclosed and separated from the public realm by the impenetrable wall.

The railway bridge, crossing diagonally across Chalk Farm Road, is not a simple barrier. It creates a visual break, emphasised by the traffic island and one-way traffic system. It also frames with its portal structure the view behind that change again in character. In fact, the buildings aligned on this stretch of the street have a narrow pavement establishing a different relationship with the street.

The immediate setting of the subject site is the larger Stables Market at the heart of the area widely known as Camden Market. The complex comprises the industrial horse stables and tightly enclosed courts leading off one another; their plan form being influenced by the horse towpath and stabling serving the vast railway goods yard and interchange traffic.

The redevelopment of the underused site after the decline of canalrelated activities and the conversion of wharves for the craft markets in the 1970s, contributed greatly to the economic and physical regeneration of Camden and to the present character of the area.

The craft markets developed into one of London's top tourist attractions giving a new iconography to Camden. Today the place is mostly known for its famous market, restaurants, café and entertainment facilities but this was never part of any planned development policies.

This market attracts large numbers of Londoners and tourists because of the character, the goods on sale and the uniqueness of the location. Boat trips, walks along the canal, and watching the barges pass through the lock gates from the Dingwall's beer garden, are important parts of the attraction of the Camden Lock area. Sunday trading was permitted on this private site while disallowed in many places elsewhere, and this also contributed to its success.

#### 2.3 Historical Background

A 22 acre site at Chalk Farm was acquired by the London and Birmingham Railway company soon after its formation, for a terminus and depot. When development began in 1835-37 it was as a goods depot, linked to the Thames by the Regent's Canal and subsequently to the docks by the North London Railway, built in 1850-1.

In the 1840s and 1850s substantial buildings were constructed around the edge of the site, including the Southern Goods Shed, built in 1845 and rebuilt after a fire in 1857, and a goods shed north of the canal, replaced by the Interchange Warehouse in 1900-5. The Chalk Farm stables were linked to both of these buildings by underground tunnels.

Horses were required for a wide range of haulage duties in the yard as well as for distributing goods outside; others were needed for shunting locomotives. Early provision for the horses was apparently in makeshift accommodation or below ground in the vaults of the goods station. By 1849 some horses were being stabled in the south eastern corner of the goods yard, and it seems likely that the expansion of this part of the yard in 1855 led to the construction of the stables at the triangle site.

The first phase of stabling, the four western ranges forming the triangular group A-D in the modern site plan, was built between 1854 and 1856, as indicated as indicated on a site plan of 1856 (The National Archives, RAIL 410/2072). They were designed by the LNWR staff on the Stafford office and had a capacity of 148 horses. The ranges were mainly one and a half storeys, with ground floor stabling and haylofts above.

In the early 1880's the whole site underwent a phase of expansion and alteration with additional storeys added to the western ranges between 1880-3. During this period, a bridge connection between the Provender Store and the Tack Room was also created.

The site was vacated in 1973, and many of the buildings were demolished, tracks lifted, and various parcels of the land were sold into different ownerships. After 1973 the sidings and Camden Lock were used for various light industrial and storage uses including garaging. The market activities started at this time in a rather ad hoc fashion, commencing with small stalls located externally to the stable buildings. Gradually shop units and canopies were added to the buildings and by the 1980s it was a fully-fledged market place.

Note: From Royal Commission on the Historical Monuments of England; Historic Building Report; Former LNWR Stables, Chalk Farm Road, Camden, London NW1; September 1995. Crown Copyright.

#### 2.4 Chalk Farm Stable

This is a plain yellow stock brick range with a slate roof. It is long, 28 bays in all, and curves slightly to follow the line of Chalk farm Road. The western seven bays are the only surviving part of the site to retain the single-storey and loft arrangement that was originally general to the 1853-5 stabling. In this section there are two stabling units of three bays each, with flat-headed central projecting entrance and loophole or loft opening bays. Round-headed openings to the ground floor are like those used throughout the 1850s stables, the windows with high cills so as to light the stalls from above. The western loophole bay retains the ends of timbers that formerly supported a stair to the pitching hole of the hay loft. Such stairs were formerly widespread on the site. The westernmost bay is two-storevs under a hip in the roof with a stack. This faced westwards onto the main site entrance and has every appearance of having been a small gatehouse. Its stairs is to the southeast. The southwest corner of the building has its corner cut at 45 degrees, presumably to provide better turning space for horses and vehicles moving to and from the site entrance. An early granite bollard stands next to the gate pier at the north-west corner of the building. The original gate appears to have been rolled into a recess in the gatehouse.

Further east the remaining 21 bays, which step back slightly to the south, were raised c.1895 to provide two tiers of stables. The ground floor is in seven 3-bay units as already described, though altered by the addition of piers to support a broad (10f3in.) cantilevered iron and brick jack-arch cantilevered gallery from the concrete floor of which the upper stables were reached. Access to the gallery was by means of a ramp attached to the north side of Building C. The additional stables repeat the three-bay pattern with segmented-headed doors and windows; there are dentilled eaves. Along the gallery there are concrete drinking troughs.



Figure 3 1975 picture of the Chalk Farm Stable.

#### Interior:

The stable units were each about 19f by 28f with three stalls on each side of a central passage. The unraised west section retains timber internal construction with the 1850s hay-loft roof of unusual king-post trusses incorporating raised 'tie beans' for clearance; these 'beams' clasp the lower purlins and are braced by diagonal struts. The former gatehouse has been much altered internally. Scant fittings survived in 1992, though there was evidence in the brickwork of the dividing walls of the added upper storey for the positions of mangers. It was also clear in these later stables that the stall dividers were suspended from iron rings hung from the tie beams of conventional king-post roof trusses. The floor to the upper storey is of iron and brick jack arch construction comparable to that of the gallery.

Note: From Royal Commission on Historical Monuments of England, Former London & North Western Railway Stables, Report by Peter Guillery, September 1995. Crown Copyright.

#### 3 ASSESSMENT OF SIGNIFICANCE

#### 3.1 Criteria

As recommended by NPPF (March 2012) proposals for the alteration or redevelopment of listed building or buildings within a Conservation Area should be considered and be based on an understanding of the site's significance.

Paragraph 128 of NPPF states that 'In determining applications local planning authorities should require an applicant to describe the significance of any heritage assets affected, including any contribution made by their setting. The level of detail should also be proportionate to the assets' importance and no more than is sufficient to understand the potential impact of the proposal on that significance'.

The criteria for the assessment of significance according to English Heritage's 'Conservation Principles' consists primarily of:

- Evidential Value relating to the potential of a place to yield primary evidence about past human activity;
- Historical Value relating to ways in which the present can be connected through a place to past people, events and aspects of life;
- Aesthetic Value relating to the ways in which people derive sensory and intellectual stimulation from a place;
- Communal Value relating to the meanings of place for the people who relate to it, and whose collective experience or memory it holds.

#### 3.2 Chalk Farm Stable

#### **Evidential Value**

There are numerous surviving features providing evidence of the original function of the building, although disturbed by many alterations. The legibility of the former use is however clear.

The extent of historic fabric preserved contributes greatly to the special interest and character of the Chalk Farm Stable and to that of the group in general. **Evidential value is therefore high.** 

#### **Historical Value**

The historical value of the Chalk Farm Stable is recognised by its statutory Grade II listing, as part of a distinctive group of former stables.

In this case the historic value is closely associated to the evidential value, providing a significant example of stables construction of their historic period beyond the numerous alterations suffered through the years.

Historical value is therefore medium to high.

#### **Aesthetic Value**

The Chalk Farm Stable, as well as the whole stables complex, is a utilitarian building purpose-made. There is no artistic 'design ethos' in these buildings; utilitarian buildings are economical: there are no added embellishments, wasted space, nor selection of materials but those easily sourced.

Although Chalk Farm Stable is an exemplary Mid-Victorian stable building, it has little artistic or architectural merit. Its **aesthetic value is therefore low**.

#### **Communal Value**

The Stables Market and its listed buildings have a **high communal value** as there is a strong sense of identity with the place, nurtured by the historical industrial use.

The original purpose of the stables has been superseded. There are no possible horse-related activities that may be carried out within the site, and there have not been since the 1950's/60's. The market use, established since the late 1970's/80's, is the reason why this area of Camden achieved worldwide recognition and attracts over 100.000 visitors per week. Furthermore, a poll carried out by NOP World in late 2003, shows that 95% of visitors agreed that the Camden markets are a valuable tourist attraction and 89% agreed the markets are a valuable amenity to the local community as well as visitors (London Borough of Camden, the role the markets play in the vitality & viability of Camden Town, 2006.). The communal values of the site can be associated to the later but firmly established market function, and as proved by the studies and polls carried out since its inception. The fact that the building is still in use brings together past and present common uses by the community, reaffirming the communal value as high.

#### 4 PROPOSED WORKS

The works to the Grade II Chalk Farm Stable comprise the following:

- Replacement of later central casements in lunette windows with pivot casements of 9 panes to match original examples (drawings A-WP-02, A-WP-04 & figure 4).
- Replacement of missing/severely damaged lunette windows with central pivot 9 pane casement lunette windows and side lights to match original examples (drawings A-WP-01, A-WP-03 & figures 5 and 6).
- Replacement of lunette windows which have their lower part embedded in in-situ concrete lintels, on the ground floor of the southern elevation, with central pivot 6 pane casement lunette windows and side lights to suit the modified opening height (drawing A-WP-05 & figure 7).
- Replacement of poor quality modern timber windows at first floor level, to the west end of the south elevation, with new timber casement windows face fixed externally with timber slats to recreate the historic appearance of timber slatted ventilated openings (drawing A-WP--06 & figures 9 and 10).
- Replacement of existing timber doors at first floor level to west end of the south elevation with fixed recessed glazed screens to recreate the external appearance of the original Hay Loft high level openings (drawing A-WP-07 & figures 11 and 12).

The works will improve both the external appearance of the building and overall environmental and energy performance, resulting in better comfort levels for building users.



Figure 4 2014 picture of later lunette windows



Figure 5 2014 picture of missing central pivot lunette windows




Figure 8 1975 picture of early central pivot lunette window



Figure 9 2014 picture of later windows to previously existing slatted openings



Figure 10 1975 picture of unglazed slatted openings



Figure 11 2014 picture of hay loft opening




Figure 12 1975 picture of hay loft opening

#### 5 IMPACT ASSESSMENT

The proposed works aim to repair the early windows and replicate them where missing or irreversibly damaged so as to reinforce the original character of the stable range.

The Stables Market attracts both local and international visitors for more than just shopping; there are other vital elements which contribute to the success of the market. Its economic vibrancy arises from a combination of the special historic character of the site and the wide range of attractions and entertainment on offer. This combination makes the Stables Market unique.

The established use as a market, which keeps the site alive securing its long-term conservation, requires minor amendments to some of the stables features in order to achieve the obligatory levels of safety and expected comfort for workers and visitors alike.

Such elements have been carefully designed so as to be subservient to the historic features therefore having a minimal or negligible effect on the interpretation of the heritage asset.

The slatted openings recreate the external historic appearance while the windows behind improve the thermal efficiency of the building.

The treatment of the hay loft openings retains the appearance of the apertures providing safe use of the interior space.

It is considered that the proposed works to the Chalk Farm Stable will enhance the historic character and appearance of the building, and have a beneficial impact on historic building in both the short and long term.

#### 6 NPPF CONSIDERATIONS

The NPPF does not contain an express presumption in favour of the conservation of designated heritage assets as PPS5 did, but the presumption in favour of sustainable development is a presumption in favour of development that meets the objectives and policies of the NPPF, which has the conservation of heritage assets as one of its 12 core principles.

The policies contained within the NPPF seek to attain the Government's aim of achieving sustainable development. Resolution 42/187 of the United Nations General Assembly defined "sustainable development" as development that meets the needs of the present without compromising the ability of future generations to meet their own needs".

Paragraph 6 of the NPPF states: "The purpose of the planning system is to contribute to the achievement of sustainable development. The policies in paragraphs 18 to 219, taken as a whole, constitute the Government's view of what sustainable development in England means in practice for the planning system." The entire Framework constitutes a definition of "sustainable development" with no one part assuming greater weight than any other.

Change is at the heart of sustainable development. The three dimensions of sustainability: economic, social and environmental, are not static; neither is the built environment. Buildings need to change in order to adapt to climate change and move towards a low carbon economy (NPPF Paragraph 7).

This statement deals principally with Section 12 of the NPPF, "Conserving and enhancing the historic environment", however Heritage considerations and issues are prevalent throughout the framework.

NPPF Paragraph 128 states that "In determining applications local planning authorities should require an applicant to describe the significance of any heritage assets affected, including any contributions made by their setting. The level of detail should be proportionate to the assets' importance and no more than is sufficient to understand the

potential impact of the proposal on that significance".

Furthermore, NPPF Paragraph 129 states that 'Local planning authorities should identify and assess the particular significance of any heritage asset that may be affected by a proposal (including by development affecting the setting of a heritage asset) taking account of the available evidence and any necessary expertise. They should take this assessment into account when considering the impact of a proposal on a heritage asset, to avoid or minimise conflict between the heritage asset's conservation and any aspect of the proposal'.

As recommended in Paragraphs 128 and 129, an assessment of the significance of the heritage asset has been provided earlier in this report.

This report aims at fulfilling the National Policy requirement for provision of proportionate information which will enable the assessment of the likely impacts of proposed development on the special historic and architectural interest of the Chalk Farm Stable by the Local Planning Authority. The significance assessment was based on historic research and consultation of relevant historic records and was examined according to the criteria set out in English Heritage's 'Conservation Principles'.

The research and assessments that have been carried out are believed to be "sufficient to understand the potential impact of the proposal on the significance of the heritage asset."

Paragraph 131 states: 'In determining applications, local planning authorities should take account of:

- The desirability of sustaining and enhancing the significance of heritage assets and putting them to viable uses consistent with their conservation;
- The positive contribution that conservation of heritage assets can make to sustainable communities including their economic vitality; and
- The desire of new development making a positive contribution to local character and distinctiveness'.

'Conservation' is defined in the NPPF only for heritage policy as: 'the process of maintaining and managing change to a heritage asset in a way that sustains and, where appropriate, enhances its significance'.

**Paragraph 134** states: 'Where a development proposal will lead to less than substantial harm to the significance of a designated heritage asset, this harm should be weighed against the public benefits of the proposal, including its optimum viable use'.

The proposed works to the Chalk Farm Stable will enhance the listed building significance and that of the stables complex at large. There is no harm involved in the proposed works. The established market use of the former stables is not challenged by the proposals; the repaired/replaced windows will improve not only the appearance of the building but its thermal efficiency thus increasing the comfort of workers and visitors.

The public benefit that the proposal provides is in preserving not only the listed building but also the already established "optimum viable use" for the site, as well as the enhancement to historic environment of the area in general.

The proposal will aid in safeguarding the continued use and long term preservation of the building. It is therefore concluded that the significance of the heritage asset will be preserved and enhanced in compliance with the NPPF requirements.

#### 7 LOCAL PLANNING POLICY

Camden Local Development Framework, Camden Core Strategy, 2010 - 2025, Adopted Version, November 2010

The Camden Core Strategy Policy CS14 – 'Promoting high quality places and conserving our heritage', sets out the requirements to safeguard Camden's heritage. The overall strategy is to sustainably manage growth in Camden in a way that conserves and enhances the

heritage and valued places that give the borough its unique character.

Camden Planning Guidance provides advice and information on how the Local Authority applies its planning policies. The guidance is consistent with the Core Strategy and the Development Policies, and forms a Supplementary Planning Document (SPD) which is an additional "material consideration" in planning decisions.

CPG 1- Design deals with heritage issues in Section 3. This section sets out further guidance on Core Strategy Policy CS14 Promoting high quality places and conserving our heritage and Development Policy DP25 Conserving Camden's Heritage.

Paragraph 3.22 refers to the statutory requirement, when assessing applications for listed building consent, to have special regard to the desirability of preserving the building or its setting or any features of special architectural or historic interest which it possesses.

It is considered that the proposal not only preserves but enhances the character of the historic environment through the repair or replacement of the existing windows, which retains and enhances the elements of significance within and in the vicinity of the site.

Paragraph 3.23 expands on the desirability to retain original or historic features and to carry out repairs in matching materials. The proposals should seek to respond to the special historic and architectural constraints of the listed buildings, rather than significantly change them.

As stated earlier in this report, the proposal actively seeks to repair and restore historic features. The works will be carried out using traditional materials and techniques in order to restore the integrity of the listed building.

#### 8 CONCLUSION

The Chalk Farm Stable is a listed Grade II building that is in the Heritage at Risk Register. The listed building is open to the public and in a continuous state of flux. The stables have been subject to change and in order to remain sustainable, welcoming and pleasing, they will continue to change. The proposed scheme is driven by a need to not only conserve and enhance the building, but also to ensure a sustainable solution that safeguards the current and future use within the market.

The proposed works aim to repair and restore the original historic windows of the stable, safeguarding the long term conservation of the building.

This proposal complies with policy at the heart of NPPF in respect of sustaining and enhancing not just the historic fabric but the significance of the Regent's Canal Conservation Area and the heritage assets within and in the vicinity of the site.

The NPPF contains an express presumption in favour of sustainable development which should be taken into account when making planning decisions. Change is at the heart of sustainable development. The three dimensions of sustainability: economic, social and environmental, are not static; neither is the built environment. Buildings need to change in order to adapt to climate change and move towards a low carbon economy (NPPF Para 7).

For the above reasons, it is considered that the proposal would be acceptable in the context of the setting of the heritage assets in the immediate surroundings and the conservation area. It is therefore concluded that the proposed works satisfy the relevant clauses of the NPPF as detailed above and is consistent with the spirit of the local policies and national conservation principles.

#### APPENDIX I LISTED BUILDING DESCRIPTION

List entry Summary

List entry Number: 1258101

Grade: II

Four blocks of industrial stabling, now workshops and warehousing. c1855-1870, with later Victorian additions. For the London and North-Western Railway Company's Camden Goods Yard. Stock brick, with hipped slate roofs, some stone lintels. Some iron columns internally, but floors and roofs generally of timber. EXTERIOR: mostly of 2 storeys.

Northernmost block (A) abutting on Chalk Farm Road, c1855, with upper storey of c1895. Long curved front road, mostly of 2 storeys with eaves cornice but western end of one and a half storeys, somewhat altered, with chimney on roof. Round-headed half windows for stabling on ground storey, segment-headed industrial windows in upper storey (eastern end only). Elevation towards yard irregular. Eastern portion has cantilevered open balcony at first-floor level retaining some concrete horse troughs and connected by bridge to Block B and separately to ramp on Block C. Ceilings of ground storey have jack-arch iron and brick construction. INTERIOR of upper storey has separate compartments and paving for horses but no stalls.

Block B immediately to north of North London railway line. 3 storeys. Ground storey c1868, originally provender store, with round-headed half-windows for stabling on long elevations; upper storeys c1881, with round-headed windows at first-floor level and segment-headed windows above. Tiers of loft openings for hoists, much altered and renewed. Connected by narrow bridge at east end to Block A.

Block C between Blocks A and B and parallel to Block B. 2 storeys. Ground storey c1868, upper provender store, with round-headed half-windows for stabling on long elevations; upper storeys c1881, with round-headed windows at first-floor level and segment-headed windows above. Tiers of loft openings for hoists, much altered and renewed. Connected by narrow bridge at east end to Block A. Block C between Blocks A and B and parallel to Block B. 2 storeys. Ground storey c1868, upper storey 1881; horse ramp on north side of block c1895, connected with balcony on Block A. Round-headed windows on ground storey, segment-headed industrial windows above on both north and south sides. South side formerly had another horse ramp, of 1881, and covered bridge connecting with Block B, demolished in 1980s. Ground storey has iron and brick jack-arch construction and iron stanchions against walls stamped 'Norton and Son Darlaston'.

Block D at right-angles and to west of Blocks B and C. 2 storeys. Ground storey c1868, upper storey c1881. Main elevation faces eastwards, with return northwards. Round-headed half-windows for stabling at ground level, some segment-headed sash windows above. Tall brick chimneys. INTERIOR with original timber benching, one timber partition and some harness hooks. Said to have been formerly the Tack Room for the stabling. Formerly connected by a bridge at south end to Block B. Included as a rare example of substantial industrial stabling and a major surviving portion of the former Camden Goods Yard. Forms a group with the 'Horse Hospital' to north-west (qv) and with further remnants of stabling and warehouses west of Block D (qv). A tunnel (now blocked) south of the North London line connects the complex with further LNWR buildings and the Regent's Canal south of the North London Line.

Listing NGR: TQ2862684201