

Page 25 of 44

Map ID	Details	Quadrant Reference (Compass Direction)	Estimated Distance From Site	Contact	NGR
83	Contemporary Trade Directory Entries Name: Brondes Dry Cleaners Location: 328b, Kilburn High Road, London, NW6 2QN Classification: Dry Cleaners Status: Active Positional Accuracy: Automatically positioned to the address	A17SE (NW)	748	-	524809 184455
84	Contemporary Trade Directory Entries Name: Shades Dental Ceramics Location: 152, Willesden Lane, London, NW6 7TH Classification: Medical & Dental Laboratories Status: Inactive Positional Accuracy: Automatically positioned to the address	A12NW (W)	738	-	524545 184039
84	Contemporary Trade Directory Entries Name: G R C Preservations Location: A, 152, Willesden Lane, London, NW6 7TH Classification: Damp & Dry Rot Control Status: Inactive Positional Accuracy: Automatically positioned to the address	A12NW (W)	743	-	524539 184038
85	Contemporary Trade Directory Entries Name: Brilliant Media Location: 173, West End Lane, London, NW6 2LY Classification: Printers Status: Active Positional Accuracy: Manually positioned to the address or location	A18NE (N)	752	-	525507 184592
86	Contemporary Trade Directory Entries Name: The Machine Shop Location: 17, Peel Precinct, London, NW6 5BS Classification: Engineering Services Status: Active Positional Accuracy: Automatically positioned to the address	A8SW (S)	757	-	525001 183139
87	Contemporary Trade Directory Entries Name: Willesden Autos Location: 11, Andover Place, London, NW6 5EF Classification: Garage Services Status: Inactive Positional Accuracy: Automatically positioned to the address	A9NW (SE)	766	-	525679 183200
88	Contemporary Trade Directory Entries Name: Cleaningmasters Location: 11, Plympton Avenue, London, NW6 7TL Classification: Carpet, Curtain & Upholstery Cleaners Status: Active Positional Accuracy: Automatically positioned to the address	A12NW (W)	775	-	524529 184115
89	Contemporary Trade Directory Entries Name: Photo Station Ltd Location: 104, West End Lane, London, NW6 2LS Classification: Photographic Processors Status: Inactive Positional Accuracy: Automatically positioned to the address	A18NE (N)	791	-	525541 184623
89	Contemporary Trade Directory Entries Name: Reliant Dry Cleaners Location: 118, West End Lane, London, NW6 2LS Classification: Dry Cleaners Status: Inactive Positional Accuracy: Automatically positioned to the address	A18NE (N)	826	-	525539 184660
89	Contemporary Trade Directory Entries Name: Atlas Motorworks Location: 185, West End Lane, London, NW6 2LJ Classification: Car Body Repairs Status: Active Positional Accuracy: Automatically positioned to the address	A18NE (N)	834	-	525504 184679
89	Contemporary Trade Directory Entries Name: W Farmer Location: 2-4, Blackburn Road, London, NW6 1RZ Classification: Printers Status: Inactive Positional Accuracy: Automatically positioned to the address	A18NE (N)	835	-	525543 184668
89	Contemporary Trade Directory Entries Name: Vervena Laser & Beauty Clinic Location: 126, West End Lane, London, NW6 1SA Classification: Electrolysis Status: Active Positional Accuracy: Automatically positioned to the address	A18NE (N)	858	-	525544 184691



Page 26 of 44

Map ID		Details	Quadrant Reference (Compass Direction)	Estimated Distance From Site	Contact	NGR
89	Location: Classification: Status:	Directory Entries Slocombes 197, West End Lane, London, NW6 2LJ Motor Cycle & Component Manufacturers Inactive Manually positioned within the geographical locality	A18NE (N)	858	-	525510 184702
89	Location: Classification: Status:	Directory Entries Serviceteam Ltd Canada Ho,Blackburn Rd, London, NW6 1RZ Cleaning Services - Commercial Inactive Manually positioned to the road within the address or location	A18NE (N)	862	-	525576 184685
89	Location: Classification: Status:	Directory Entries Dovercourt Van Centre Blackburn Rd, London, NW6 1RZ Commercial Vehicle Dealers Inactive Manually positioned to the road within the address or location	A18NE (N)	865	-	525583 184686
89	Location: Classification: Status:	Directory Entries Optical Disc Service Uk 3, Blackburn Road, London, NW6 1RZ Record, Tape & CD Manufacturers Inactive Automatically positioned to the address	A18NE (N)	874	-	525554 184705
90	Location: Classification: Status:	Directory Entries Map Print Ltd 96a, Clifton Hill, London, NW8 0JT Printers Textile Inactive Automatically positioned to the address	A9NE (SE)	791	-	525966 183453
91	Location: Classification: Status:	Directory Entries A B Dyne Motors Ltd Iverson Road, LONDON, NW6 2QX Car Body Repairs Active Automatically positioned to the address	A18NW (N)	795	-	524989 184613
91	Location: Classification: Status:	Directory Entries Shield Joinery Services 30, The Arches, Iverson Road, London, NW6 2HG Joinery Manufacturers Active Automatically positioned to the address	A18NW (N)	795	-	524989 184613
91	Location: Classification: Status:	Directory Entries Dimitrov 31, The Arches, Iverson Road, London, NW6 2HG Garage Services Active Manually positioned to the address or location	A18NW (N)	795	-	524989 184613
91	Contemporary Trade Name: Location: Classification: Status:	7.1	A18NW (N)	796	-	524988 184614
91	Location: Classification: Status:	Directory Entries Demo Auto Centre 33, The Arches, Iverson Road, London, NW6 2HG Mot Testing Centres Active Automatically positioned to the address	A18NW (N)	801	-	524971 184613
92	Location: Classification: Status:	Directory Entries Topspot 3 361, Kilburn High Road, London, NW6 7QB Dry Cleaners Inactive Automatically positioned to the address	A17SE (NW)	795	-	524751 184469
92	Contemporary Trade Name: Location: Classification: Status:	•	A17SE (NW)	796	-	524784 184497



Page 27 of 44

Map ID		Details	Quadrant Reference (Compass Direction)	Estimated Distance From Site	Contact	NGR
92		- Rubbish I Road, London, NW6 2HE sposal Services	A17SE (NW)	818	-	524784 184523
92	Location: Iverson F Classification: Car Body Status: Inactive	Auto Services d, London, NW6 2HE	A17NE (NW)	832	-	524789 184544
93		- Autos ourt, Cambridge Road, London, NW6 5AJ ers - Used	A8SE (S)	797	-	525319 183052
93	Location: Exeter C Classification: Car Deal Status: Inactive	cle Consultants ourt Garage, Cambridge Road, London, NW6 5AJ	A8SE (S)	797	-	525319 183052
94	Contemporary Trade Director Name: Lady Lau Location: 198, Broi Classification: Dry Clea Status: Active Positional Accuracy: Automati	nderette Idhurst Gardens, London, NW6 3AY Iers	A18NE (N)	797	-	525563 184620
95	Location: 134, Iver	inery Services son Road, London, NW6 2HH lanufacturers	A18NW (N)	805	-	525169 184671
96	Location: 34, The	rito Centre trches, Iverson Road, London, NW6 2HG ng Centres	A17NE (NW)	806	-	524864 184563
96	Location: Iverson F Classification: Pest & V Status: Active	y Entries est Control d, London, NW6 2HE ermin Control positioned within the geographical locality	A17NE (NW)	809	-	524838 184550
97	Location: 96 Cliftor Oven cle Status: 96 Cliftor Inactive	aning (St Johns Wood) Hill, London, NW8 0JT	A9NE (SE)	813	-	526008 183481
98	Location: Flat 1, St	The Piece rome House, 30, Carlton Vale, London, NW6 5ER - Repairing & Restoring	A8SE (S)	813	-	525574 183094
99	Location: Flat 65, 0	's London Ltd traik Court, Carlton Vale, London, NW6 5HN sposal Services	A8SW (S)	813	-	524966 183092
100	Contemporary Trade Director Name: T C Wind	y Entries screen'S stan Gardens, Kimberley Road, London, NW6 7SN ervices	A12NW (W)	814	-	524470 184049



Order Number: 53856922_1_1

Industrial Land Use

Page 28 of 44

Map ID	Details	Quadrant Reference (Compass Direction)	Estimated Distance From Site	Contact	NGR
101	Contemporary Trade Directory Entries Name: A Frazer Shirt Co (London) Ltd Location: 47, Compayne Gardens, London, NW6 3DB Classification: Clothing & Fabrics - Manufacturers Status: Inactive Positional Accuracy: Automatically positioned to the address	A19SW (NE)	815	-	525868 184442
102	Contemporary Trade Directory Entries Name: Hooper Alpe Ltd Location: Kimberley Road, London, NW6 7SJ Classification: Car Body Repairs Status: Inactive Positional Accuracy: Automatically positioned to the address	A12NW (W)	815	-	524455 183980
102	Contemporary Trade Directory Entries Name: Hooper Metro Cab Ltd Location: Kimberley Road, London, NW6 7SJ Classification: Garage Services Status: Inactive Positional Accuracy: Automatically positioned to the address	A12NW (W)	815	-	524455 183980
103	Contemporary Trade Directory Entries Name: Star Service Stations Location: 182-192, Carlton Vale, London, NW6 5HH Classification: Petrol Filling Stations Status: Inactive Positional Accuracy: Manually positioned to the address or location	A8SW (S)	819	-	525038 183061
104	Contemporary Trade Directory Entries Name: Zorlu (Uk) Ltd Location: 117-121, Salusbury Road, London, NW6 6RG Classification: Homefurnishings - Manufacturers Status: Active Positional Accuracy: Automatically positioned to the address	A12SW (W)	822	-	524474 183621
104	Contemporary Trade Directory Entries Name: Zone Licensing Ltd Location: 117-121, Salusbury Road, London, NW6 6RG Classification: Distribution Services Status: Inactive Positional Accuracy: Manually positioned to the address or location	A12SW (W)	828	-	524465 183630
104	Contemporary Trade Directory Entries Name: Zorlu (Uk) Ltd Location: 117-121, Salusbury Road, London, NW6 6RG Classification: Homefurnishings - Manufacturers Status: Inactive Positional Accuracy: Manually positioned to the address or location	A12SW (W)	828	-	524465 183630
105	Contemporary Trade Directory Entries Name: Perfect Dry Cleaners Location: 55, Abbey Road, London, NW8 0AD Classification: Dry Cleaners Status: Inactive Positional Accuracy: Automatically positioned to the address	A14SE (E)	827	-	526067 183581
106	Contemporary Trade Directory Entries Name: Wash & Dry Location: 57, Salusbury Road, London, NW6 6NJ Classification: Laundries & Launderettes Status: Inactive Positional Accuracy: Automatically positioned to the address	A7NE (SW)	841	-	524626 183305
107	Contemporary Trade Directory Entries Name: Goat Design Ltd Location: 60, Salusbury Road, London, NW6 6NP Classification: Office Furniture & Equipment Status: Active Positional Accuracy: Manually positioned to the address or location	A7NW (SW)	843	-	524539 183422
108	Contemporary Trade Directory Entries Name: Reliant Dry Cleaners Location: 48, Salusbury Road, London, NW6 6NN Classification: Dry Cleaners Status: Inactive Positional Accuracy: Automatically positioned to the address	A7NW (SW)	851	-	524563 183370
108	Contemporary Trade Directory Entries Name: Relient Drycleaners Location: 48, Salusbury Road, London, NW6 6NN Classification: Dry Cleaners Status: Active Positional Accuracy: Automatically positioned to the address	A7NW (SW)	851	-	524563 183370



Page 29 of 44

Map ID	Details	Quadra Referen (Compa Directio	ce Estimated ss Distance	Contact	NGR
109	Contemporary Trade Directory Entries Name: Oriental Weavers (Uk) Ltd Location: 70, Salusbury Road, London, NW6 6NU Classification: Carpets & Rugs - Manufacturers Status: Inactive Positional Accuracy: Automatically positioned to the address	A7NW (SW)	858	-	524486 183490
109	Contemporary Trade Directory Entries Name: Cambridge Weavers Location: 70, Salusbury Road, London, NW6 6NU Classification: Carpets & Rugs - Manufacturers Status: Inactive Positional Accuracy: Automatically positioned to the address	A7NW (SW)	858	-	524486 183490
110	Contemporary Trade Directory Entries Name: Olympic Recovery Location: 187, West End Lane, London, NW6 2LJ Classification: Car Breakdown & Recovery Services Status: Inactive Positional Accuracy: Automatically positioned in the proximity of the add	A18NE (N)	: 860	-	525507 184705
110	Contemporary Trade Directory Entries Name: M Waldman Ltd Location: Unit 8, 224, Iverson Road, London, NW6 2HL Classification: Clothing & Fabrics - Manufacturers Status: Inactive Positional Accuracy: Automatically positioned to the address	A18NE (N)	883	-	525476 184736
110	Contemporary Trade Directory Entries Name: Quality Monitoring Instruments Ltd Location: Unit 5, Hampstead West, 224, Iverson Road, Lond Classification: Marine Electrical & Electronic Equipment Manufac Status: Active Positional Accuracy: Automatically positioned to the address		908	-	525451 184766
110	Contemporary Trade Directory Entries Name: James Hugh Group Ltd Location: Unit 5, 224, Iverson Road, London, NW6 2HL Classification: Temperature Monitoring Systems Manufacturers Status: Inactive Positional Accuracy: Automatically positioned to the address	A18NE (N)	908	-	525451 184766
110	Contemporary Trade Directory Entries Name: Quality Monitoring Instruments Ltd Location: Unit 5, 224, Iverson Road, London, NW6 2HL Classification: Marine Engineering Equipment Manufacturers Status: Inactive Positional Accuracy: Automatically positioned to the address	A18NE (N)	908	-	525451 184766
110	Contemporary Trade Directory Entries Name: Rueger Location: Unit 5, 224, Iverson Road, London, NW6 2HL Classification: Temperature Monitoring Systems Manufacturers Status: Inactive Positional Accuracy: Automatically positioned to the address	A18NE (N)	908	-	525451 184766
110	Contemporary Trade Directory Entries Name: Tempkey Location: Unit 5, 224, Iverson Road, London, NW6 2HL Classification: Temperature Monitoring Systems Manufacturers Status: Inactive Positional Accuracy: Automatically positioned to the address	A18NE (N)	908	-	525451 184766
110	Contemporary Trade Directory Entries Name: Temperature Technology Chart Recorders Location: Unit 5, 224, Iverson Road, London, NW6 2HL Classification: Temperature Monitoring Systems Manufacturers Status: Inactive Positional Accuracy: Automatically positioned to the address	A18NE (N)	908	-	525451 184766
111	Contemporary Trade Directory Entries Name: Lauda Formula 1 Location: 4c Carlton Vale, London, NW6 5EE Classification: Carpet, Curtain & Upholstery Cleaners Status: Active Positional Accuracy: Manually positioned to the road within the address	A9SW (SE)	862	-	525728 183118
112	Contemporary Trade Directory Entries Name: C T & S (Joinery) Ltd Location: 188, Iverson Road, London, NW6 2HL Classification: Joinery Manufacturers Status: Active Positional Accuracy: Automatically positioned to the address	A18NE (N)	E 866	-	525321 184740



Page 30 of 44

Map ID		Details	Quadrant Reference (Compass Direction)	Estimated Distance From Site	Contact	NGR
	Contemporary Trad	le Directory Entries				
113	Name: Location:	Continental Clothing Co Ltd Unit 24-27, Quadrant Business Centre, 135, Salusbury Road, London, NW6 6RJ	A12NW (W)	871	-	524391 183895
	Classification: Status: Positional Accuracy:	T-Shirts Active Manually positioned within the geographical locality				
	Contemporary Trad	le Directory Entries				
113	Name: Location: Classification: Status:	Ralawise Ltd Unit 14,15,Quadrant Business Centre,135 Salusbury Rd, London, NW6 6RJ Leisure & Sportswear Manufacturers & Wholesalers Inactive	A12NW (W)	890	-	524372 183894
	Positional Accuracy:	Manually positioned within the geographical locality				
113	Contemporary Trad Name: Location: Classification:	le Directory Entries Continental Clothing Unit 24-27, Quadrant Business Centre, 135, Salusbury Road, London, NW6 6RJ Clothing & Fabrics - Manufacturers	A12NW (W)	903	-	524360 183905
	Status:	Active Automatically positioned to the address				
	Contemporary Trad	,, , , , , , , , , , , , , , , , , , ,				
113	Name: Location: Classification: Status:	Film Images (London) Ltd Quadrant Business Centre, 135, Salusbury Road, London, NW6 6RJ Photo & Digital Imaging Bureaus Inactive Manually positioned to the address or location	A12NW (W)	903	-	524359 183904
	Contemporary Trad	le Directory Entries				
114	Name: Location: Classification: Status: Positional Accuracy:	Ancient & Modern 379, Kilburn High Road, London, NW6 7QE Metal Workers Inactive Automatically positioned to the address	A17SE (NW)	873	-	524707 184533
	Contemporary Trad	le Directory Entries				
114	Name: Location: Classification: Status: Positional Accuracy:	Real Ice Linburn House, 342, Kilburn High Road, London, NW6 2QJ Ice Cream Manufacturers & Suppliers Inactive Manually positioned to the address or location	A17NE (NW)	874	-	524736 184558
	Contemporary Trad					
114	Name: Location: Classification: Status:	Silver Star Linburn House, 342, Kilburn High Road, London, NW6 2QJ Printers Inactive Manually positioned to the address or location	A17NE (NW)	874	-	524736 184558
	Contemporary Trad	le Directory Entries				
114	Name: Location: Classification: Status: Positional Accuracy:	24hr Pest & Vermin Control Kilburn High Rd, London, NW6 2QJ Pest & Vermin Control Inactive Manually positioned to the road within the address or location	A17NE (NW)	883	-	524716 184554
	Contemporary Trad	•				
114	Name: Location: Classification: Status: Positional Accuracy:	24 Hour Emergency Electrician Kilburn High Rd, London, NW6 2QJ Electrical Engineers Active Manually positioned within the geographical locality	A17NE (NW)	890	-	524727 184571
	Contemporary Trad	le Directory Entries				
115	Name: Location: Classification: Status:	Spring Fresh Cleaning Services A, 19, Ainsworth Way, London, NW8 0SR Carpet, Curtain & Upholstery Cleaners Inactive Automatically positioned to the address	A14NE (E)	880	-	526170 183869
	Contemporary Trad	**				
116	Name: Location: Classification: Status:	Fresh Milk Supply 14, Blackburn Road, London, NW6 1RZ Dairies Inactive Automatically positioned to the address	A19NW (NE)	883	-	525628 184687

Order Number: 53856922_1_1 Date: 03-Mar-2014 rpr_ec_datasheet v47.0 A Landmark Information Group Service



Page 31 of 44

Map ID		Details	Quadrant Reference (Compass Direction)	Estimated Distance From Site	Contact	NGR
	Contemporary Trad	e Directory Entries				
116	Name: Location: Classification: Status:	Premier Dairies 14, Blackburn Road, London, NW6 1RZ Dairies Inactive Automatically positioned to the address	A19NW (NE)	883	-	525628 184687
	Contemporary Trad	e Directory Entries				
116	Name: Location: Classification: Status:	Builder Depot 14, Blackburn Road, London, NW6 1RZ Builders' Merchants Active Automatically positioned to the address	A19NW (NE)	883	-	525628 184687
	Contemporary Trad	e Directory Entries				
117	Name: Location: Classification: Status: Positional Accuracy:	Finchley Motors Ltd 9-10a, Loveridge Road, London, NW6 2DS Garage Services Active Automatically positioned to the address	A17NE (NW)	889	-	524749 184586
	Contemporary Trad	e Directory Entries				
117	Name: Location: Classification: Status: Positional Accuracy:	Fantastic Carpet Cleaners 63, Loveridge Road, London, NW6 2DR Carpet, Curtain & Upholstery Cleaners Active Automatically positioned to the address	A17NE (NW)	895	-	524751 184594
	Contemporary Trad	e Directory Entries				
117	Name: Location: Classification: Status:	Bristol (Uk) Ltd 12, The Arches, Loveridge Road, London, NW6 2DS Paint Manufacturers Inactive Automatically positioned in the proximity of the address	A17NE (NW)	916	-	524759 184626
	-					
117	Contemporary Trad Name: Location: Classification: Status: Positional Accuracy:	Jensen Wheels 14-17, The Arches, Loveridge Road, London, NW6 2DS Garage Services Inactive Automatically positioned to the address	A17NE (NW)	919	-	524753 184626
	Contemporary Trad					
117	Name: Location: Classification: Status:	Ricolway Autos 20, The Arches, Loveridge Road, LONDON, NW6 2DS Car Body Repairs Active Automatically positioned to the address	A17NE (NW)	919	-	524753 184626
	Contemporary Trad					
118	Name: Location: Classification: Status:	Continental Motors 19, The Arches, Loveridge Road, London, NW6 2DS Garage Services Inactive Automatically positioned in the proximity of the address	A17NE (NW)	891	-	524811 184630
	Contemporary Trad	e Directory Entries				
118	Name: Location: Classification: Status: Positional Accuracy:	Adt Tyres 15 The Arches,Loveridge Rd, London, NW6 2DS Tyre Dealers Inactive Manually positioned to the road within the address or location	A17NE (NW)	901	-	524804 184638
118	Contemporary Trad Name: Location: Classification: Status:	Green Garage 21,Arch,Loveridge Rd, London, NW6 2DS Car Engine Tuning & Diagnostic Services Active	A17NE (NW)	902	-	524794 184632
	-	Manually positioned to the road within the address or location				
119	Contemporary Trad Name: Location: Classification: Status: Positional Accuracy:	Esquire Cleaners 32, Salusbury Road, London, NW6 6NL Dry Cleaners Active Automatically positioned to the address	A7NE (SW)	892	-	524608 183249
	Contemporary Trad					
120	Name: Location: Classification: Status:	Maygrove Plastics Ltd 140a, Maygrove Road, London, NW6 2EP Plastics - Injection Moulding Inactive Automatically positioned to the address	A18NW (N)	897	-	525106 184754



Order Number: 53856922_1_1

Industrial Land Use

Page 32 of 44

Map ID	Details	Quadrant Reference (Compass Direction)	Estimated Distance From Site	Contact	NGR
120	Contemporary Trade Directory Entries Name: Alu-Glass Location: 79 Maygrove Rd, London, NW6 2EG Classification: Cladding Suppliers & Installers Status: Inactive Positional Accuracy: Manually positioned to the road within the address or location	A18NW (N)	918	-	525080 184770
120	Contemporary Trade Directory Entries Name: Disc To Print Location: 25, Liddell Road, London, NW6 2EW Classification: Printers Status: Active Positional Accuracy: Automatically positioned to the address	A18NW (N)	931	-	525130 184793
120	Contemporary Trade Directory Entries Name: Tape House Location: 24, Liddell Road, London, NW6 2EW Classification: Distribution Services Status: Active Positional Accuracy: Manually positioned to the address or location	A18NW (N)	935	-	525122 184795
120	Contemporary Trade Directory Entries Name: Prototype 21 Location: 22-23, Liddell Road, London, NW6 2EW Classification: T-Shirts Status: Inactive Positional Accuracy: Automatically positioned to the address	A18NW (N)	939	-	525109 184797
120	Contemporary Trade Directory Entries Name: Fat Cat International Ltd Location: 20, Liddell Road, London, NW6 2EW Classification: Record, Tape & CD Manufacturers & Wholesalers Status: Inactive Positional Accuracy: Automatically positioned to the address	A18NW (N)	946	-	525092 184801
120	Contemporary Trade Directory Entries Name: German Autocare Location: 14, Liddell Road, London, NW6 2EW Classification: Car Body Repairs Status: Inactive Positional Accuracy: Automatically positioned to the address	A18NW (N)	988	-	525108 184847
120	Contemporary Trade Directory Entries Name: West Hampstead Motors Ltd Location: 15-16, Liddell Road, London, NW6 2EW Classification: Garage Services Status: Active Positional Accuracy: Automatically positioned to the address	A18NW (N)	989	-	525100 184847
120	Contemporary Trade Directory Entries Name: Preference Carriage Co Location: 15-16, Liddell Road, London, NW6 2EW Classification: Car Dealers Status: Inactive Positional Accuracy: Automatically positioned to the address	A18NW (N)	989	-	525100 184847
120	Contemporary Trade Directory Entries Name: West Hampstead Autos Ltd Location: 15-16, Liddell Road, London, NW6 2EW Classification: Garage Services Status: Inactive Positional Accuracy: Automatically positioned to the address	A18NW (N)	989	-	525100 184847
121	Contemporary Trade Directory Entries Name: Iverson Tyres Ltd Location: 159-161, Iverson Road, London, NW6 2RB Classification: Tyre Dealers Status: Active Positional Accuracy: Automatically positioned to the address	A18NE (N)	922	-	525313 184796
122	Contemporary Trade Directory Entries Name: Xero Graphics Location: 29, Liddell Road, London, NW6 2EW Classification: Copying & Duplicating Machines & Supplies Status: Inactive Positional Accuracy: Automatically positioned to the address	A18NW (N)	922	-	525164 184789
122	Contemporary Trade Directory Entries Name: Longevity Textile Location: 28, Liddell Road, London, NW6 2EW Classification: Antiques - Repairing & Restoring Status: Active Positional Accuracy: Automatically positioned to the address	A18NW (N)	925	-	525155 184791



Map ID		Details	Quadrant Reference (Compass Direction)	Estimated Distance From Site	Contact	NGR
123	Location: 4-5, Conclusion: 4-5, Conclusi	Print Ltd oleridge Gardens, London, NW6 3QH 's	A14NE (E)	928	-	526191 184088
123	Classification: Food F Status: Inactiv	nenos oleridge Gardens, London, NW6 3QH Products - Manufacturers	A14NE (E)	928	-	526191 184088
123	Classification: Digital Status: Inactiv	ilent I, 4-5, Coleridge Gardens, London, NW6 3QH Printing	A14NE (E)	928	-	526191 184088
124	Location: Flat 5, Classification: Comm Status: Active	al Cleaning Delivery Western Court, 245, Carlton Vale, London, NW6 5DB ercial Cleaning Services	A7SE (SW)	932	-	524818 183031
125	Location: 358, K Classification: Packa Status: Inactiv	raz Box ilburn High Road, London, NW6 2QH ging & Wrapping Equipment & Supplies	A17NE (NW)	933	-	524701 184605
125	Location: 4, May Classification: Cleani Status: Active	ng Services Kilburn grove Road, London, NW6 2EB ng Services - Domestic	A17NE (NW)	971	-	524708 184657
125	Classification: Printer Status: Inactiv	int int sygrove Road, London, NW6 2EB s	A17NE (NW)	973	-	524696 184652
125	Location: 9, May Classification: Garag Inaction	nead Ltd grove Road, LONDON, NW6 2EE e Services	A17NE (NW)	996	-	524714 184692
125	Classification: Garag Status: Active	nead grove Rd, London, NW6 2EE e Services	A17NE (NW)	996	-	524714 184692
126	Classification: Copyin Status: Active	o Ltd llege Parade, Salusbury Road, London, NW6 6RL ng & Duplicating Services	A12NW (W)	940	-	524321 183878
126	Location: 18, Co Classification: Distrib Status: Inactiv	tribution Ltd illege Parade, Salusbury Road, London, NW6 6RL ution Services	A12NW (W)	940	-	524321 183878
127	Contemporary Trade Directors Name: Flower Location: Mayor Classification: Clothir Status: Inactive Inactiv	tory Entries Grove Ltd ove Rd, London, NW6 2EG g & Fabrics - Manufacturers	A18NW (N)	949	-	524994 184778



Order Number: 53856922_1_1

Industrial Land Use

Page 34 of 44

Map ID		Details	Quadrant Reference (Compass Direction)	Estimated Distance From Site	Contact	NGR
128	Contemporary Trad Name: Location: Classification: Status: Positional Accuracy:	e Directory Entries German Auto Care 1-2, Liddell Road, London, NW6 2EW Garage Services Inactive Automatically positioned to the address	A18NW (N)	950	-	525223 184823
128	Contemporary Trad Name: Location: Classification: Status: Positional Accuracy:	e Directory Entries German Autocare 1-2, Liddell Road, London, NW6 2EW Garage Services Inactive Automatically positioned to the address	A18NW (N)	950	-	525223 184823
128	Contemporary Trad Name: Location: Classification: Status: Positional Accuracy:	e Directory Entries German Autocare 1-2, Liddell Road, London, NW6 2EW Garage Services Inactive Automatically positioned to the address	A18NW (N)	950	-	525223 184823
128	Contemporary Trad Name: Location: Classification: Status: Positional Accuracy:	e Directory Entries German Autocare 1-2, Liddell Road, London, NW6 2EW Car Body Repairs Active Automatically positioned to the address	A18NW (N)	950	-	525223 184823
129	Contemporary Trad Name: Location: Classification: Status: Positional Accuracy:	e Directory Entries Mercedes Benz Blackburn Road, London, NW6 1RZ Car Dealers Inactive Automatically positioned to the address	A19NW (NE)	954	-	525655 184753
130	Contemporary Trad Name: Location: Classification: Status: Positional Accuracy:	e Directory Entries Steve Lots 28, Summerfield Avenue, London, NW6 6JY Chemists' & Pharmacists' Suppliers & Wholesalers Inactive Automatically positioned to the address	A7NW (SW)	957	-	524462 183330
131	Contemporary Trad Name: Location: Classification: Status: Positional Accuracy:	e Directory Entries Apollo Printers Ltd Times House, 50, Claremont Road, London, W9 3DZ Printers Inactive Manually positioned to the address or location	A7SE (SW)	969	-	524607 183139
132	Contemporary Trad Name: Location: Classification: Status: Positional Accuracy:	e Directory Entries Blue Tunnel Ltd C, 119, Rowley Way, London, NW8 0SP Distribution Services Inactive Automatically positioned to the address	A14NE (E)	977	-	526258 183993
133	Contemporary Trad Name: Location: Classification: Status: Positional Accuracy:	e Directory Entries Chamber International Ltd 79, Maygrove Road, LONDON, NW6 2EG Foundries Inactive Automatically positioned to the address	A18NW (N)	978	-	525030 184820
134	Contemporary Trad Name: Location: Classification: Status: Positional Accuracy:	e Directory Entries Alan Day 277, Finchley Road, London, NW3 6LT Commercial Vehicle Dealers Active Automatically positioned to the address	A19NW (NE)	979	-	525774 184721
134	Contemporary Trad Name: Location: Classification: Status:		A19NW (NE)	979	-	525774 184721
135	Contemporary Trad Name: Location: Classification: Status: Positional Accuracy:	e Directory Entries Volkswagon Audi Garages 11, Liddell Road, London, NW6 2EW Garage Services Active Automatically positioned to the address	A18NW (N)	980	-	525133 184842



Page 35 of 44

Map ID	Details	Quadrant Reference (Compass Direction)	Estimated Distance From Site	Contact	NGR
135	Contemporary Trade Directory Entries Name: Leonardo Leone Location: 12, Liddell Road, London, NW6 2EW Classification: Antiques - Repairing & Restoring Status: Inactive Positional Accuracy: Automatically positioned to the address	A18NW (N)	981	-	525125 184842
136	Contemporary Trade Directory Entries Name: Eurotrade International Location: Coleridge Gdns, London, NW6 3QH Classification: Telecommunications Equipment & Systems Status: Inactive Positional Accuracy: Manually positioned within the geographical locality	A14NE (E)	984	-	526242 184114
136	Contemporary Trade Directory Entries Name: Swiss Cleaner Location: 13, Fairhazel Gardens, London, NW6 3QE Classification: Dry Cleaners Status: Active Positional Accuracy: Automatically positioned to the address	A14NE (E)	985	-	526237 184135
136	Contemporary Trade Directory Entries Name: Jacques Bouvier Ltd Location: 4-5, Coleridge Gardens, London, NW6 3QH Classification: Leather Merchants & Wholesalers Status: Inactive Positional Accuracy: Automatically positioned in the proximity of the address	A14NE (E)	986	-	526244 184115
136	Contemporary Trade Directory Entries Name: Jean Patou Ltd Location: 3, Coleridge Gardens, London, NW6 3QH Classification: Perfume Suppliers Status: Inactive Positional Accuracy: Automatically positioned in the proximity of the address	A14NE (E)	986	-	526244 184114
136	Contemporary Trade Directory Entries Name: Maurice Douek Ltd Location: 3, Coleridge Gardens, London, NW6 3QH Classification: Perfume Suppliers Status: Inactive Positional Accuracy: Automatically positioned in the proximity of the address	A14NE (E)	986	-	526244 184114
137	Contemporary Trade Directory Entries Name: Maygrove Location: 59, Maygrove Road, London, NW6 2EE Classification: Mot Testing Centres Status: Inactive Positional Accuracy: Automatically positioned to the address	A17NE (NW)	986	-	524891 184779
137	Contemporary Trade Directory Entries Name: Maygrove Motors Location: 59, Maygrove Road, London, NW6 2EE Classification: Mot Testing Centres Status: Inactive Positional Accuracy: Automatically positioned to the address	A17NE (NW)	986	-	524891 184779
138	Contemporary Trade Directory Entries Name: S L M Consultants Location: 38, Fairhazel Gardens, London, NW6 3SJ Classification: Testing, Inspection & Calibration Equipment Manufacturers Status: Inactive Positional Accuracy: Automatically positioned to the address	A19SE (NE)	991	-	526176 184308
139	Contemporary Trade Directory Entries Name: Branded Appliances Location: 350, Kilburn Lane, London, W9 3EF Classification: Domestic Appliances - Servicing, Repairs & Parts Status: Active Positional Accuracy: Automatically positioned to the address	A7SE (SW)	993	-	524660 183063
140	Contemporary Trade Directory Entries Name: S Znozi Location: 167, Fernhead Road, London, W9 3ED Classification: Laundries & Launderettes Status: Inactive Positional Accuracy: Automatically positioned to the address	A7SE (SW)	996	-	524782 182978

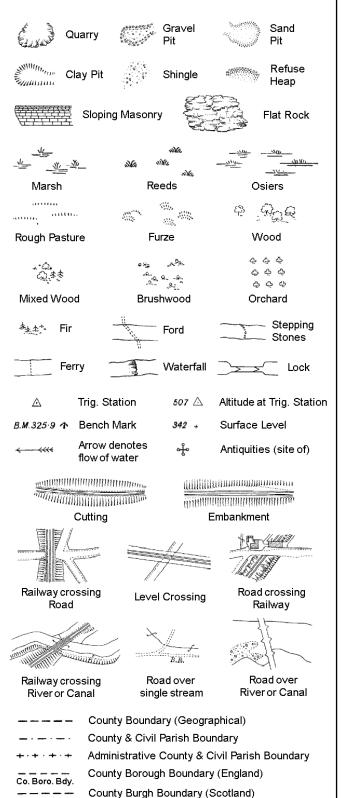


Page 36 of 44

Map ID		Details	Quadrant Reference (Compass Direction)	Estimated Distance From Site	Contact	NGR
	Fuel Station Entries					
141	Name: Location: Brand: Premises Type: Status: Positional Accuracy:	Gibbs Garages 19-25 Willesden Lane, Kilburn, LONDON, NW6 7RD Obsolete Not Applicable Obsolete Automatically positioned to the address	A12NE (W)	373	-	524910 183985
	Fuel Station Entries	}				
142	Name: Location: Brand: Premises Type: Status: Positional Accuracy:	Kilburn Service Station 100, Willesden Lane, Torbay Road, Kilburn,, LONDON, Greater London, NW6 7TW Obsolete Not Applicable Obsolete Automatically positioned to the address	A12NE (W)	560	-	524714 183977
	Fuel Station Entries	1				
143	Name: Location: Brand: Premises Type: Status: Positional Accuracy:	Star Carlton Vale 182-192, Carlton Vale, Kilburn,, LONDON, Greater London, NW6 5EU Texaco Not Applicable Obsolete Manually positioned to the address or location	A8SW (S)	819	-	525038 183061
	Fuel Station Entries	1				
144	Name: Location: Brand: Premises Type: Status: Positional Accuracy:	Shell Kilburn 409, Kilburn High Road, London, NW6 7QE Shell Petrol Station Open Manually positioned to the address or location	A17NE (NW)	968	-	524633 184595

Historical Mapping Legends

Ordnance Survey County Series and Ordnance Survey Plan 1:2,500



Police Call Box

Telephone Call Box

Signal Post

Pump

Sluice

Spring

Trough

Well

S.P

T.C.B

Sl.

 T_T

Co. Burgh Bdy.

Bridle Road

Foot Bridge

Mile Stone

M.P.M.R. Mooring Post or Ring

Electricity Pylor

Guide Post or Board

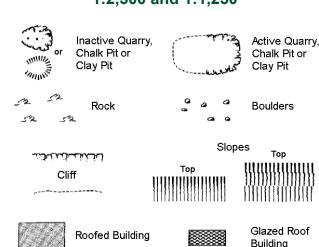
B.R.

E.P

F.B.

M.S

Supply of Unpublished Survey Information 1:2,500 and 1:1,250



Sloping Archway Masonry Non-Coniferous Tree Coniferous Tree (surveyed) (surveyed) Non-Coniferous Trees Coniferous Trees ಟ್ಟಿಟ್ಟ (not surveyed)

(not surveyed) Ç o Scrub Orchard Bracken డ్తి Marsh, Coppice, Reeds Saltings Rough Culvert ш_и Heath Grassland Direction Bench Antiquity of water flow (site of) Electricity Triangulation Cave

Electricity Transmission Line County Boundary (Geographical)

Entrance

County & Civil Parish Boundary Civil Parish Boundary Admin. County or County Bor. Boundary L B Bdy London Borough Boundary Symbol marking point where boundary mereing changes

вн	Beer House	Р	Pillar, Pole or Post
BP, BS	Boundary Post or Stone	PO	Post Office
Cn, C	Capstan, Crane	PC	Public Convenience
Chy	Chimney	PH	Public House
D Fn	Drinking Fountain	Pp	Pump
EIP	Electricity Pillar or Post	SB, S Br	Signal Box or Bridge
FAP	Fire Alarm Pillar	SP, SL	Signal Post or Light
FB	Foot Bridge	Spr	Spring
GP	Guide Post	Tk	Tank or Track
Н	Hydrant or Hydraulic	TCB	Telephone Call Box
LC	Level Crossing	TCP	Telephone Call Post
MH	Manhole	Tr	Trough
MP	Mile Post or Mooring Post	WrPt,WrT	Water Point, Water Tap
MS	Mile Stone	W	Well
NTL	Normal Tidal Limit	Wd Pp	Wind Pump

FΒ

GVC

MP, MS

Fn/DFn

Filter Bed

Gas Governer

Guide Post

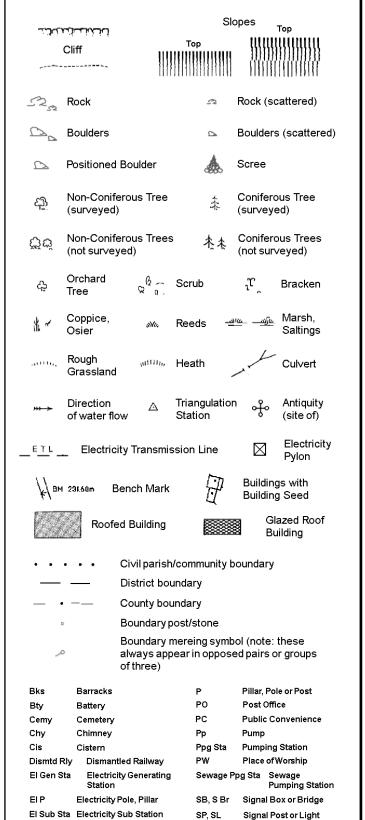
Manhole

Fountain / Drinking Ftn.

Gas Valve Compound

Mile Post or Mile Stone

Ordnance Survey Plan, Additional SIMs and Large-Scale National Grid Data 1:2,500 and 1:1,250



Spr

Tr

Wd Pp

Wks

Spring

Trough

Wind Pump

Wr Pt. Wr T Water Point, Water Tap

Works (building or area)

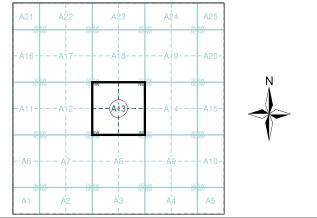
Tank or Track



Historical Mapping & Photography included:

Mapping Type	Scale	Date	Pg
London	1:2,500	1870 - 1880	2
London	1:2,500	1896	3
London	1:2,500	1915	4
London	1:2,500	1935 - 1936	5
Historical Aerial Photography	1:1,250	1946 - 1947	6
Ordnance Survey Plan	1:1,250	1954 - 1955	7
Additional SIMs	1:1,250	1954 - 1978	8
Ordnance Survey Plan	1:2,500	1955	9
Additional SIMs	1:2,500	1955	10
Ordnance Survey Plan	1:1,250	1966 - 1976	11
Ordnance Survey Plan	1:2,500	1970	12
Ordnance Survey Plan	1:1,250	1972	13
Supply of Unpublished Survey Information	1:1,250	1973	14
Additional SIMs	1:1,250	1990	15
Large-Scale National Grid Data	1:1,250	1991	16
Large-Scale National Grid Data	1:1,250	1994 - 1995	17

Historical Map - Segment A13



Order Details

53856922_1_1 Order Number: J14053 Customer Ref: National Grid Reference: 525280, 183860

Slice

Site Area (Ha): 0.05 Search Buffer (m): 100

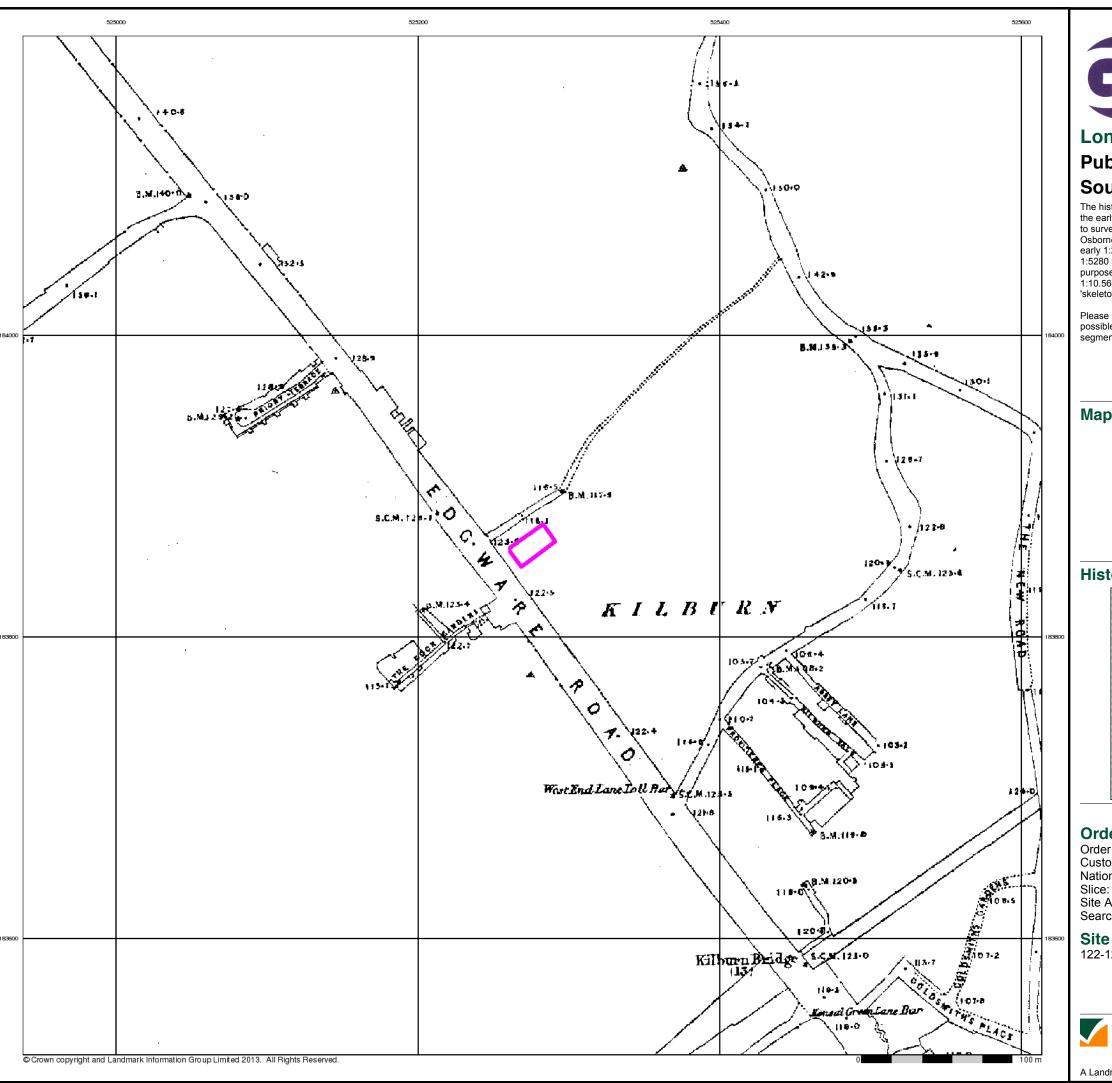
Site Details

122-126 Kilburn High Road, LONDON, NW6 4HY



0844 844 9952 0844 844 9951

A Landmark Information Group Service v47.0 03-Mar-2014 Page 1 of 17






Published 1850 Source map scale - 1:5,280

The historical town plans shown derive from Ordnance Survey mapping from the early to mid 1850s. The 1:2640 scale was introduced in the early 1850s, to survey districts covered by the Local Boards of Health and for a map of the Osborne Estate of Queen Victoria. The general style is similar to that of the early 1:2500s published shortly afterwards.

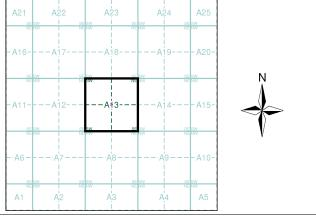
1:5280 scale was surveyed shortly afterwards in the mid 1850s as general purpose mapping with a standard of content similar to the more contemporary 1:10.560 mapping. The scale was also used for a reduction of the 1:1056 'skeleton survey' of London that was undertaken between 1848 and 1850.

Please note: Due to the partial coverage of Historical Town Plans, it is possible that not all segments within an order will contain mapping. Only the segments that have Town Plan coverage will be generated.

Map Name(s) and Date(s)



Historical Town Plan - Segment A13



Order Details

Order Number: 53856922_1_1
Customer Ref: J14053
National Grid Reference: 525280, 183860

ice:

Site Area (Ha): 0.05 Search Buffer (m): 0

Site Details

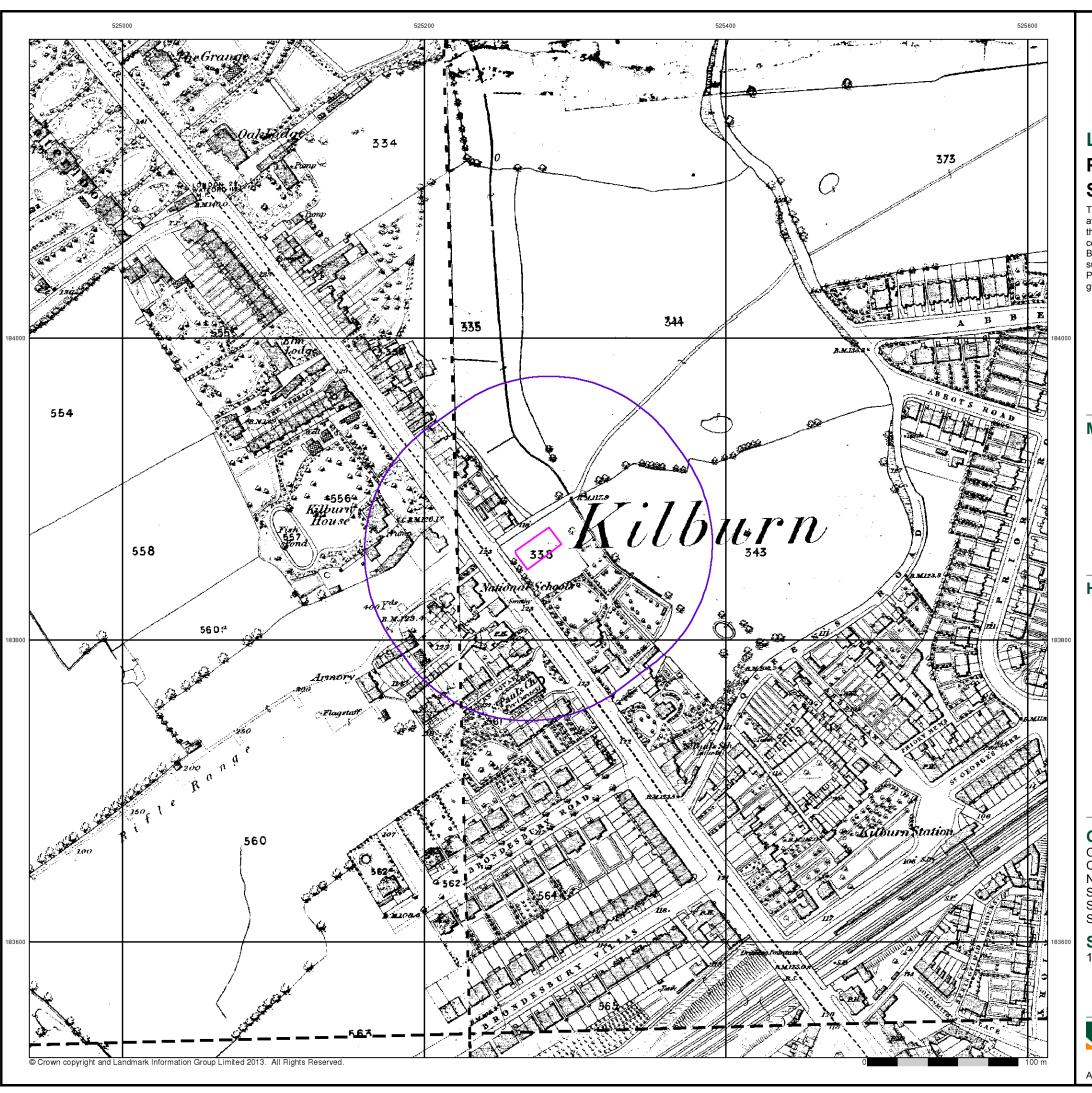
122-126 Kilburn High Road, LONDON, NW6 4HY

Α



l: 0844 844 9952 x: 0844 844 9951 eb: www.envirocheck

A Landmark Information Group Service v47.0 03-Mar-2014 Page 1 of 1






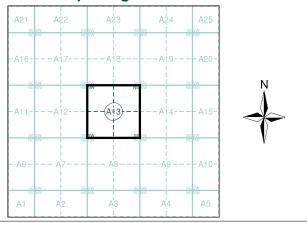
Published 1870 - 1880 Source map scale - 1:2,500

The historical maps shown were reproduced from maps predominantly held at the scale adopted for England, Wales and Scotland in the 1840's. In 1854 the 1:2,500 scale was adopted for mapping urban areas and by 1896 it covered the whole of what were considered to be the cultivated parts of Great Britain. The published date given below is often some years later than the surveyed date. Before 1938, all OS maps were based on the Cassini Projection, with independent surveys of a single county or group of counties, giving rise to significant inaccuracies in outlying areas.

Map Name(s) and Date(s)



Historical Map - Segment A13



Order Details

53856922_1_1 J14053 Order Number: **Customer Ref:** National Grid Reference: 525280, 183860

Slice:

Site Area (Ha): Search Buffer (m): 0.05 100

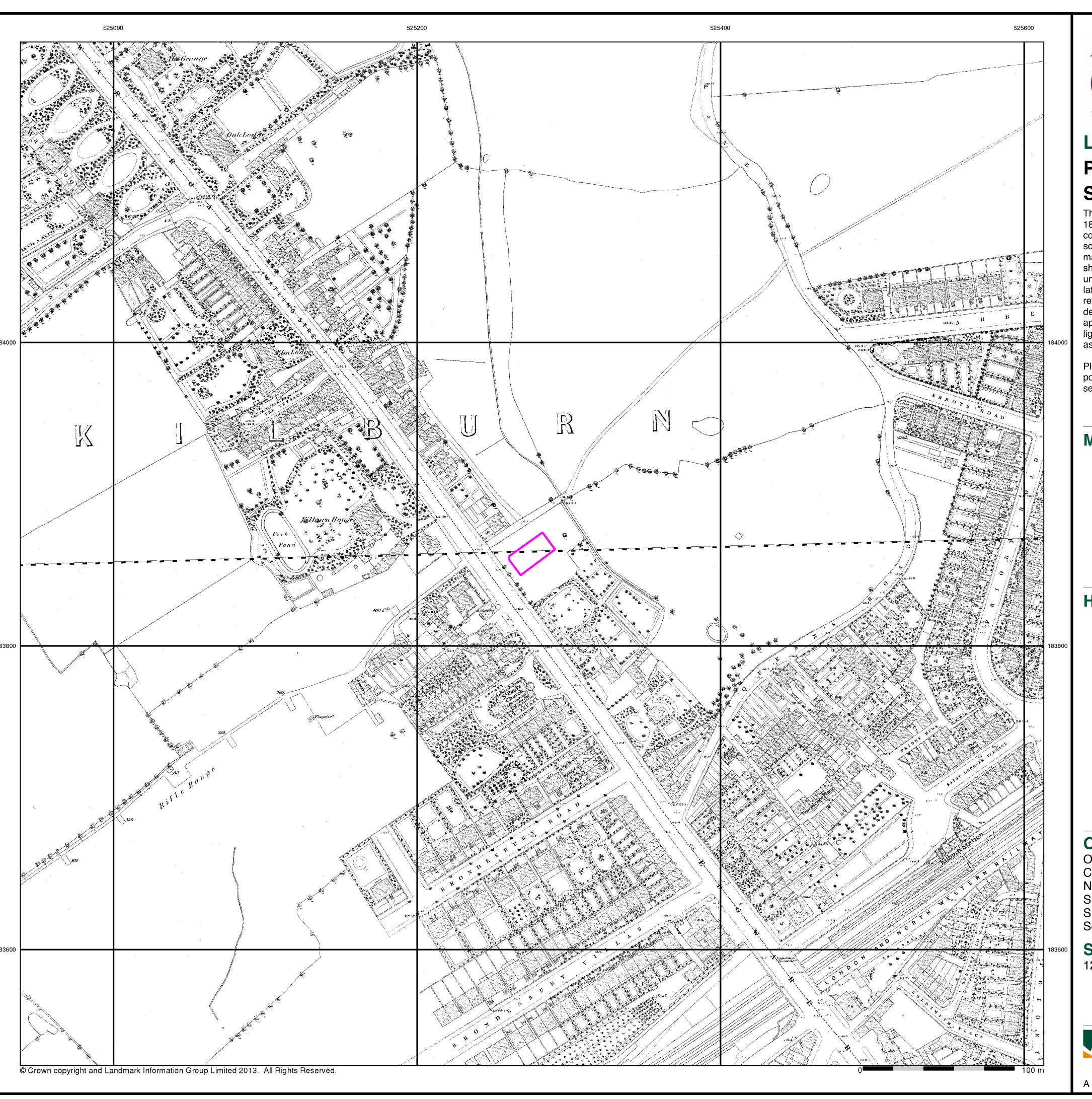
Site Details

122-126 Kilburn High Road, LONDON, NW6 4HY



0844 844 9952 0844 844 9951 www.envirocheck.co.uk

A Landmark Information Group Service v47.0 03-Mar-2014 Page 2 of 17






Published 1871 - 1872 Source map scale - 1:1,056

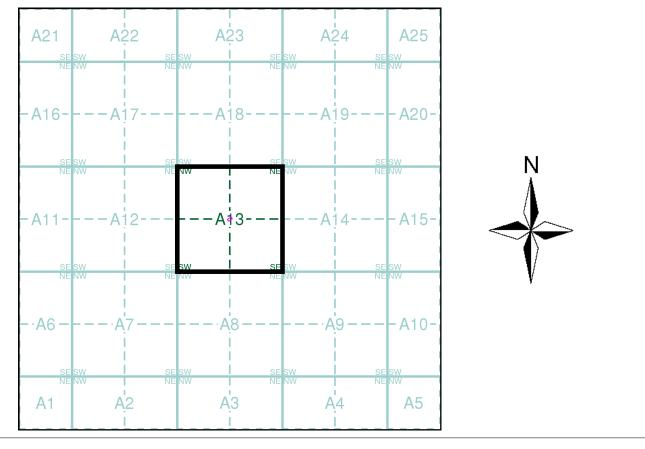
The 1:1056 scale of Ordnance Survey mapping was adopted from Ireland in 1848 and was used to survey towns with a population of over 4000, plus county towns of lesser population, in those counties mapped at the six-inch scale in 1841-55. The scale was the largest scale at which London was mapped by the Ordnance Survey and a 'skeleton' survey of the capital, showing little more than streets, street names, frontages and altitudes, was undertaken between 1848 and 1850. The majority of the 1:1056 surveys were later replaced by 1:500 surveys; although almost all the remainder were revised at this scale, sometimes more than once before 1895. The type of detail shown on the 1:1056 scale is broadly similar to that on 1:500; the apparent omission of minor details such as sewer access points and street lights may be as much a reflection of the generally earlier date of these plans, as of the specification of the map.

Please note: Due to the partial coverage of Historical Town Plans, it is possible that not all segments within an order will contain mapping. Only the segments that have Town Plan coverage will be generated.

Map Name(s) and Date(s)



Historical Town Plan - Segment A13



Order Details

Order Number: 53856922_1_1 J14053 Customer Ref: National Grid Reference: 525280, 183860

Slice:

Site Area (Ha): Search Buffer (m):

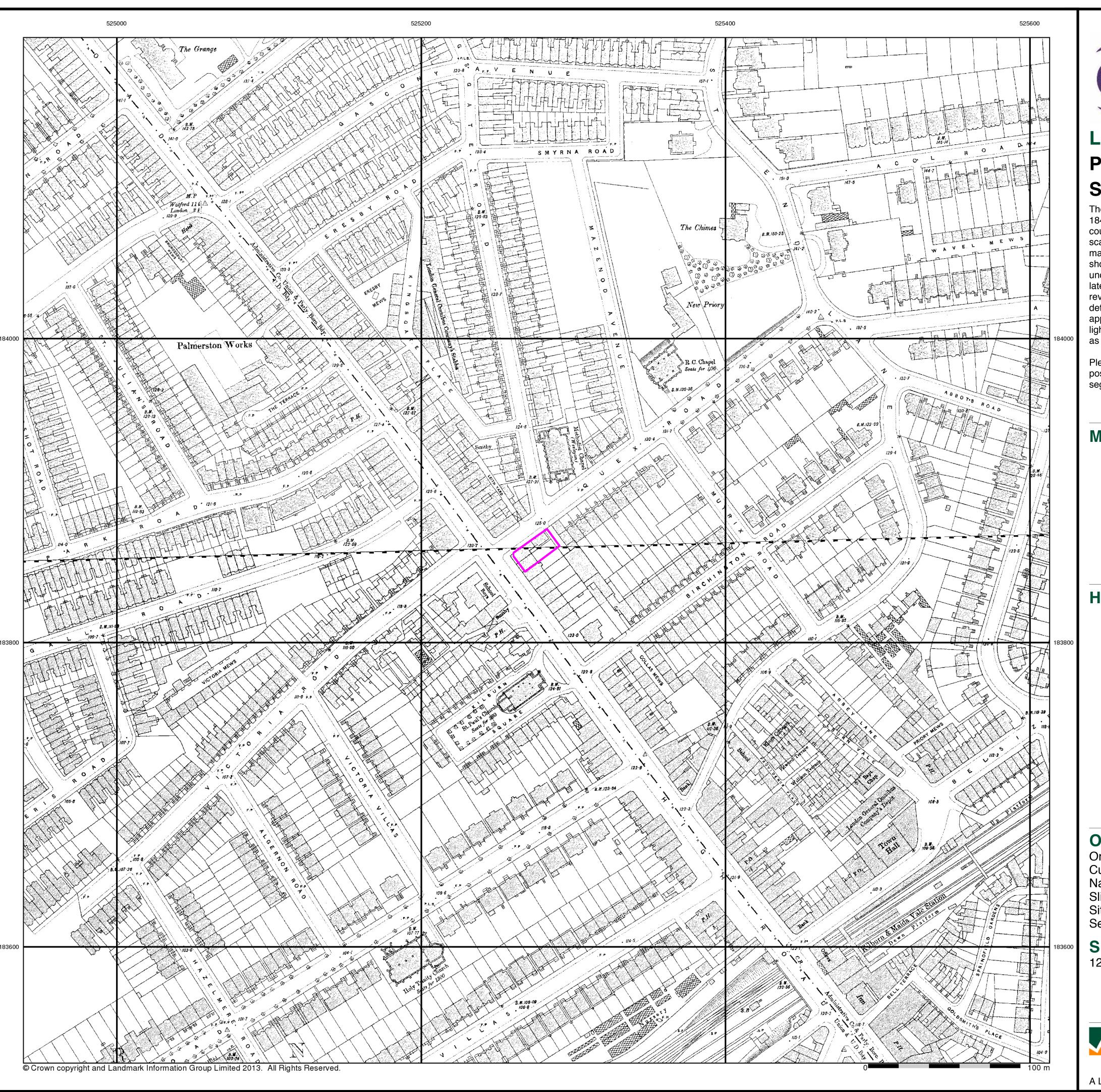
Site Details

122-126 Kilburn High Road, LONDON, NW6 4HY



Page 1 of 3

A Landmark Information Group Service v47.0 03-Mar-2014






Published 1894 - 1895 Source map scale - 1:1,056

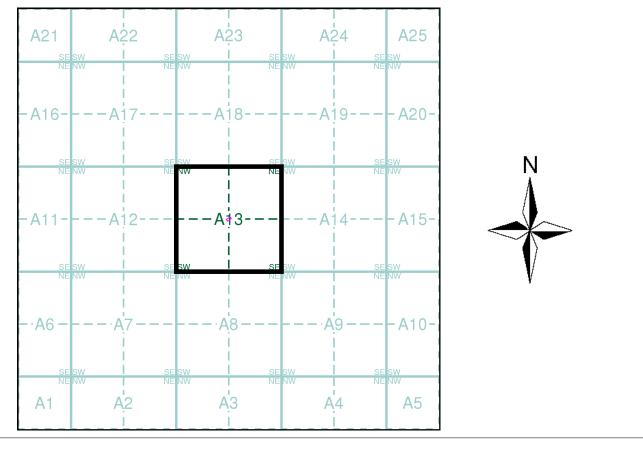
The 1:1056 scale of Ordnance Survey mapping was adopted from Ireland in 1848 and was used to survey towns with a population of over 4000, plus county towns of lesser population, in those counties mapped at the six-inch scale in 1841-55. The scale was the largest scale at which London was mapped by the Ordnance Survey and a 'skeleton' survey of the capital, showing little more than streets, street names, frontages and altitudes, was undertaken between 1848 and 1850. The majority of the 1:1056 surveys were later replaced by 1:500 surveys; although almost all the remainder were revised at this scale, sometimes more than once before 1895. The type of detail shown on the 1:1056 scale is broadly similar to that on 1:500; the apparent omission of minor details such as sewer access points and street lights may be as much a reflection of the generally earlier date of these plans, as of the specification of the map.

Please note: Due to the partial coverage of Historical Town Plans, it is possible that not all segments within an order will contain mapping. Only the segments that have Town Plan coverage will be generated.

Map Name(s) and Date(s)



Historical Town Plan - Segment A13



Order Details

Order Number: 53856922_1_1 J14053 Customer Ref: National Grid Reference: 525280, 183860

Slice:

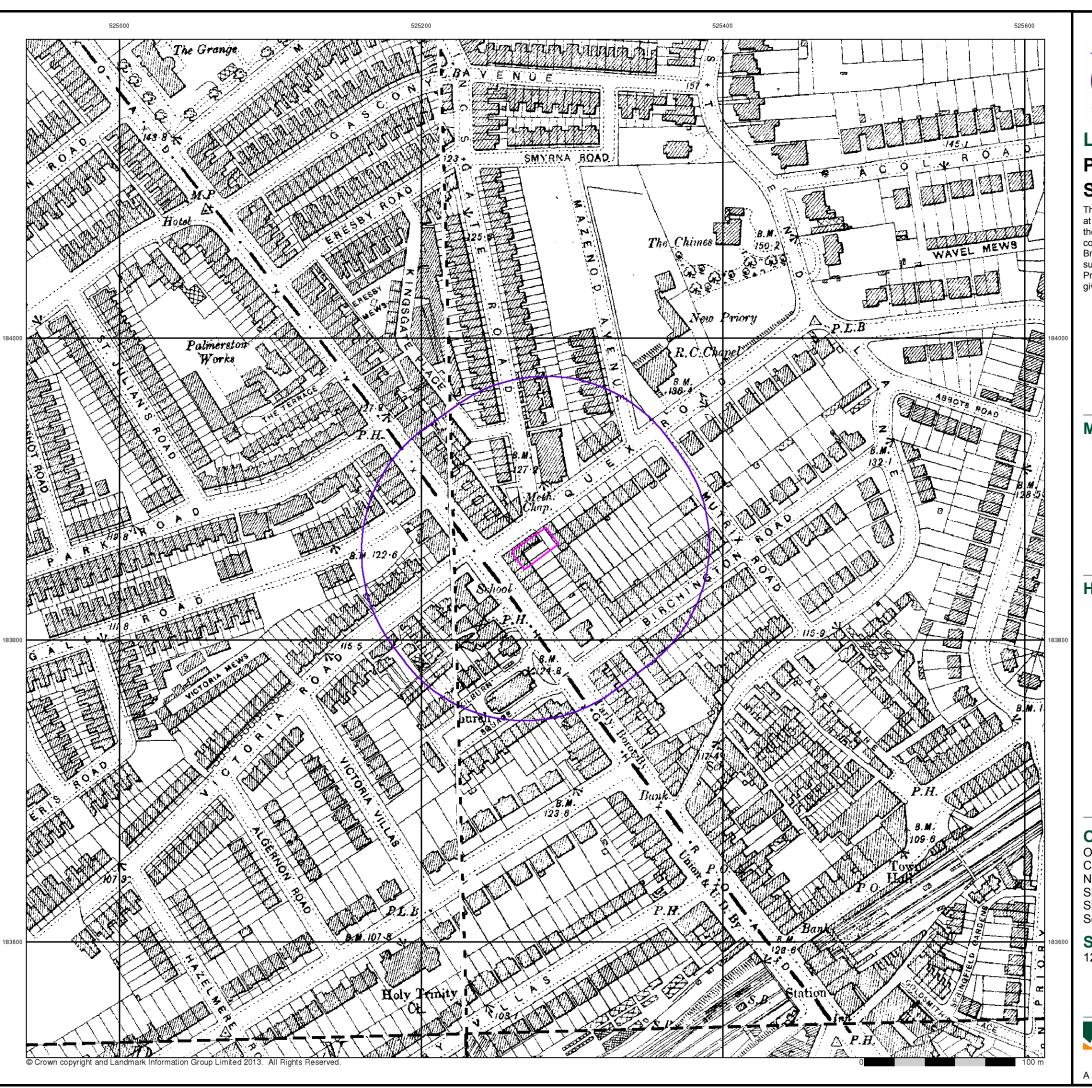
Site Area (Ha): Search Buffer (m):

Site Details

122-126 Kilburn High Road, LONDON, NW6 4HY



Page 2 of 3






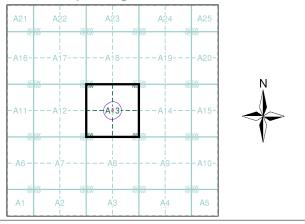
Published 1896 Source map scale - 1:2,500

The historical maps shown were reproduced from maps predominantly held at the scale adopted for England, Wales and Scotland in the 1840's. In 1854 the 1:2,500 scale was adopted for mapping urban areas and by 1896 it covered the whole of what were considered to be the cultivated parts of Great Britain. The published date given below is often some years later than the surveyed date. Before 1938, all OS maps were based on the Cassini Projection, with independent surveys of a single county or group of counties, giving rise to significant inaccuracies in outlying areas.

Map Name(s) and Date(s)



Historical Map - Segment A13



Order Details

53856922_1_1 J14053 Order Number: Customer Ref: National Grid Reference: 525280, 183860

Slice:

Site Area (Ha): Search Buffer (m): 0.05 100

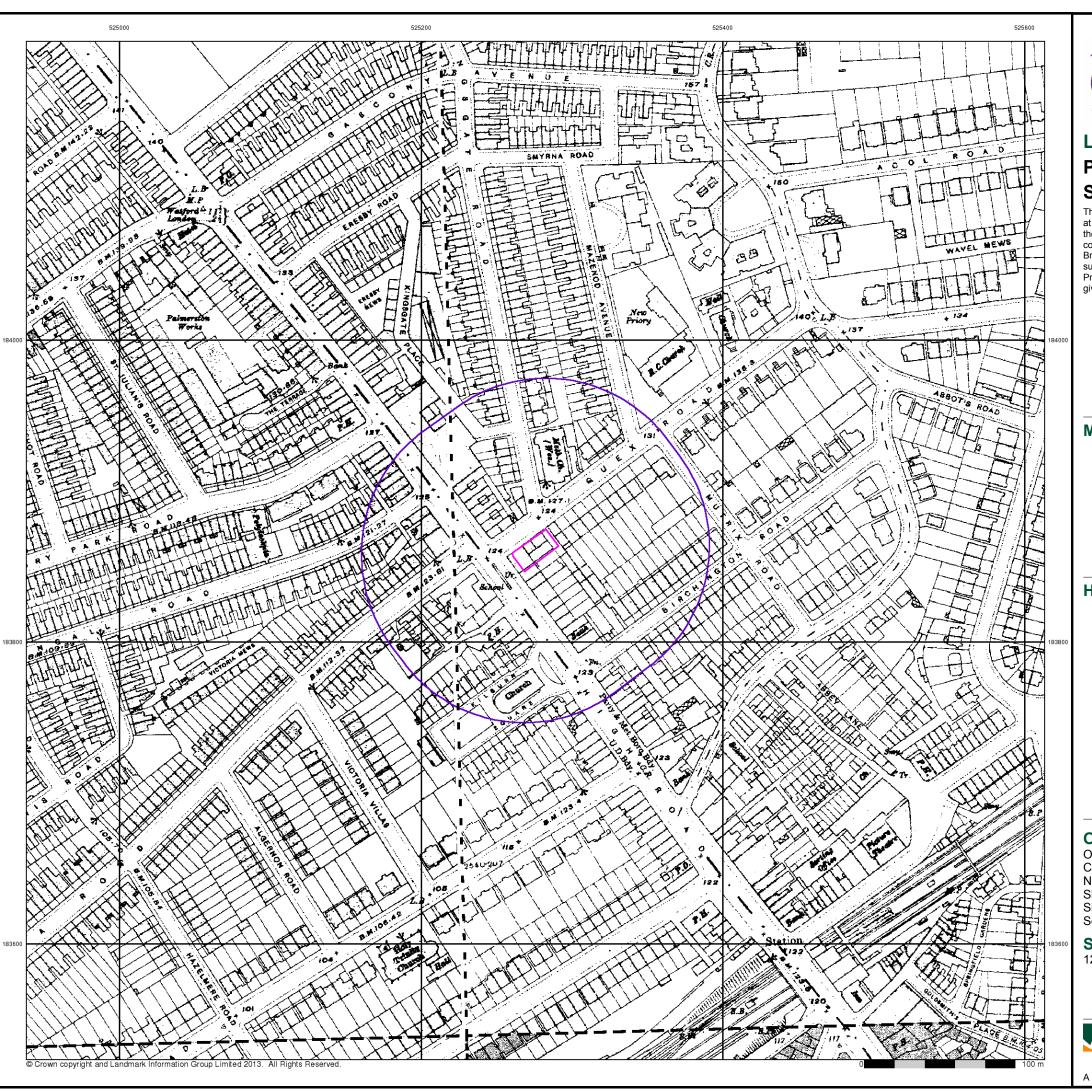
Site Details

122-126 Kilburn High Road, LONDON, NW6 4HY



0844 844 9952 0844 844 9951 www.envirocheck.co.uk

A Landmark Information Group Service v47.0 03-Mar-2014 Page 3 of 17






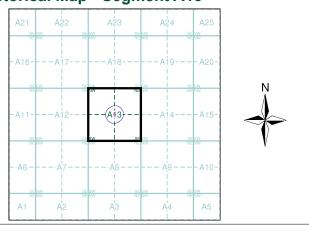
Published 1915 Source map scale - 1:2,500

The historical maps shown were reproduced from maps predominantly held at the scale adopted for England, Wales and Scotland in the 1840's. In 1854 the 1:2,500 scale was adopted for mapping urban areas and by 1896 it covered the whole of what were considered to be the cultivated parts of Great Britain. The published date given below is often some years later than the surveyed date. Before 1938, all OS maps were based on the Cassini Projection, with independent surveys of a single county or group of counties, giving rise to significant inaccuracies in outlying areas.

Map Name(s) and Date(s)



Historical Map - Segment A13



Order Details

Order Number: 53856922_1_1 Customer Ref: J14053 National Grid Reference: 525280, 183860

Slice:

Site Area (Ha): 0.05 Search Buffer (m): 100

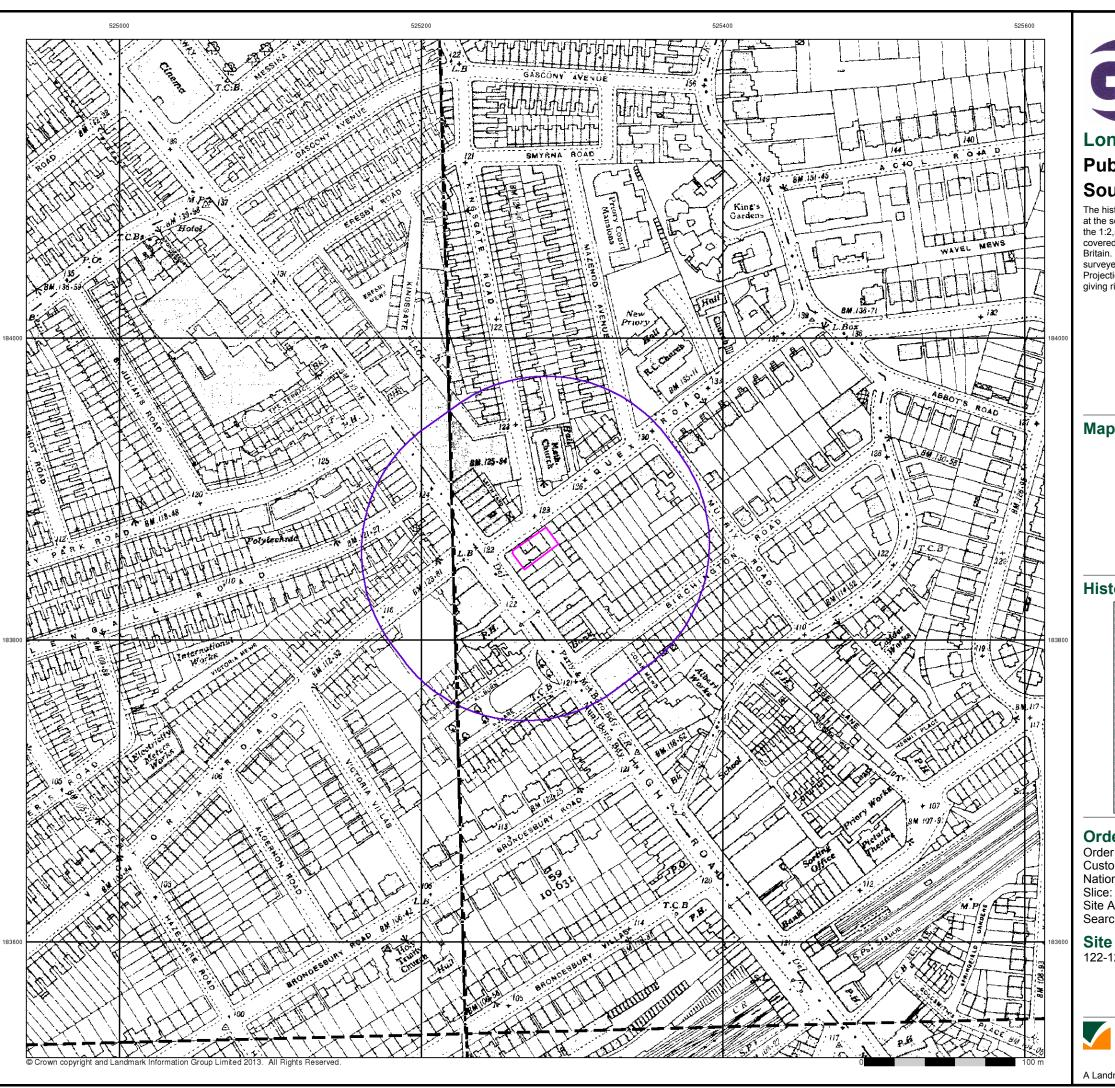
Site Details

122-126 Kilburn High Road, LONDON, NW6 4HY



el: 0844 844 9952 lx: 0844 844 9951 eb: www.envirocheck.co.uk

A Landmark Information Group Service v47.0 03-Mar-2014 Page 4 of 17






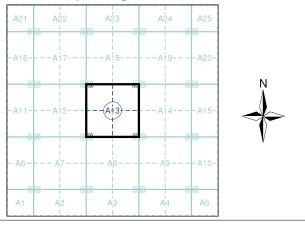
Published 1935 - 1936 Source map scale - 1:2,500

The historical maps shown were reproduced from maps predominantly held at the scale adopted for England, Wales and Scotland in the 1840's. In 1854 the 1:2,500 scale was adopted for mapping urban areas and by 1896 it covered the whole of what were considered to be the cultivated parts of Great Britain. The published date given below is often some years later than the surveyed date. Before 1938, all OS maps were based on the Cassini Projection, with independent surveys of a single county or group of counties, giving rise to significant inaccuracies in outlying areas.

Map Name(s) and Date(s)



Historical Map - Segment A13



Order Details

Order Number: 53856922_1_1 J14053 Customer Ref: National Grid Reference: 525280, 183860

Site Area (Ha): Search Buffer (m): 0.05 100

Site Details

122-126 Kilburn High Road, LONDON, NW6 4HY



0844 844 9952 0844 844 9951 www.envirocheck.co.uk

A Landmark Information Group Service v47.0 03-Mar-2014 Page 5 of 17