




SITE CONTEXT PHOTOGRAPH 16: VIEW FROM ARKWRIGHT ROAD, LOOKING NORTH Distance: 113m



SITE CONTEXT PHOTOGRAPH 17: VIEW FROM ARKWRIGHT ROAD JUNCTION WITH ELLERDALE ROAD, LOOKING NORTH Distance: 165m

Elevation: 95m AOD



SITE CONTEXT PHOTOGRAPH 18: VIEW FROM ARKWRIGHT ROAD JUNCTION WITH FROGNAL, LOOKING NORTH-EAST Distance: 299m Elevation: 80m AOD

Devonshire House Preparatory School



DATE TAKEN: JUNE 2014

RECOMMENDED VIEWING DISTANCE: 20CM @A1

SITE CONTEXT PHOTOGRAPHS: 16 - 18

ARTHUR WEST HOUSE FITZJOHN'S AVENUE



SITE CONTEXT PHOTOGRAPH 19: VIEW FROM ARKWRIGHT ROAD, IN THE VICINITY OF JUNCTION WITH FINCHLEY ROAD, LOOKING NORTH-EAST Distance: 461m Elevation: 69m AOD



SITE CONTEXT PHOTOGRAPH 20: VIEW FROM CAR PARK OF FINCHLEY ROAD O2 CENTRE, LOOKING NORTH-EAST Distance: 900m Elevation: 49m AOD



SITE CONTEXT PHOTOGRAPH 21: VIEW FROM BRIDGE OVER THAMESLINK RAIL LINE IN WEST HAMPSTEAD, LOOKING NORTH EAST Distance: 1.12km Elevation: 54m AOD





DATE TAKEN: JUNE 2014

RECOMMENDED VIEWING DISTANCE: 20CM @A1

SITE CONTEXT PHOTOGRAPHS: 19 - 21

ARTHUR WEST HOUSE FITZJOHN'S AVENUE



SITE CONTEXT PHOTOGRAPH 12: VIEW FROM FITZJOHN'S AVENUE, LOOKING SOUTH



ACTUAL SIZE EXTRACT: RECOMMENDED VIEWING DISTANCE @A3 300MM




DATE TAKEN: JUNE 2014

PROJECT NUMBER: 23671


ARTHUR WEST HOUSE FITZJOHN'S AVENUE







SITE CONTEXT PHOTOGRAPH 22: VIEW FROM BRIDGE OVER THAMESLINK RAIL LINE IN WEST HAMPSTEAD, LOOKING NORTH EAST



ACTUAL SIZE EXTRACT: RECOMMENDED VIEWING DISTANCE @A3 300MM

ARTHUR WEST HOUSE FITZJOHN'S AVENUE

SITE CONTEXT PHOTOGRAPH: 12 DATE TAKEN: JUNE 2014

PROJECT NUMBER: 23671

