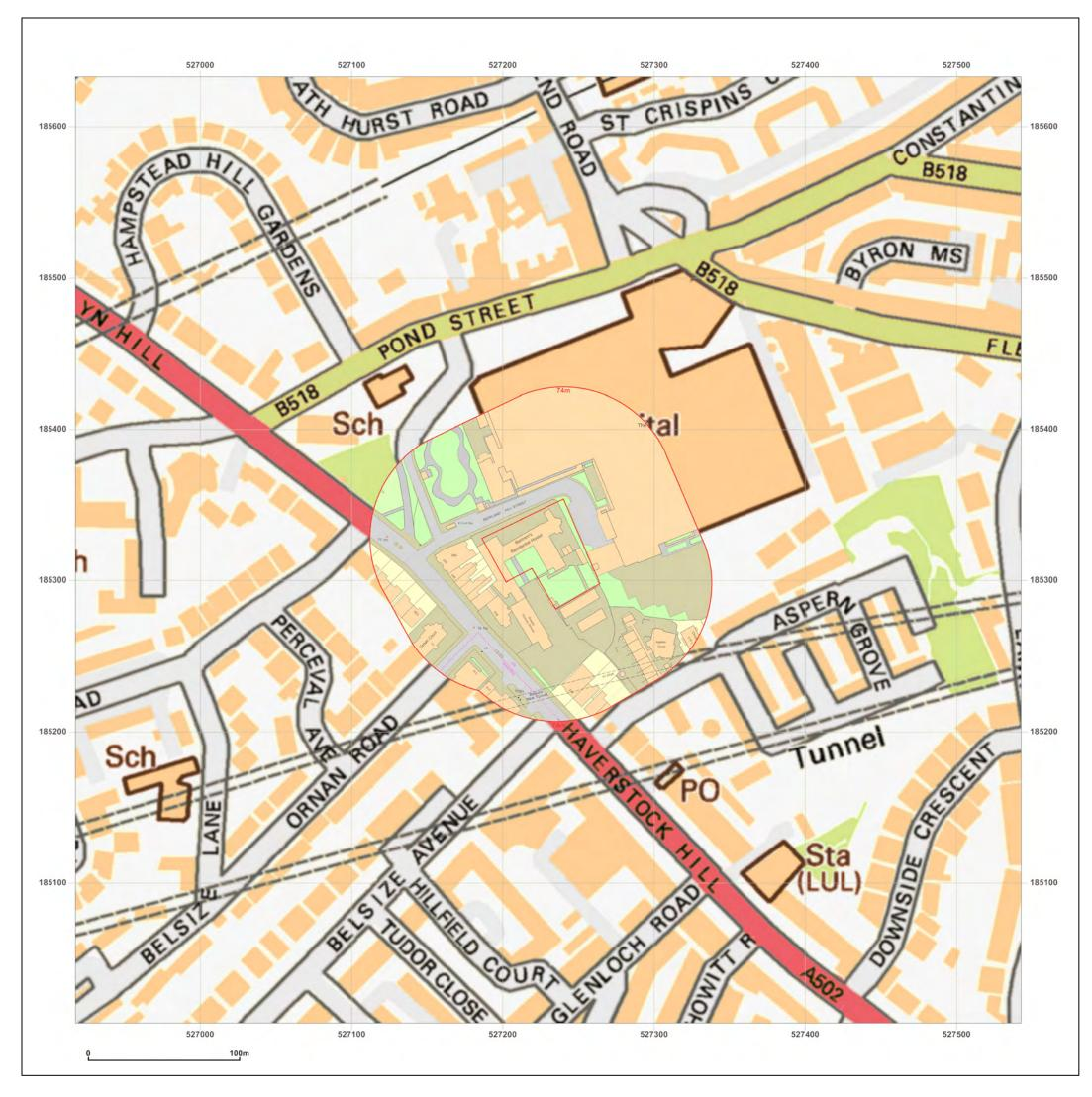
APPENDIX B

GroundSure GeoInsight and EnviroInsight


reports and historical maps





Client Ref: Report Ref: Grid Ref:	CG/08753/JJM01 CGL01-1325239 527230, 185320
Map Name:	MasterMap
Map date:	2012
Scale:	1:1,250

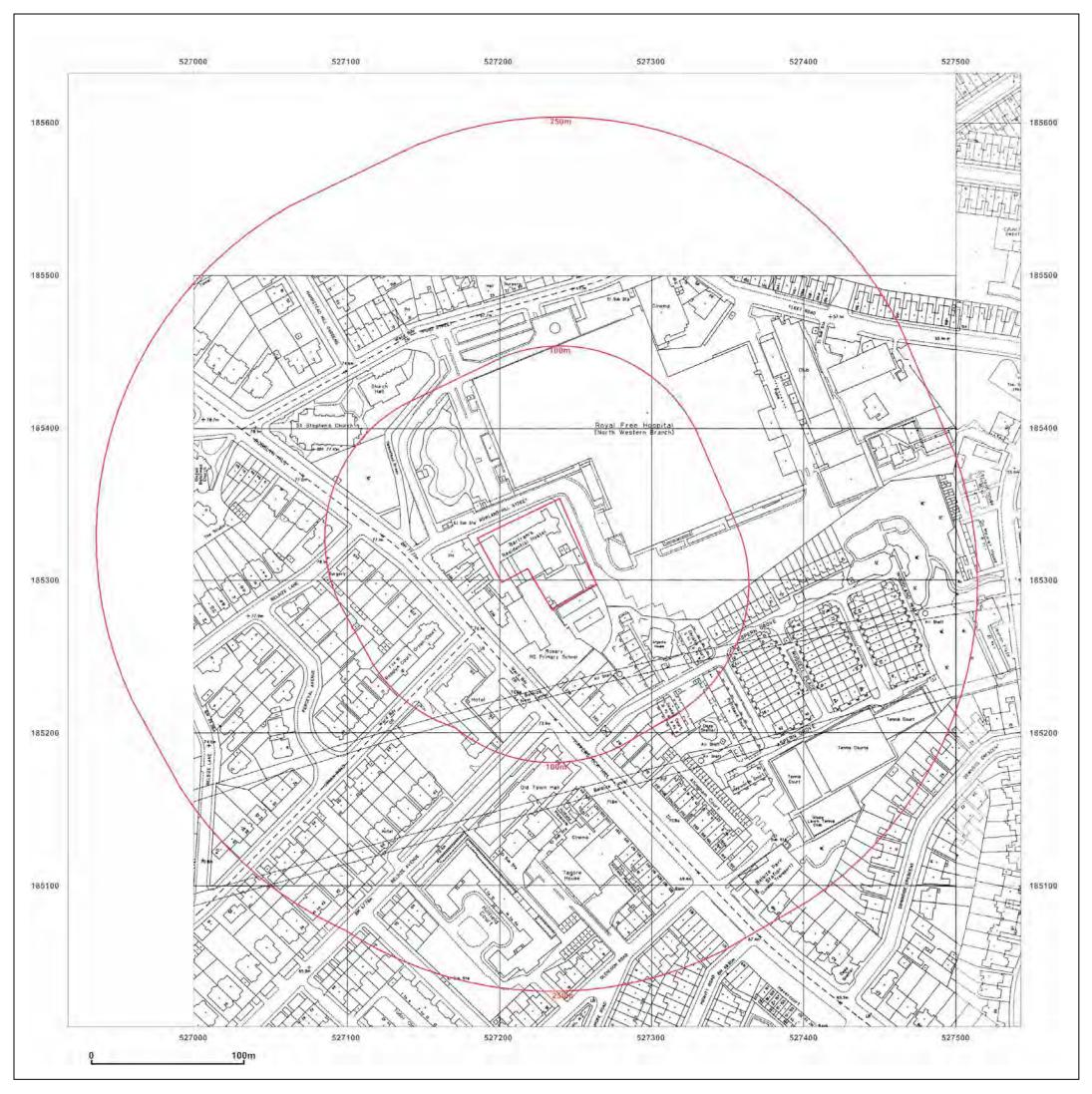
Printed at: 1:2,500





 $\textcircled{\sc c}$ Crown copyright and database rights 2013 Ordnance Survey 100035207

Production date: 05 March 2014



F



Site Details:

Report Ref:	CG/08753/JJM01 CGL01-1325239 527230, 185320
Map Name:	National Grid

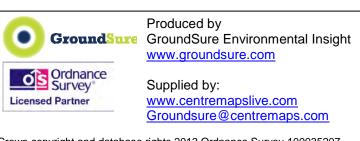
Map date: 1	991-1993
-------------	----------

Scale: 1:1,250

Printed at: 1:2,500

Surveyed N/A Revised N/A Edition N/A Copyright 1991 Levelled N/A

Surveyed N/A Revised N/A Edition N/A Copyright 1993 Levelled N/A

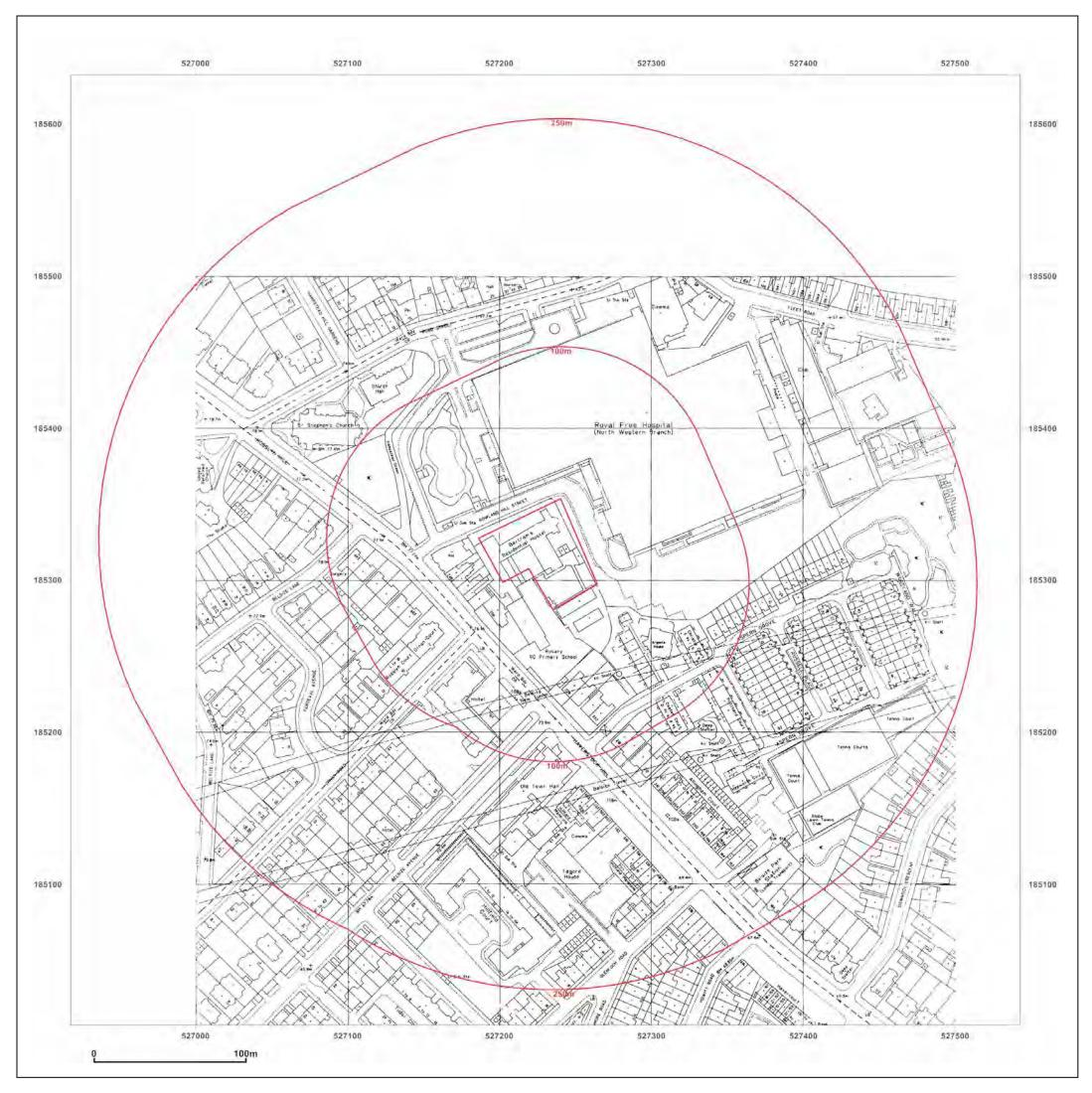


Surveyed 1991 Revised 1991

Edition N/A Copyright 1991 Levelled N/A

 $\textcircled{\sc c}$ Crown copyright and database rights 2013 Ordnance Survey 100035207

Production date: 05 March 2014



г -



Site Details:


	CG/08753/JJM01 CGL01-1325239 527230, 185320
Map Name:	National Grid

Мар	date:	1992
-----	-------	------

Scale: 1:1	,250
------------	------

Printed at: 1:2,500

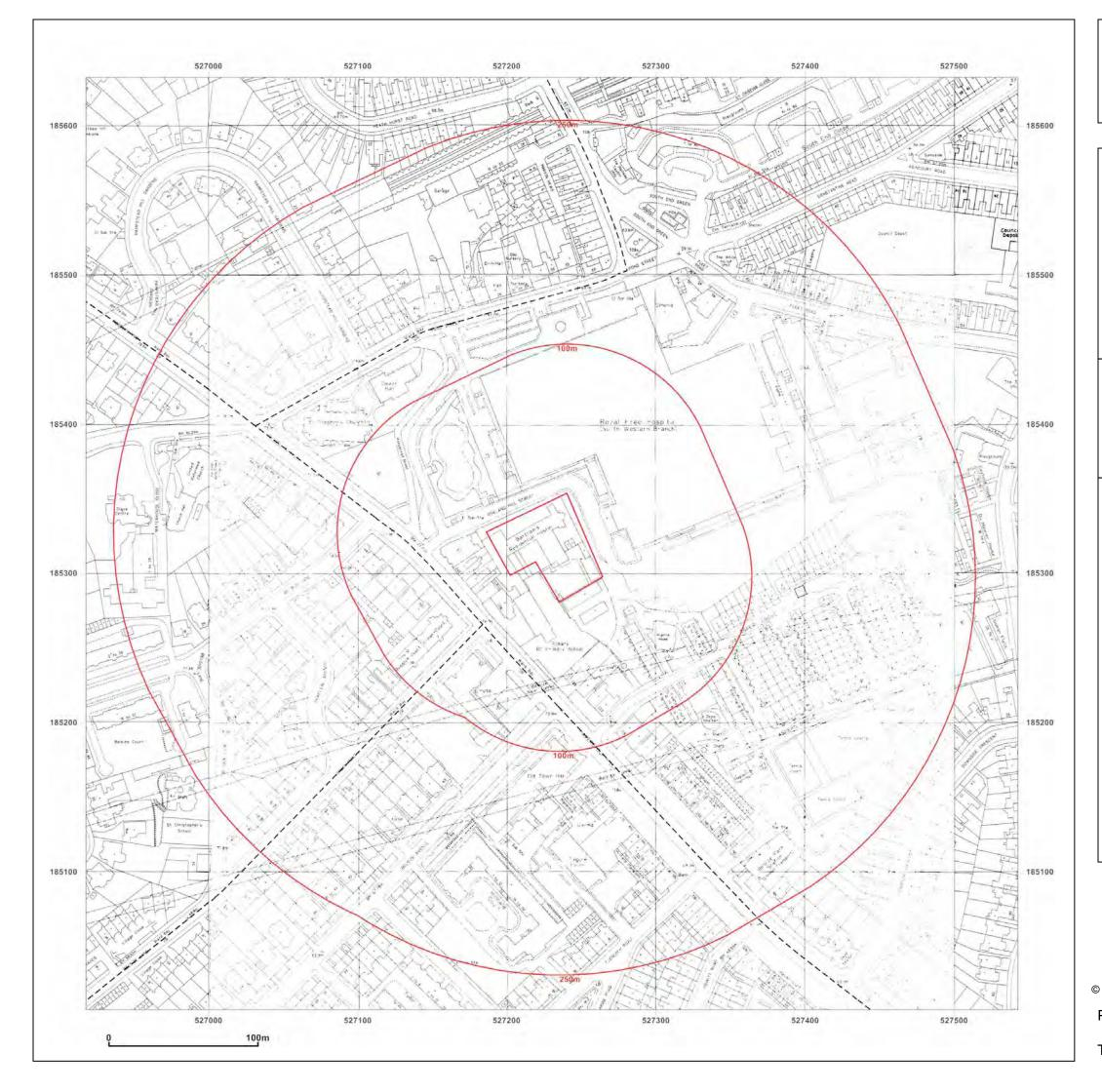




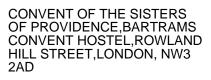


© Crown copyright and database rights 2013 Ordnance Survey 100035207

Production date: 05 March 2014








Client Ref:	CG/08753/JJM01
Report Ref:	CGL01-1325239
Grid Ref:	527230, 185320

Map Name: National Grid

Map date: 1988-1991

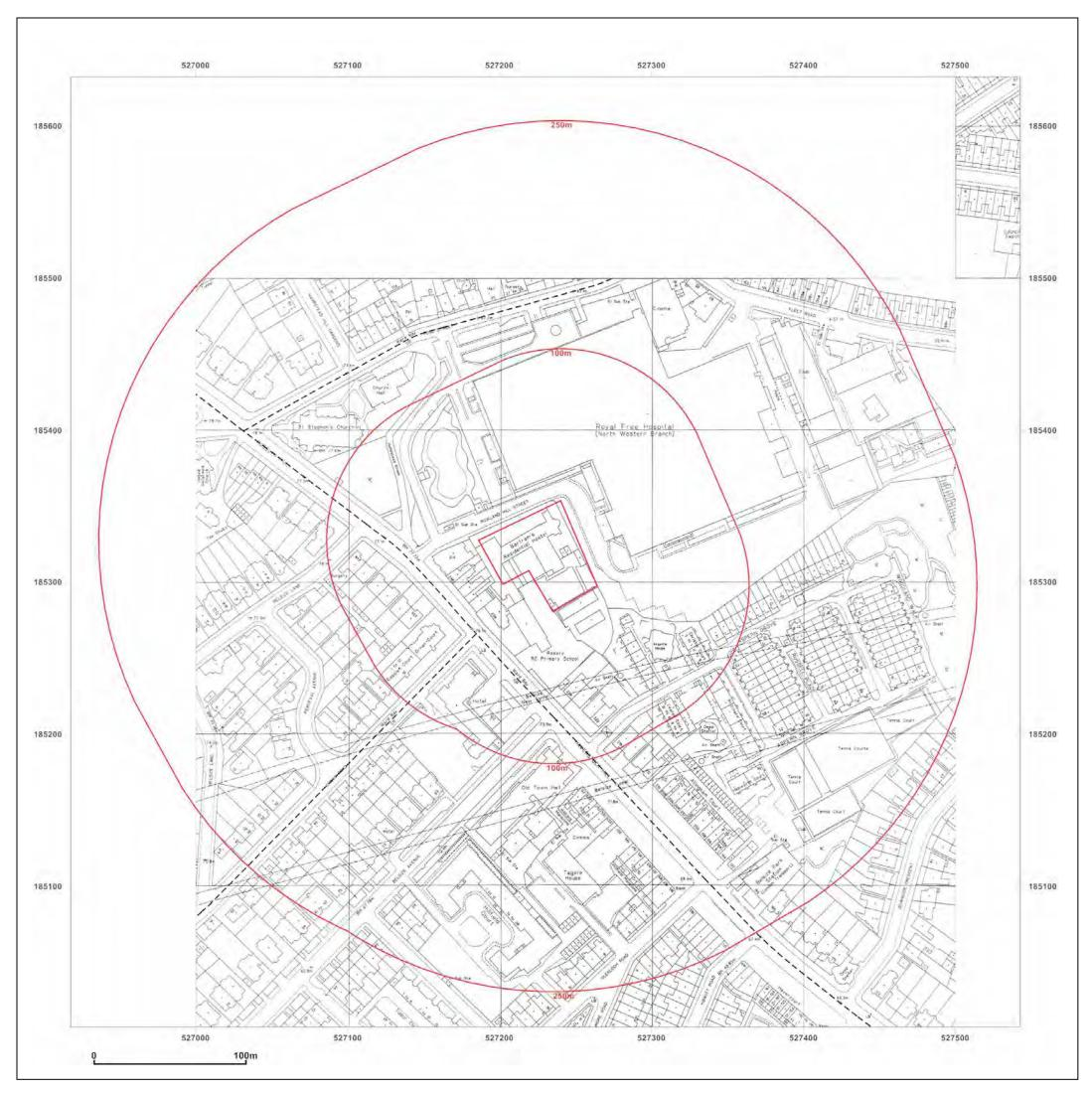
Scale: 1:1,250

Printed at: 1:2,500






Production date: 05 March 2014





-	CG/08753/JJM01 CGL01-1325239 527230, 185320
Map Name:	National Grid
Map date:	1991
Scale:	1:1,250
Printed at:	1:2,500

Surveyed 1991 Revised 1991 Edition N/A Copyright 1991 Levelled N/A





 $\textcircled{\sc c}$ Crown copyright and database rights 2013 Ordnance Survey 100035207

Production date: 05 March 2014



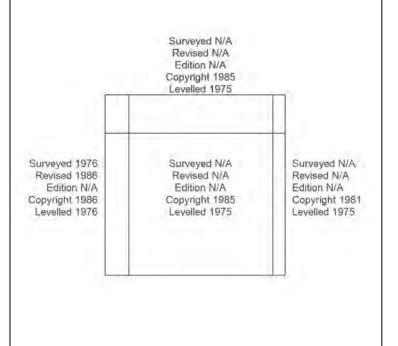






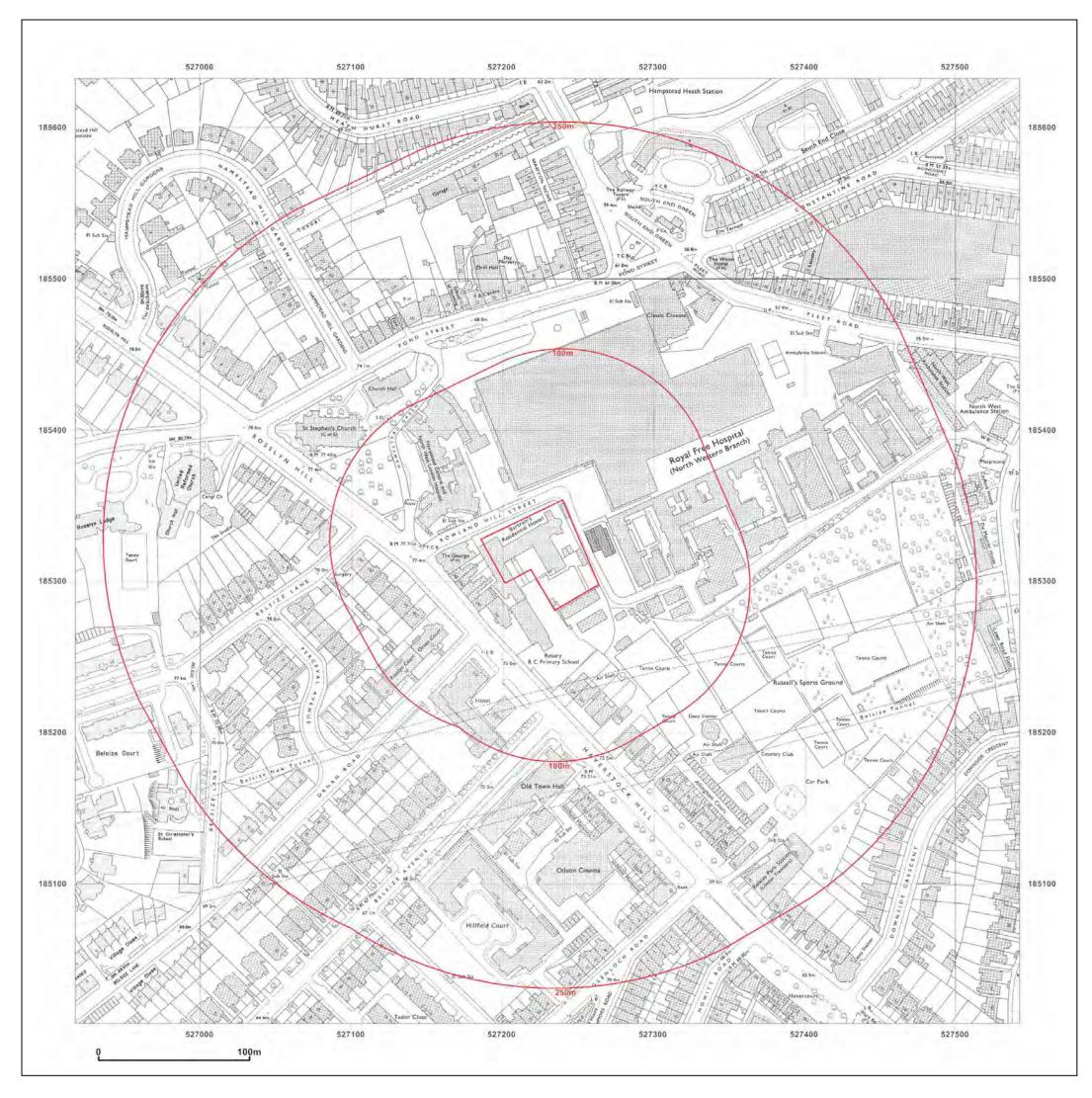
Client Ref:	CG/08753/JJM01
Report Ref:	CGL01-1325239
Grid Ref:	527230, 185320

- Map Name: National Grid
- Map date: 1981-1986
- **Scale:** 1:1,250
- **Printed at:** 1:2,500

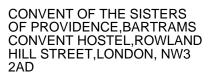




Production date: 05 March 2014








Client Ref:	CG/08753/JJM01
Report Ref:	CGL01-1325239
Grid Ref:	527230, 185320

Map Name: National Grid

Map date: 1972-1977

Scale: 1:1,250

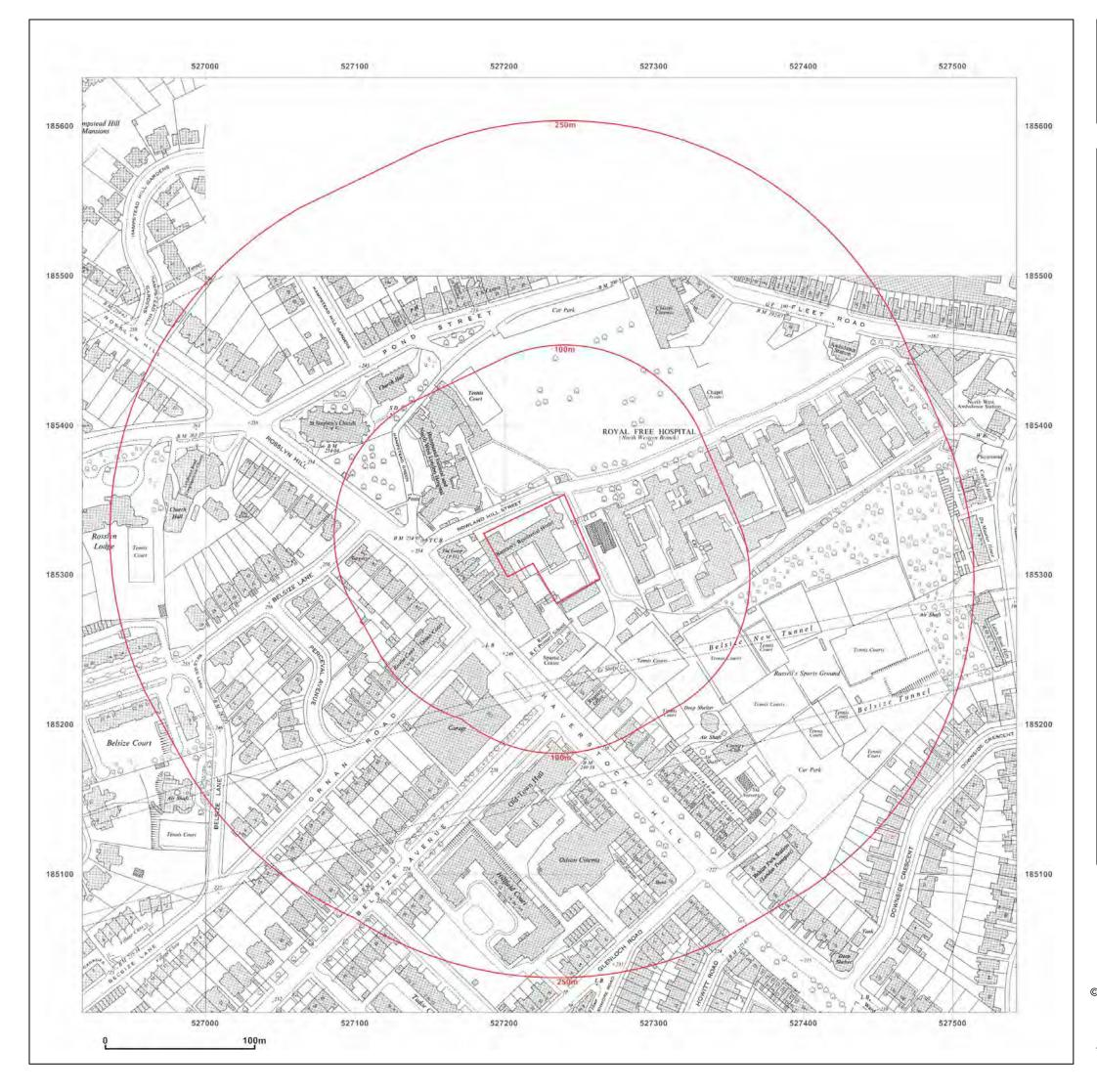
Printed at: 1:2,500






Production date:

05 March 2014





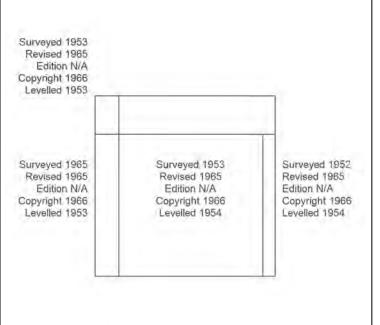


Client Ref:	CG/08753/JJM01
Report Ref:	CGL01-1325239
Grid Ref:	527230, 185320

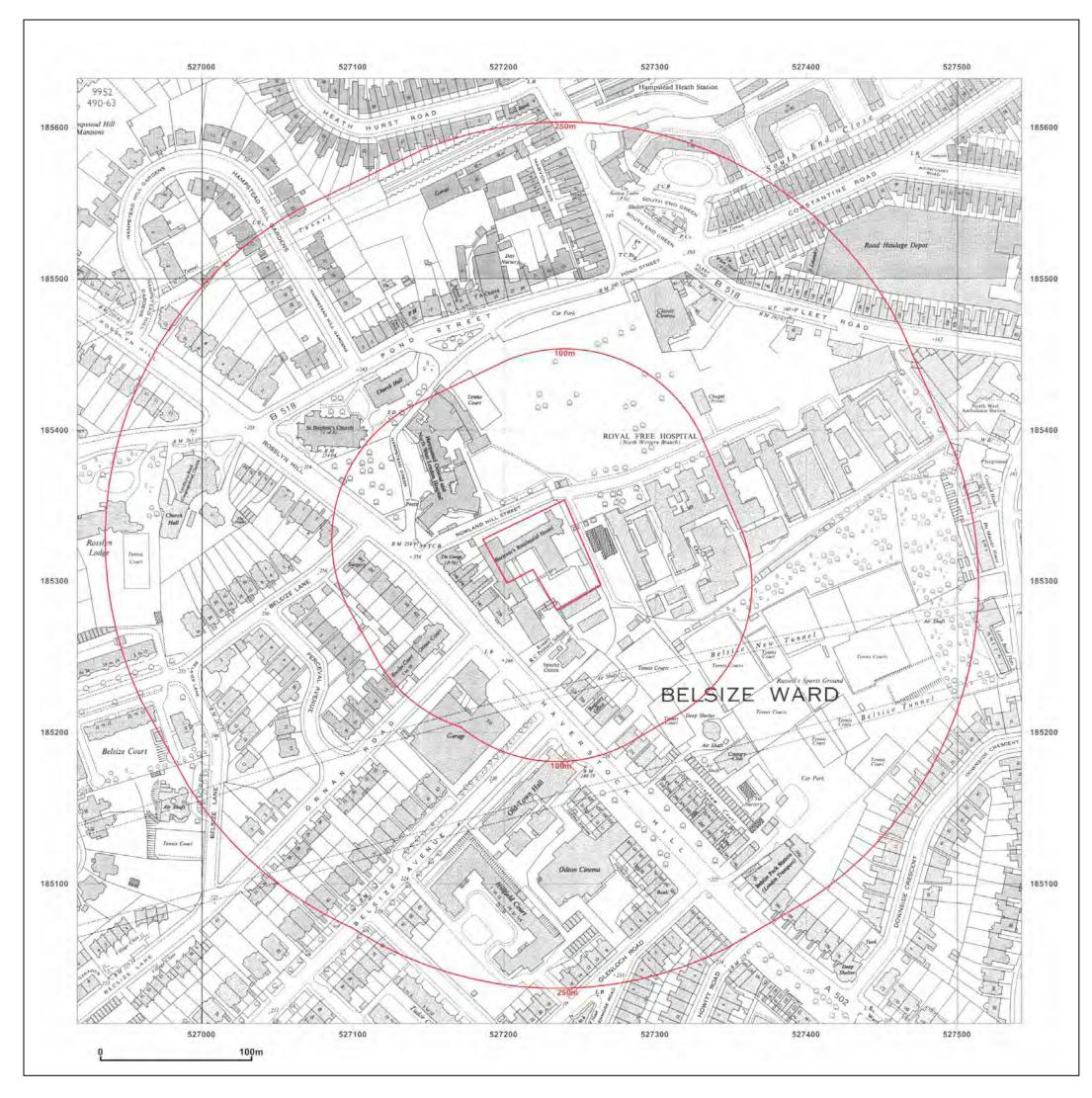
Map Name:	National Grid
Map date:	1966

Scale: 1:1,250

Printed at: 1:2,500







Production date: 05 March 2014



Site Details:

CONVENT OF THE SISTERS OF PROVIDENCE,BARTRAMS CONVENT HOSTEL,ROWLAND HILL STREET,LONDON, NW3 2AD


Client Ref:	CG/08753/JJM01
Report Ref:	CGL01-1325239
Grid Ref:	527230, 185320
Map Name:	National Grid

Map date: 1965

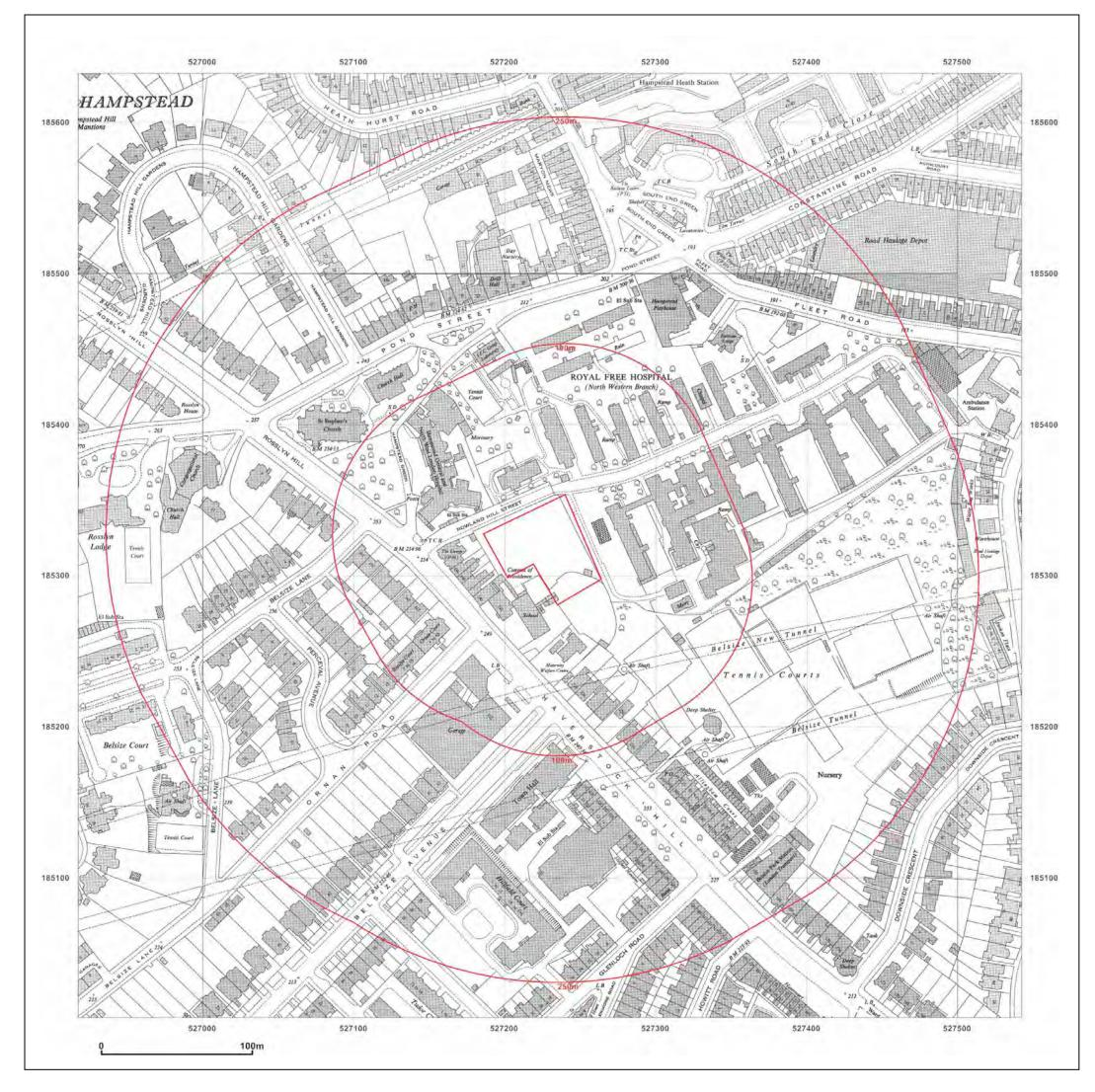
Scale: 1:2,500

Printed at: 1:2,500

Surveyed 1965 Revised 1965 Edition N/A Copyright 1970 Lovelled 1954



 $\ensuremath{\textcircled{\text{\scriptsize C}}}$ Crown copyright and database rights 2013 Ordnance Survey 100035207





CONVENT OF THE SISTERS OF PROVIDENCE, BARTRAMS CONVENT HOSTEL, ROWLAND HILL STREET, LONDON, NW3 2AD

 Client Ref:
 CG/08753/JJM01

 Report Ref:
 CGL01-1325239

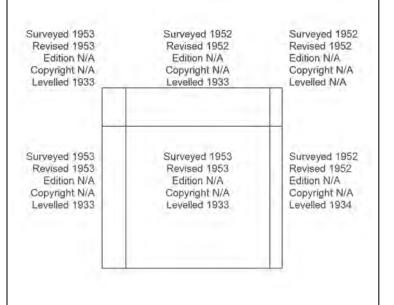
 Grid Ref:
 527230, 185320

Map Name: National Grid

Map date: 1952-1953

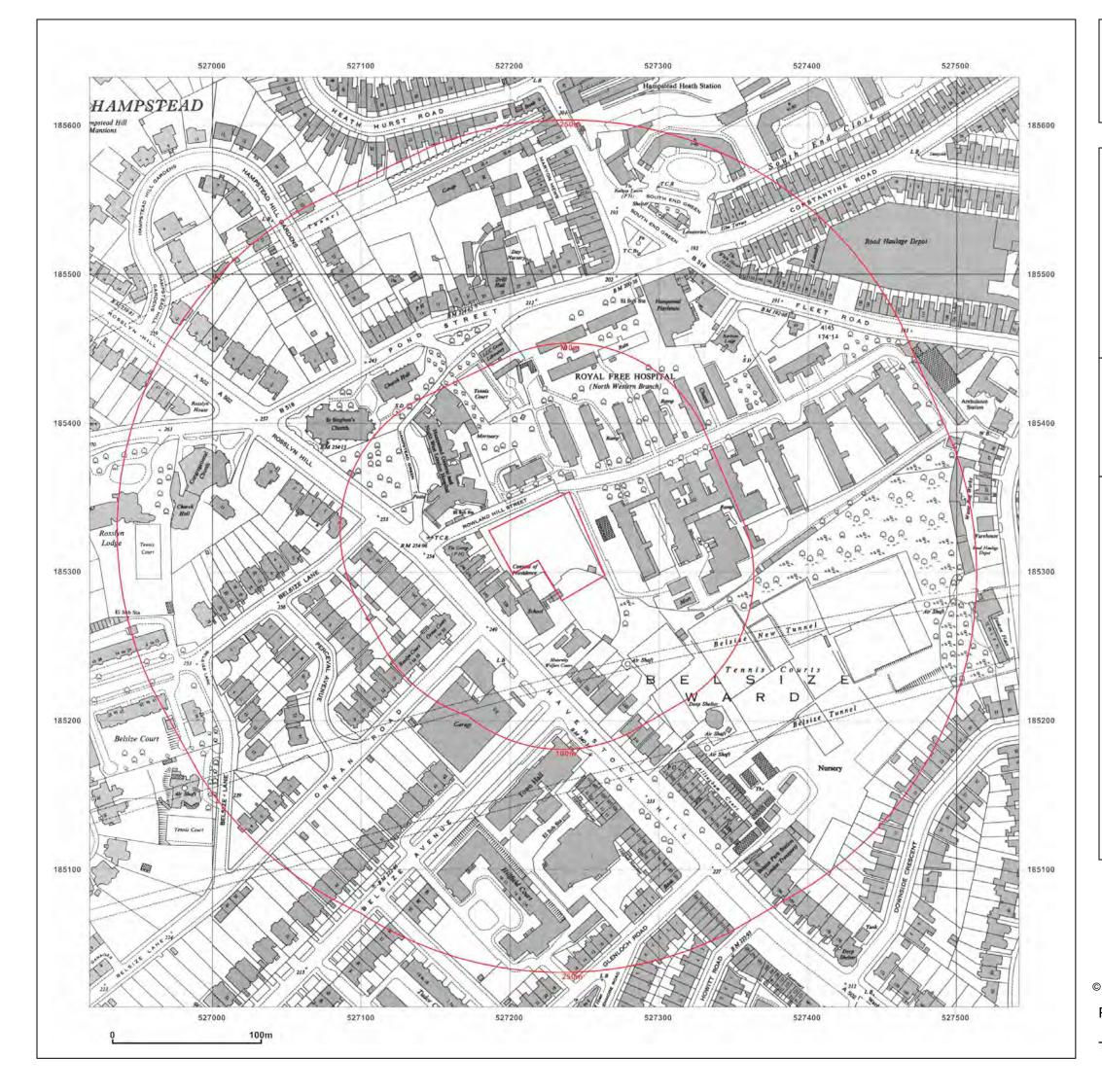
Scale: 1:1,250

Printed at: 1:2,500





Production date: 05 March 2014






Client Ref:	CG/08753/JJM01
Report Ref:	CGL01-1325239
Grid Ref:	527230, 185320
Map Name:	National Grid

Map date:	1953

Scale: 1:2,500

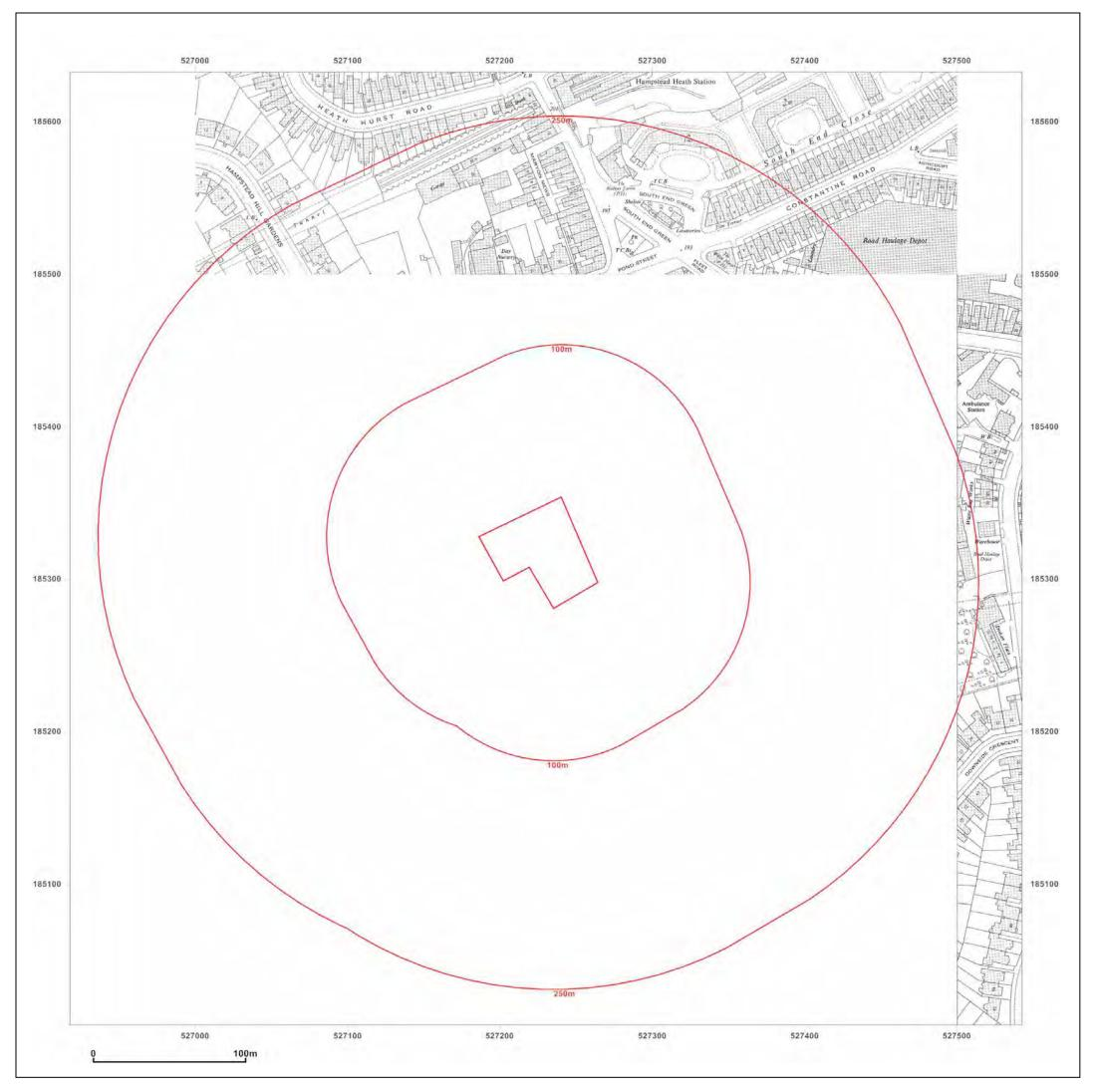
Printed at: 1:2,500





 $\textcircled{\sc c}$ Crown copyright and database rights 2013 Ordnance Survey 100035207

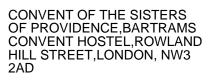
Production date: 05 March 2014



To view map legend click here <u>Legend</u>



Site Details:



Client Ref:	CG/08753/JJM01
Report Ref:	CGL01-1325239
Grid Ref:	527230, 185320


	Мар	Name:	National	Grid

Map date:	1952
-----------	------

Scale: 1:1,250

Printed at: 1:2,500

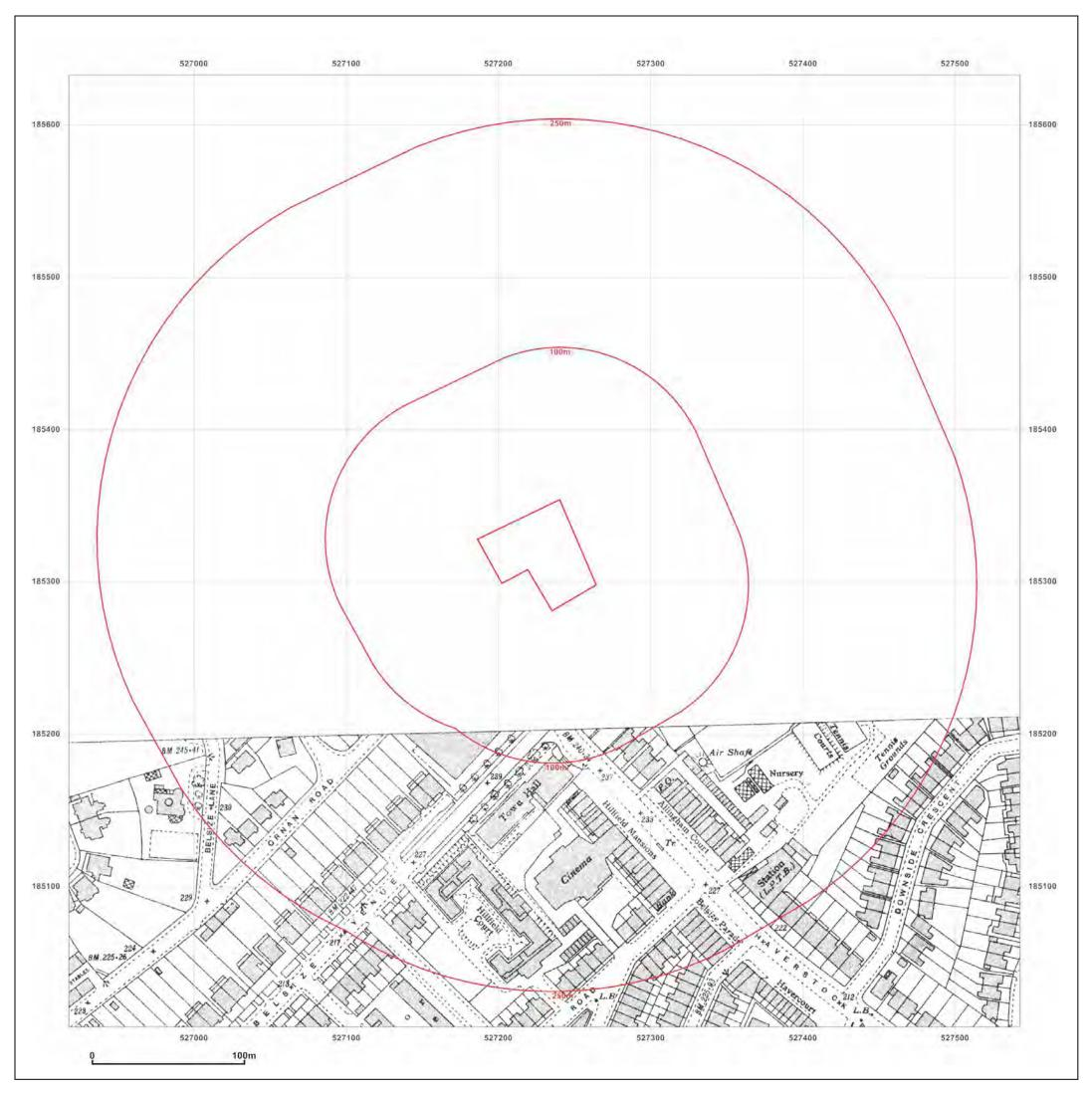






© Crown copyright and database rights 2013 Ordnance Survey 100035207

Production date: 05 March 2014



г -



Site Details:

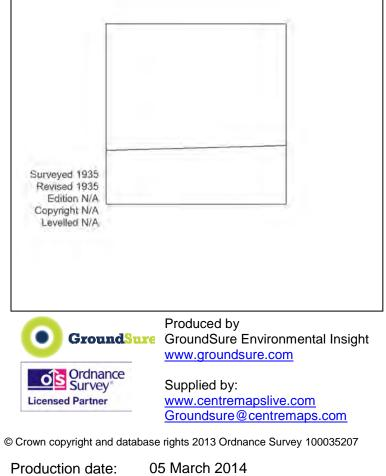
CONVENT OF THE SISTERS OF PROVIDENCE,BARTRAMS CONVENT HOSTEL,ROWLAND HILL STREET,LONDON, NW3 2AD

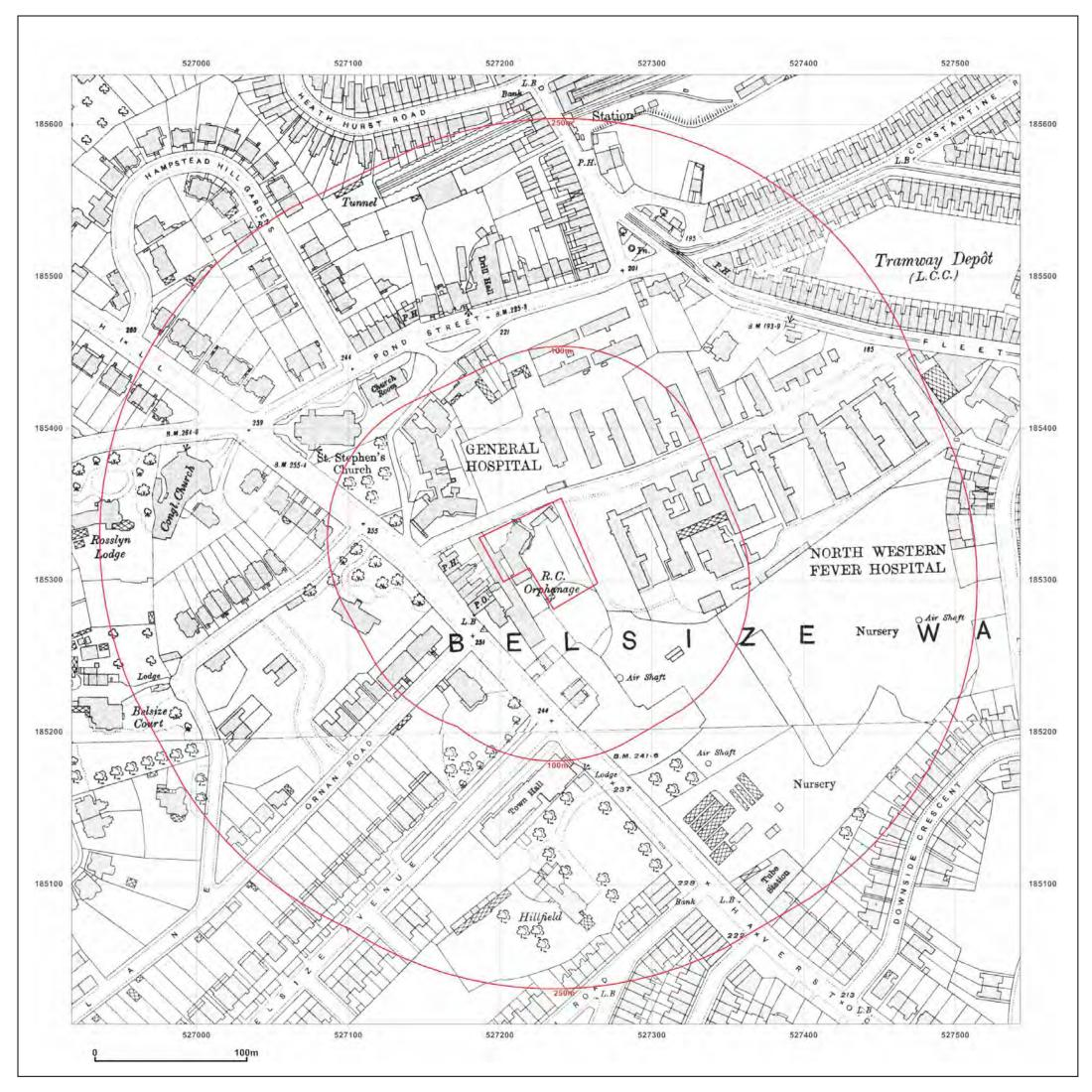
	CG/08753/JJM01 CGL01-1325239 527230, 185320
Map Name:	County Series

Map date: 1935

Scale: 1:2,500

Printed at: 1:2,500





Production date: 05 March 2014



Site Details:

CONVENT OF THE SISTERS OF PROVIDENCE,BARTRAMS CONVENT HOSTEL,ROWLAND HILL STREET,LONDON, NW3 2AD


Client Ref:	CG/08753/JJM01
Report Ref:	CGL01-1325239
Grid Ref:	527230, 185320

Map Name:	County Series
-----------	---------------

Map date: 1915

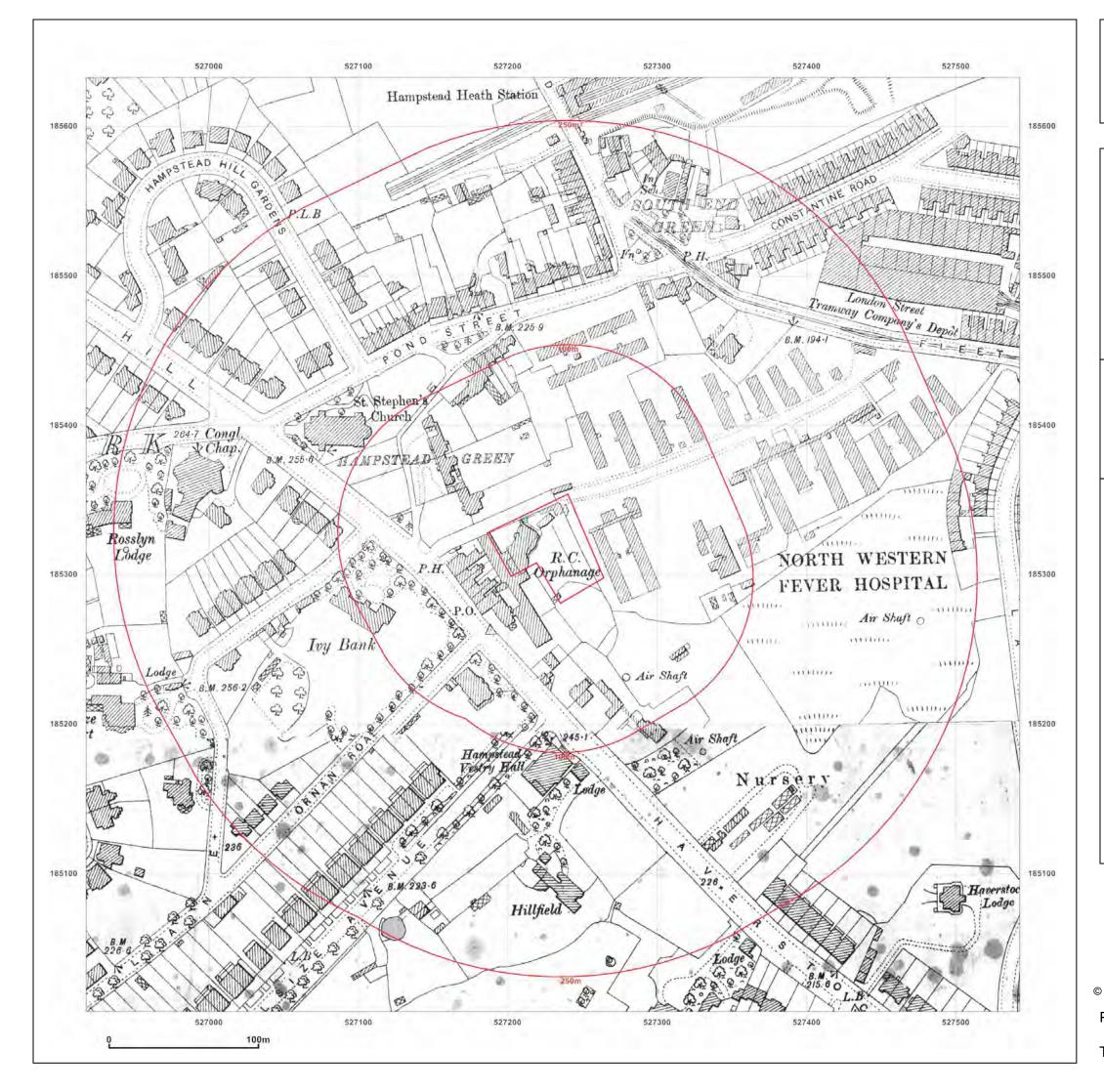
Scale: 1:2,500

Printed at: 1:2,500





© Crown copyright and database rights 2013 Ordnance Survey 100035207





CONVENT OF THE SISTERS OF PROVIDENCE,BARTRAMS CONVENT HOSTEL,ROWLAND HILL STREET,LONDON, NW3 2AD

 Client Ref:
 CG/08753/JJM01

 Report Ref:
 CGL01-1325239


 Grid Ref:
 527230, 185320

Map Name: County Series

Map date: 1896

Scale: 1:2,500

Printed at: 1:2,500





 $\ensuremath{\textcircled{\text{C}}}$ Crown copyright and database rights 2013 Ordnance Survey 100035207

Production date: 05 March 2014