# Appendix 6

Photographs / Photomontages 'The Cottage', Spaniards Road, London, NW3 7JH

July 2014

by:	Table of Contents	Page
Southstudio Architects Linton House 39-51 Highgate Road London NW5 1RS +44(0)20 3179 9050	Introduction	3
	Viewoint map	4
	View 1	5
	View 2a	5
	View 2b	6
	View 2c	6
	View 3a	7
	View 3b	8
	View 3c	9
	View 4a	10
	View 4b	11

#### **Introduction**

The purpose of this report is to demonstrate the degree of visibility of the proposed residence and its impact on the setting and character of The Heath, both in daytime and in the evenings from possible light spillage.


It is evident that the property is all but invisible from The Heath when the surrounding woods are in full leaf. The photos therefore used are taken in early April 2014, when the deciduous leaf cover was minimal, to be better able to judge any impact during the seasons of least foliage cover.




Viewpoint map (from Bing Maps)



View 1 - Existing view from the footpath in Kenwood, in location nearest to the Cottage. note: 'The Cottage' residence is practically invisible



View 2a - Existing view within the wooded area some 35m from the footpath, which is the first place where 'The Cottage' outline can be seen



View 2b - Proposed in daytime




View 2c - Proposed at night



View 3a - Existing view deep within the wood, some 70 metres from the footpath



View 3b - Proposed in daytime



View 3b - Proposed at night



Viewpoint 4a - Existing view of 'The Cottage' from Spaniards Road



Viewpoint 4b - Proposed daytime view

