NEGISTERED

Carted &

TOWN AND COUNTRY PLANNING ACT, 1947

THE COUNTY OF LONDON (HAMPSTEAD NO. 13) TREE PRESERVATION ORDER, 1957

THE London County Council (in this Order called "the authority") in pursuance of the powers conferred in that behalf by Section 28 of the Town and Country Planning Act, 1947, hereby make the following Order:-

l. In this Order -

"the Act" means the Town and Country Planning Act, 1947; "owner" means the owner in fee simple, either in possession or who has granted a lease or tenancy of which the unexpired portion is less than three years; a lessee (including a sub-lessee) or tenant in possession, the unexpired portion of whose lease or tenancy is three years or more; and a mortgagee in possession; and "the Minister" means the Minister of Housing and Local Government.

- 2. Subject to the provisions of this Order and to the exemptions specified in the Second Schedule hereto, no person shall, except with the consent of the authority and in accordance with the conditions, if any, imposed on such consent, cut down, top, lop, or wilfully destroy or cause or permit the cutting down, topping, lopping or wilful destruction of any tree specified in the First Schedule hereto or comprised in a group of trees or in a woodland therein specified, the position of which trees, groups of trees and woodlands is defined in the manner indicated in the said First Schedule on the map sealed with the Common Seal of the authority and marked "Map referred to in the County of London (Hampstead No. 13) Tree Preservation Order, 1957", which map and a certified copy thereof have been deposited for inspection the former at the offices of the authority and the latter at the offices of the Council of the Metropolitan Borough of Hampstead, which map shall, for the purpose of such definition as aforesaid, prevail where any ambiguity arises between it and the specification in the said First Schedule.
- 3. An application for consent made to the authority under Article 2 of this Order shall be in writing stating the reasons for making the application, and shall by reference if necessary to a plan specify the trees to which the application relates, and the operations for the carrying out of which consent is required.
- 4. (1) Where an application for consent is made to the authority under this Order, the authority may grant such consent either unconditionally, or subject to such conditions (including conditions requiring the replacement of any tree by one or more trees on the site or in the immediate vicinity thereof), as the authority may think fit, or may refuse consent.

Provided that where the application relates to any woodland specified in the First Schedule to this Order the authority shall grant consent so far as accords with the principles of good forestry, except where, in the opinion of the authority, it is necessary in the interests of amenity to maintain the special character of the woodland or the woodland character of the area, and shall not impose conditions on such consent requiring replacement or replanting.

- (2) The authority shall keep a register of all applications for consent under this Order containing information as to the nature of the application, the decision of the authority thereon, any compensation awarded in consequence of such decision and any directions as to replanting of woodlands, and every such register shall be available for inspection by the public at all reasonable hours.
- 5. Where the authority refuse consent under this Order or grant such consent subject to conditions they may when refusing or granting consent certify in respect of any trees for which they are so refusing or granting consent that they are satisfied
 - (a) that the refusal or condition is in the interests of good forestry; or
 - (b) in the case of trees other than trees comprised in woodlands, that the trees have an outstanding or special amenity value.
- 6. (1) Where consent is granted under this Order to fell any part of a woodland then unless -
 - (a) such consent is granted for the purpose of enabling development to be carried out in accordance with a permission to develop land under Part III of the Act, or
 - (b) the authority with the approval of the Minister dispense with replanting, the authority shall give to the owner of the land on which that part of the woodland is situated a direction in writing specifying the manner in which and the time within which he shall replant such land and where such a direction is given and the part is felled the owner shall subject to the provisions of this Order replant the said land in accordance with the direction.
- (2) Any direction given under paragraph (1) of this Article may include requirements as to -
 - (a) species;
 - (b) number of trees per acre;
 - (c) the erection and maintenance of fencing necessary for protection of the replanting;
 - (d) the preparation of ground, draining, removal of brushwood, lop and top; and
 - (e) protective measures against fire.
 - 7. The provisions set out in the Third Schedule to this Order, being provisions of Part III of the Act adapted and modified for the purposes of this Order, shall apply in relatio thereto.

8. Subject to the provisions of this Order any person who has suffered damage or has incurred expenditure in consequence of any refusal of consent under this Order or of any grant of any such consent subject to conditions, shall, if he makes a claim on the authority within the time and in the manner prescribed by this Order, be entitled to recover from the authority compensation in respect of such damage or expenditure.

Provided that no compensation shall be payable in respect of damage suffered or expenditure incurred by reason of such refusal or grant of consent in the case of any trees the subject of a certificate in accordance with Article 5 of this Order.

4

- 9. In assessing compensation payable under the last preceding Article or under Section 22 of the Act as applied by this Order account shall be taken of:-
 - (a) any compensation or contribution which has been paid in respect of the same trees under the terms of this or any other Tree Preservation Order under Section 28 of the Act or under the terms of any Interim Preservation Order made under Section 8 of the Town and Country Planning (Interim Development) Act, 1943, or any compensation which has been paid or which could have been claimed under any provision relating to the preservation of trees or protection of woodlands contained in an operative scheme under the Town and Country Planning Act, 1932, and
 - (b) any injurious affection to any land of the owner which would result from the felling of the trees the subject of the claim.
- 10. (1) A claim for compensation under this Order shall be in writing and shall be made by serving it on the authority such service to be effected by delivering the claim at the offices of the authority addressed to the Clerk thereof or by sending it by prepaid post so addressed.
- (2) The time within which any such claim shall be made as aforesaid shall be a period of twelve months from the date of the decision of the authority, or of the Minister, as the case may be, or where an appeal has been made to the Minister against the decision of the authority, from the date of the decision of the Minister on the appeal.
- 11. Any question of disputed compensation shall be determined in accordance with the provisions of Section 110 of the Act.
- 12. Any person contravening the provisions of this Order is guilty of an offence under sub-section (6) of Section 28 of the Act and liable on summary conviction to a fine not exceeding fifty pounds; and if in the case of a continuing offence the contravention is continued after conviction he is guilty of a further offence thereunder and liable on summary conviction to an additional fine not exceeding forty shillings for every day on which the contravention is so continued.

FIRST SCHEDULE

TREES SPECIFIED INDIVIDUALLY (encircled in black on the map)

1	No. on Map	Description	Situation
	√T.1	One Horse Chestnut	Forecourt of garages adjacent to No. 2, Downshire Hill
	✓T.2 ✓T.3	One Elm One Holly	5, Downshire Hill
	✓T.4 ✓T.5	One Weeping Ash One Holly	7, Downshire Hill &
İ	∕T•6 ∕T•7	One Holly One Holly	9, Downshire Hill X
	✓T.8 ✓T.9	One Variegated Holly) One Holly One Ghorn	12, Downshire Hill X
ì	70.10	One Almsed J/J/J/2	14, Downshire Hill X
Ţ.;			
1.	T.12	One Thorn	15, Downshire Hill V
. <i>N</i>	√T•13	One Sumach	
- 11	T-15	One Horse Chestnut	
- []-	T.16	One Black Poplar	X
	T.17	One Sycamore	"Freemasons Arms", Downshire Hill
i '	T.18	One Ash	Treemabons Atmo , Sommon
1	T.19	One Ash	
!	T.20	One Ash	V
1 -	T.21	One Sycamore)	7, Willow Road
	✓T.22	One Birch	§ *
1	√T.23	One Prunus Pissardii)	X 25 Parinela
1	√T.24	One Birch	121, Worsley Read was 35 / 25 miles
ļ	✓T.25	One Beech	V
	√T.26	One Ailanthus	Word Word In Boat Son 25 Pilgums
ł	✓T.27	One Birch	21, Wordey Read now 35 Pagrins La 25, Wordley Read Agrins 25 Pagrins
1.	√T.28	One Cherry	18, Pilgrims Lane
.	√ 0,00	One 48 mends 21/12/27)	
ł	√T•30	(Como	14, Pilgrims Lane
1 -	√T.31	One Ash	
	√T.32	One Lime {	To Dilenter Tone
1.	√T•33	One Cherry	. 12, Pilgrims Lane
	√T • 34	One Beech	
	T.35	One Mulberry (A
1	√ 9436 -	- One-Ash	o est. es
İ	√ T •37	One Birch	· X
}	√T.38	0110 00000	Try Fitter Date
	√T∙39	1	9, Pilgrims Lane
1		One Flowering Pear	9, Frigrims name
į	√T.41	One Flowering Cherry	X
1	/T.42	One Flowering Cherry	7, Pilgrims Lane
- 1]√ T •43	One Holly	X X
	∕ I • 444		5, Pilgrims Lane
. !	VI•45	One Thorn	Bank House, 40A, Rosslyn Hill
,]	1/T-46	One Thorn	38, Roselyn Hill Za, Polynins are.
	~ ±•47		\\\\\\\\\\\\\\\\\\\\\\\\\\\\\\\\\\\\\\
ıÌ	~T-48		(X
	/T-49		2, Kemplay Road
	√T.50	One Lime	(chi ta a sa
	∕T.51	One Lime	11 Carlingford Road 1
	√T•52	One Flowering Plum	1, Carlingford Road
1 !	√T.53	One Birch) 44, Denning Road
1 1	√T.54		\
	T.55		28A, Willoughby Road X
11.	T.56	One Ailanthus	
1	ı	•	

FIRST SCHEDULE (continued)

TREES SPECIFIED INDIVIDUALLY (continued) (encircled in black on the map)

1	•	·	· · · · · · · · · · · · · · · · · · ·
<u>آ</u> گ	No. on Map	Description	Situation
	T.57	One Lime	11, Gayton Crescent
		One Robinia 1/1991	17; Willoughby Road
1	T.61	One Birch One Birch	9, Willoughby Road 47, Willow Road 40, Willow Road 39, Willow Road 38, Willow Road 33, Willow Road
	T.63	One Horse Chestnut) One Holly	47, Willow Road
	T.65	One Sycamore	40, Willow Road 39, Willow Road
	T.66	One Flowering Plum	39, Willow Road
	/т.67 /т.69	One Flowering Plum One Lime)	738, Willow Road
	T.70	One Sycamore	33, Willow Road
	T.71	One Lime	78, Willow Road
	/T.72	One Holly) One Sycamore)	VIA GAVION GREAGENG
	/T•73 /T•74	One Laburnum	12, Gayton Crescent
	⟨ T. 75		10, Gayton Crescent
	T.76 T.77	One Holly) One Lime	X
1	Ī.78	One Sycamore	/8, Gayton Crescent
	T.79	One Sycamore)	. . .
-	T.80 T.81	One Beech One Laburnum	7, Gayton Crescent
-	T.82	One Holly	7/6, Gayton Crescent
	<u> </u>	One Peoch 1/17/1	ST RUPSALL CRETCENT
	T.84 T.85	One Lime).	5, Gayton Crescent
ļ	T.86	One Sycamore	14, Gayton Crescent
١	T.87	One Ash	
- {	T.88 T.89	One Sycamore) One Birch	2, Gayton Crescent 29, Rudall Crescent
- {	T.91	One Lime	19, Rudall Crescent
	√ T •92	One Laburnum	17, Rudall Crescent
	√T.93 ~T.94	One Thorn One Sycamore	15, Rudall Crescent 15, Rudall Crescent
	√T.96	One Sycamore)	23,
1	∕T-97	One Sycamore	13, Kemplay Road
Ì	√T•98 √T•99	One Sycamore) One Sycamore	7, Kemplay Road
	T.100	One Holm Oak)	
١	T.101	One Horse Chestnut	
-	√T.102 √T.103	One Horse Chestnut)	V
	T.104	One Sycamore)	Gardnor House, Gardnor Road
ļ	T.105	One Horse Chestnut) One Lime	The district and the state of t
1	/T.106 /T.107	One Sycamore	
	/T.108	One Robinia)	L
	/T.110	One Horse Chestnut	6, Downshire Hill
	1		·
	1	1	1

FIRST SCHEDULE (continued)

TREES SPECIFIED BY REFERENCE TO AN AREA

None

GROUPS OF TREES (within a broken black line on the map)

No. on Map	Description	Situation
∕G•1	Five Lime One Sycamore	Land comprising part of the garden at the rear of No. 8, Willow Road
∕ G. 2	Four Flowering Plum	Land comprising the garden at the side of No. 1, Carlingford Road
√ 0.3	Six Lime	Land comprising part of the garden at the rear of No. 44, Denning Road
√G•4	Ten Lime	Land comprising part of the garden at the side of No. 2, Denning Road
·G-5	Seven Lombardy Poplar	Land comprising part of the garden at the side of Gardnor House, Gardnor Road

WOODLANDS

None

.

SECOND SCHEDULE

This Order shall not apply so as to require the consent

- (1) to the cutting down, topping or lopping of any tree that is dying or dead or has become dangerous;
- (2) to the cutting down, topping or lopping of any tree -
 - (a) in compliance with an obligation imposed by or under an Act of Parliament;
 - (b) in pursuance of the power conferred on the Postmaster General by virtue of Section 5 of the Telegraph (Construction) Act, 1908;
 - (c) in pursuance of the powers conferred by Section 24 of the Regulation of Railways Act, 1868;
 - (d) for the purpose of preventing or abating a nuisance;
 - (e) in the case of a statutory undertaker where the land on which the tree is situated is operational land as defined by the Act and either works on such land cannot otherwise be carried out or the cutting down, topping or lopping is for the purpose of securing safety in the operation of the undertaking;
 - (f) by or at the request of an Electricity Board within the meaning of the Electricity Act, 1947, where such tree obstructs the construction by the Board of any main transmission line or other electric line within the meaning respectively of the Electricity (Supply) Act, 1919, and the Electric Lighting Act, 1882. or interferes or

(g) where immediately required for the purpose of carrying any such development authorised by a planning permission granted on mapplication made under Part III of the Act, or deemed to be been so granted for any of the purposes of that Part.

Provisions of Part III of the Act as adapted and modified to apply to this Order.

- 15. (1) The Minister may give directions to the authority requiring that any application for consent under the Order, or all such applications of any class specified in the directions, shall be referred to the Minister instead of being dealt with by the authority, and any such application shall be so referred faccordingly.
 - (2) Where an application for consent under the Order is referred to the Minister under this section, the provisions of Articles 4 and 5 of the Order shall apply in relation to the determination of the application by the Minister as they apply in relation to the determination of such applications by the Authority:

Provided that before determining any such application the Minister shall, if either the applicant or the authority so desire, afford to them an opportunity of appearing before and being heard by a person appointed by the Minister for the purpose.

- (3) The decision of the Minister on all applications referred to him under this section shall be final.
- 16. (1) Where application is made to the authority for consent under the Order and that consent is refused by that authority or is granted by them subject to conditions or where any certificate or direction is given by the authority, then if the applicant is aggrieved by their decision on the application, or by any such certificate, or if the person directed is aggrieved by

the direction, the applicant or that person, as the case may be, may, by notice in writing served within 28 days from the receipt of notification of their decision, certificate or direction, or such longer period as the Minister may allow, appeal to the Minister.

- (2) When an appeal is brought under this section from a decision certificate or direction of the authority, the Minister may allow or dismiss the appeal or may reverse or vary any part of the decision of the authority, whether or not the appeal relates to that part, or may cancel any certificate or cancel or vary any direction, and may deal with an application as if it had been made to him in the first instance, and the provisions of the last foregoing section shall apply, subject to any necessary modifications in relation to the determination of an application by the Minister on appeal under this section as they apply in relation to the determination by the Minister of an application referred to him under that section.
- (3) Unless within two months from the date of receipt of an application for consent under the Order, or within such extended period as may at any time be agreed upon in writing between the applicant and the authority, the authority either:-
 - (a) give notice to the applicant of their decision on the application; or
 - (b) give notice to him that the application has been referred to the Minister in accordance with the directions given by him under the last foregoing section;

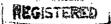
the provisions of sub-section (1) of this section shall apply in relation to the application as if the consent to which it relates had been refused by the authority, and as if the notification of their decision had been received by the applicant at the expiration of the said period of two months or the extended period agreed upon as aforesaid, as the case may be.

21. (1) Subject to the provisions of this section, if it appears to the authority that it is expedient that any consent under the Order granted on an application made in that behalf should be revoked or modified at hey, may by order revoke or modify the consent to such extent as appears to them to be excedient as aforesaid. There were the subject of the consent of

modify the consent to such extent as appears to them to be expedient as aforesaid. Line Provided that no such order shall take effect unless it is confirmed by the Minister, and the Minister may confirm any order submitted to him for the purpose either without modification or subject to such modifications as he considers expedient.

- (2) Where an authority submit an order to the Minister for his confirmation under this Section, that authority shall furnish the Minister with a statement of their reason for making the order and shall serve notice of the making of the order on the owner of the land, and on any other person who in their opinion will be affected by the order, and if within the period of 28 days from the service thereof any person on whom the notice is served so requires, the Minister shall, before confirming the order, afford to him and to the authority an opportunity of appearing before and being heard by a person appointed by the Minister for that purpose.
- (3) The power conferred by this section to revoke or modify a consent may be exercised at any time before the operations for which consent has been given have been completed.

1 5



Provided that the revocation or modification of consent shall not affect so much of those operations as has been carried out before the date on which the order was confirmed as aforesaid.

- (4) Where a notice has been served in accordance with the provisions of sub-section (2) of this Section, no operations or further operations as the case may be, in pursuance of the consent granted, shall be carried out pending the decision of the Minister under sub-section (1) of this Section.
- 22. (1) Where any person is affected by an order under the last foregoing Section, or by a notice served on him under subsection (2) of the foregoing Section in a case where the order is not confirmed, then, if on a claim made to the authority within the time and in the manner prescribed by Article 10 of the Order it is shown that he has incurred expenditure in carrying out work which is rendered abortive by the revocation, or modification, or stay of operations, as the case may be, or has otherwise suffered loss or damage which is directly attributable to the revocation, modification or stay of operations, the authority shall pay to that person compensation in respect of that expenditure, loss or damage.
- (2) For the purposes of this Section any expenditure incurred on matters preparatory to acting on the consent shall be deemed to be included in the expenditure incurred in carrying out that work, but except as aforesaid, no compensation shall be paid under this Section in respect of any work carried out in the period after the making of the Order and before the grant of consent which is revoked or modified, or in respect of any other loss or damage (not being loss or damage consisting of the depreciation in value of any interest in land) arising out of anything done or omitted to be done during that period.

Given under the Common Seal of the London County Council this wenty fifth day of february One thousand nine hundred and fifty seven.

SEALED BY ORDER

signed) W. 1. Wart

Clerk of the London County Council

The County Hall, Westminster Bridge, S.E.l.

The Minister of Housing and Local Government hereby confirms the foregoing Order subject to the modifications shown in redink thereon. Given under the official seal of the Minister of Housing and Local Government this the Minister of the Ministe

(L.S.)

hundred and fifty- seven

(Sgd.) E.H.T. WILTSHIRE

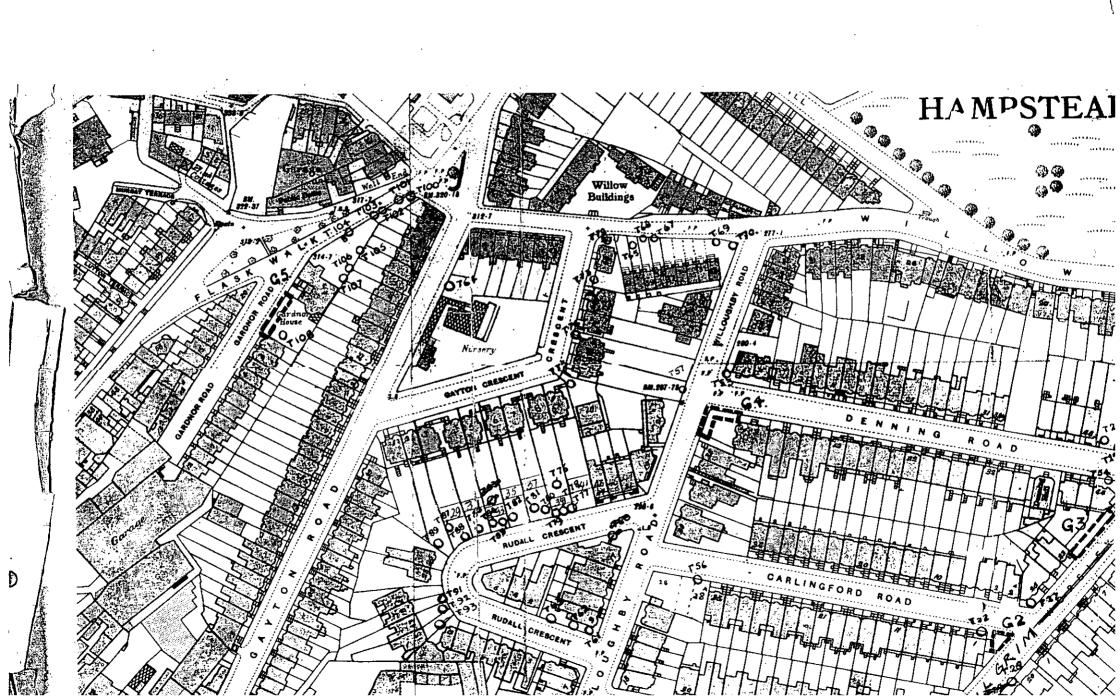
Assistant Secretary, Ministry of Housing and

Local Government.

THE TOWN AND COUNTRY PLANNING ACT. 1947

THE COUNTY OF LONDON
(HAMPSTEAD NO. 13)
TREE PRESERVATION ORDER, 195

J. G. BARR,
The Solicitor,
London County Council,
The County Hall,
Westminster Bridge,
S.E.1



LONDON BOROUGH OF CAMDE

Alterations to description of situation in Schedules attached to Tree Preservation Orders

Present Address	Former Address	Tree Order No.	Tree No.
/41A Maresfield Gardens	*18 Wetherhall Gardens	Hampstead No. 20	T.80-83 /
70 Netherhall Gardens	7 Netherhall Gardens >	t1	T.24
√ Opusiei Hostel, Nutley Terrace	*16 Netherhall Gardens /	H	T.86, 87, 88 (Part Group G.
14C Avenue Road	14 Avenue Road /	Hampstead No. 37	T.10 /
√ 1 Guiness Court St. Edmunds Terrace	и /	11	T.15 /
/ 4B Harmstead Hill Gdns.	*4A Hampstead Hill Gdns. /	Hampstead No. 12	T.103 🖊
🦸 35 Pilgrims Lane	21 Worseley Road /	Hampstead No. 13	T.23 & 24 /
(dclete 21 Pilgrims Lane, included in the previous list)			
/ 1 East Heath Road	East Heath Lodge, / East Heath Road	Hampstead No. 14	T.23-28 /
66 Primrose Gardens†	1 The Croft, / Primrose Gardens /	Hampstead No. 28	T.40-41
/ 62 Primrose Gardens [†]	3 The Croft, / / Primrose Gardens	Hampstead No. 28	T.43 '
/ 56 Primrose Gardens†	6 The Croft, / Primrose Gardens	Hampstead No. 28	T.44 /
/ 51A Gloucester Crescents	51 Gloucester Crescent /	St. Pancras No. 2	T.41, 42 & 43
🥕 29 Rudall Crescent	3 Gayton Crescent /	Hampstead No. 13	т.88/
741 Rudall Crescent	8 Gayton Crescent /	n e	T.77/
133 Rudall Crescent	5 Gayton Crescent /	11 , 🚙	т.83 /
	•		-

*Retain former address for other trees.

/pg

T109

LONDON BOROUGH OF CALDEN

Alterations to description of situation in Schedule, attached to Tree Preservation Orders

	Present address	Former address	Tree Order No.	Tree No.
	46-48, Parkhill Road	50, Parkhill Road	Camden No. 3	т2, т3, т4
	10A, Southgrove	10, Southgrove	Camden No. 7	Т4
	17A, Belsize Lane	4, Ormand Road	Hampstead No. 23	T51-T55
	142-144, Haverstock Hill	140, Haverstock Hill*	Hampstead No. 35	Т59
	122, King Henry's Road	148, King Henry's Road	Hampstead No. 33	т62
	14. Village Close	25, Belsize Avenue	Hampstead No. 23	T 74
	47, Ornand Road	47, Belsize Avenue	Hampstead No. 23	т81
	49, Ormone Road	49, Belsize Avenue	Hampstead No. 23	T82
	5, Lower Merton Rise	116, King Henry's Road	Hampstead No. 33	G2(part)
	/14A. Redington Road.	12. Redington Road *	Hampstead No. 5	T71
\checkmark	27, Rudall Crescent	2, Gayton Crescent	Hampstead No. 13	т89
/ \	The Cottage, Perrins Walk	16. Church Row	Hampstead No. 8	T26, T27
	22, Windmill Hill	land between 4 and 6, Frognal Rise	Hampstead No. 9	T49, T56, T
	King's College Court) 55, Primrose Hill Road)	92, Adelaide Road	Hampstead No. 32	T7, T8, T9
	35, Camden Mews	186, Camden Road*	St. Pancras No. 9	т17
	17, Templewood Avenue	68. Redington Road*	Hampstead No. 16	т63
	47, Fellows Road	41, Fellows Road	Hampstead No. 32	T5
	18A, Frognal Gardens	18, Frognal Gardens*	Hampstead No. 7	T41
	2D, Lindfield Gardens	2, Lindfield Gardens	Hampstead No. 6	T41
	104, King Henry's Road	116, King Henry's Road	Hampstead No. 33	T56
•	33, Downshire Hill	105, South End Road	Camden No. 34A	T 5
	//	· ·		

43, St. Augustines Rd. St. Pancras No. 9

42, Murray Mews

^{*} Retain former address for other tree(s)

1

TOWN AND COUNTRY PLANNING ACT 1971

TREE PRESERVATION (AMENDMENT) ORDER NO. 9

THE LONDON BOROUGH OF CAMDEN in pursuance of the powers conferred in that behalf by Section 60 and Section 287(3) of the Town and Country Planning Act 1971 hereby revokes the Tree Preservation Order No. Hampstead No. 13 made by the London County Council on 25th February 1957 and confirmed by the Minister of Housing and Local Government on 13th September 1957 insofar as it relates to the tree(s) shown numbered T10, T11, T29, T36, T60, T83 in that Order which trees are shown similarly numbered and described in the Schedule to this Amendment Order:-

Provided that

- (a) this amendment shall not prejudicially affect anything done or suffered to be done or any right, privilege, obligation, liability or penalty acquired, accrued or incurred under the said Tree Preservation Order No. 13 or affect any investigation, legal proceeding or remedy in respect of any such right, privilege, obligation, liability or penalty, and
- (b) any application for consent made and not determined and any consent granted under the said Order insofar as it relates to the trees shown in the Schedule to this Amendment Order shall continue in force and have effect as if it had been made or granted under this Amendment Order.

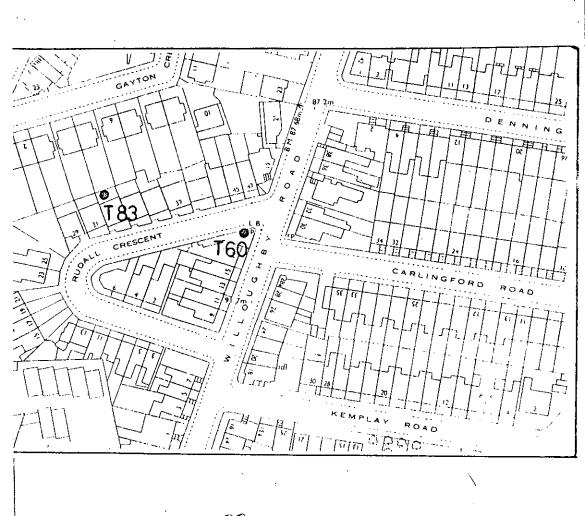
SCHEDULE

Tree No	. (on Map No.)	Description	Situation
T10	(13)	One Cherry	13 Downshire Hill, NW3
T11	(13)	One Almond	14 Downshire Hill, NW3 🐓
T29	(13)	One Almond	18 Pilgrims Lane, NW3
T36	(13)	One Ash	12 Pilgrims Lane, NW3
T60	(14)	One Robinia	17 Willoughby Road, NW3
T83	(14)	One Beech	33 Ruddall Crescent, NW3

GIVEN under the Common Seal)
of THE MAYOR AND BURGESSES)
OF THE LONDON BOROUGH OF CAMDEN)
hereto affixed by Order on the)
31st day of October 1983)

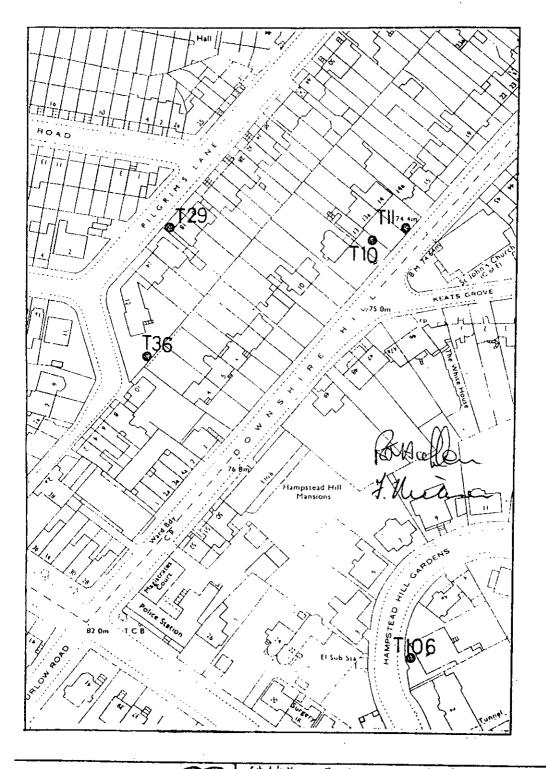
1. Wielson

Chief Executive



BH De

14. REVOCATION 13H T60 13H T83



13. REVOCATION 12H TIO6 13H TIO 13H TIO