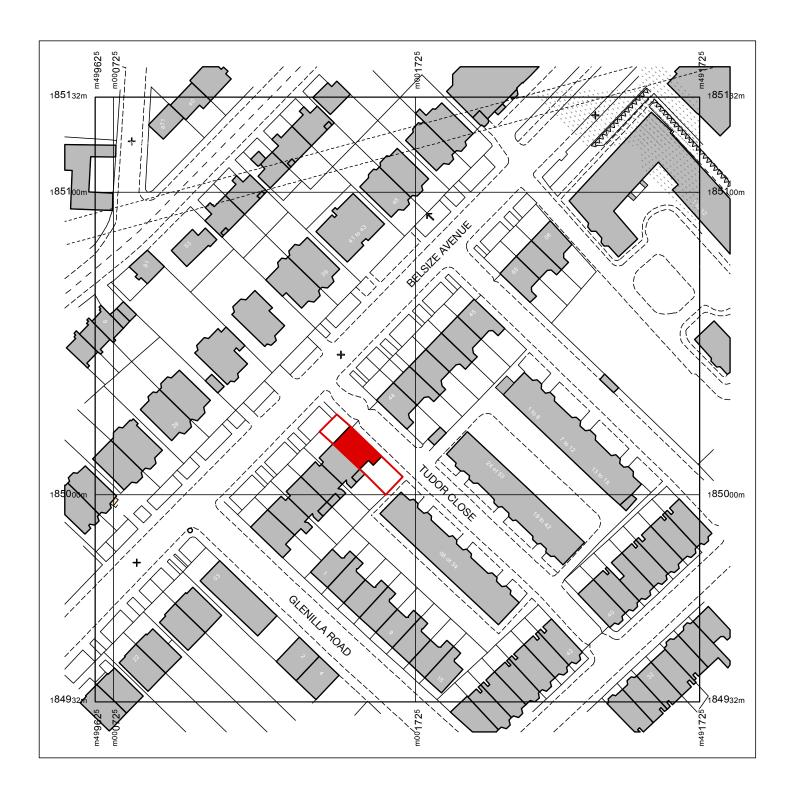


OS Sitemap^D



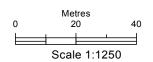
Produced 29.03.2011 from the Ordnance Survey National Geographic Database and incorporating surveyed revision available at this date. D Crown Copyright 2011.

Reproduction in whole or part is prohibited without the prior permission of Ordnance Survey.

Ordnance Survey, the OS Symbol and OS Sitemap are registered trademarks of Ordnance Survey, the national mapping agency of Great Britain.

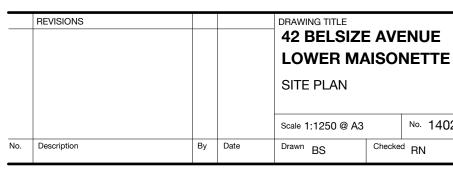
The representation of a road, track or path is no evidence of a right of way.

The representation of features as lines is no evidence of a property boundary.



Supplied by: Outlet User Serial number: 00007300 Centre coordinates: 527094 185031.5

Further information can be found on the OS Sitemap Information leaflet or the Ordnance Survey web site: www.ordnancesurvey.co.uk



NOTE: DO NOT SCALE OFF THIS DRAWING CONTRACTOR TO VERIFY ALL DIMENSIONS ON SITE CROSS REFER TO ALL RELEVANT SPECIFICATIONS, SCHEDULES, DETAILS AND CONSULTANTS DRAWINGS THIS DRAWING IS BASED ON SURVEY INFORMATION BY OTHERS

^{№.} 1402_E01		
Checked RN		^{Date} 08.05.14

