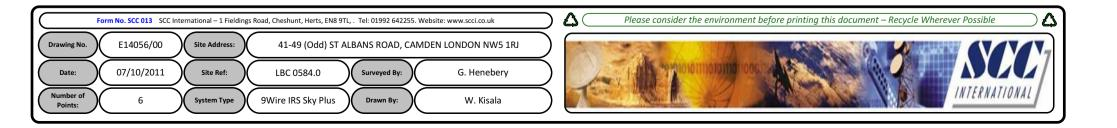
00. INDEX

Drawing Number	Drawing Title	Description
E14056/00	Index	Index of Drawings.
E14056/01	Location Plan	Scale 1:1250 at A4.
E14056/02	Block Plan	Photo of Site from above.
E14056/03	Roof Plan	Drawing of block from above, showing equipment positions.
E14056/04	North Elevation 1	Main dropping location of cables and loom sizes.
E14056/05	North East Elevation	Description and location of the antenna and dishes + mounting and measurements.
E14056/06	North Elevation 2	Description of Cable routes, loom sizes and entry points.
E14056/07	Existing Equipments	Description, location and view of the existing equipment on site before install.
E14056/08	Antenna, Dish Sizes & Typical Mounting Heights	Antenna and Dishes description + mounting, position and height.



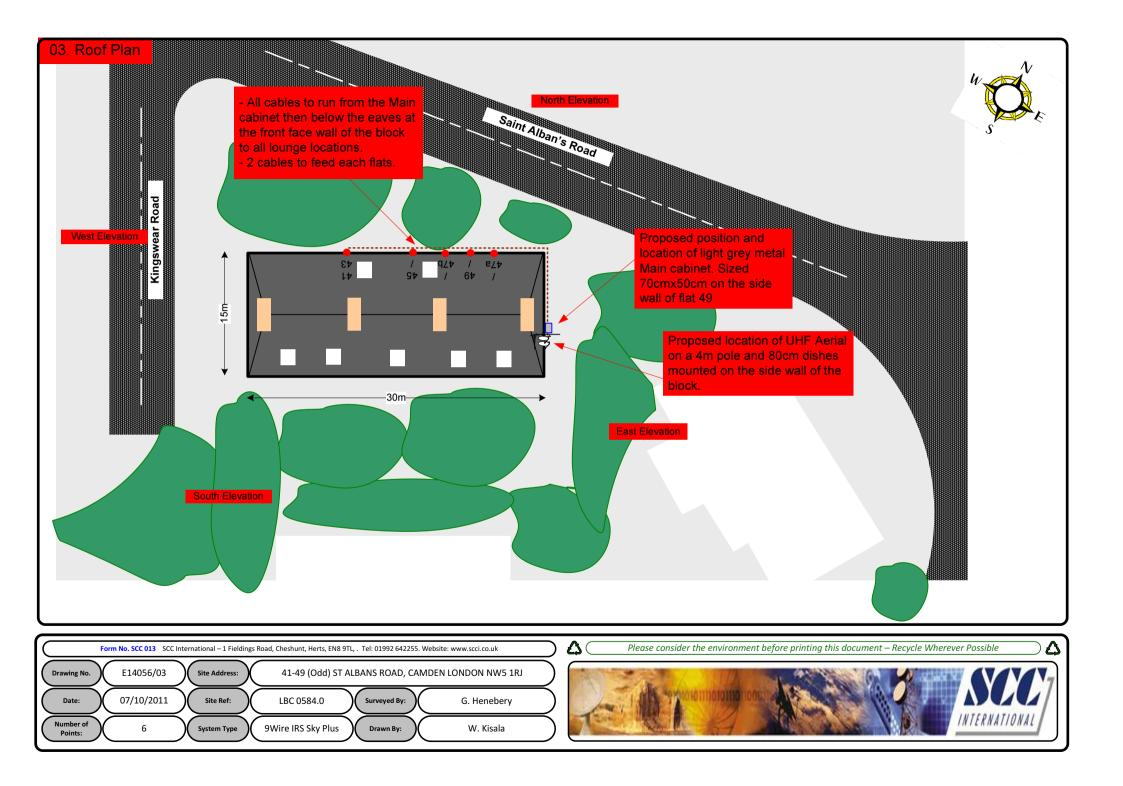






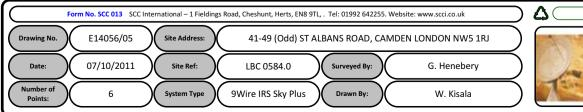
Please consider the environment before printing this document – Recycle Wherever Possible

Δ





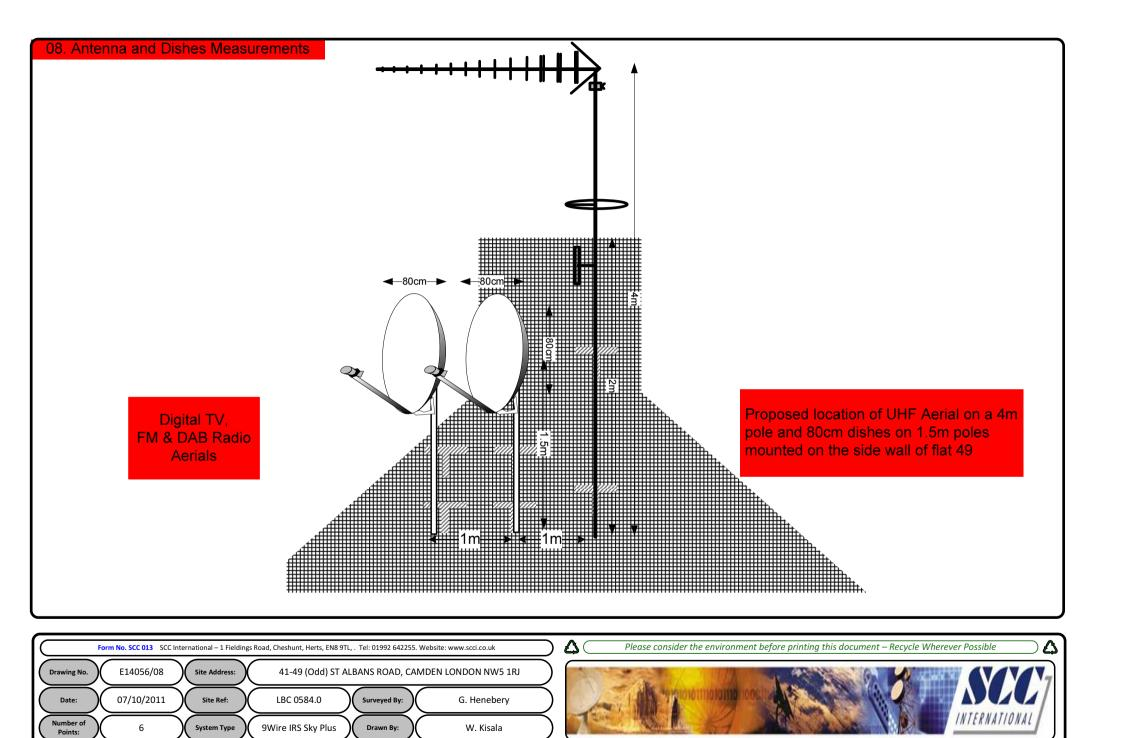












6

System Type

Drawn By:

W. Kisala