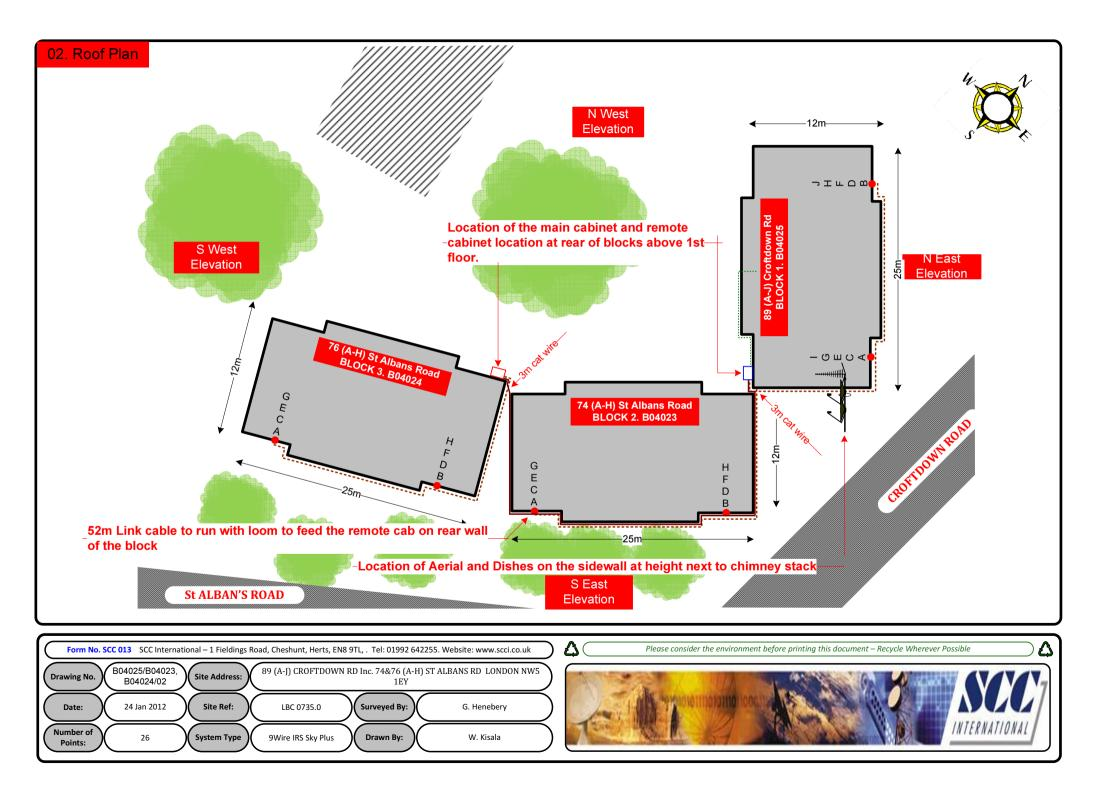
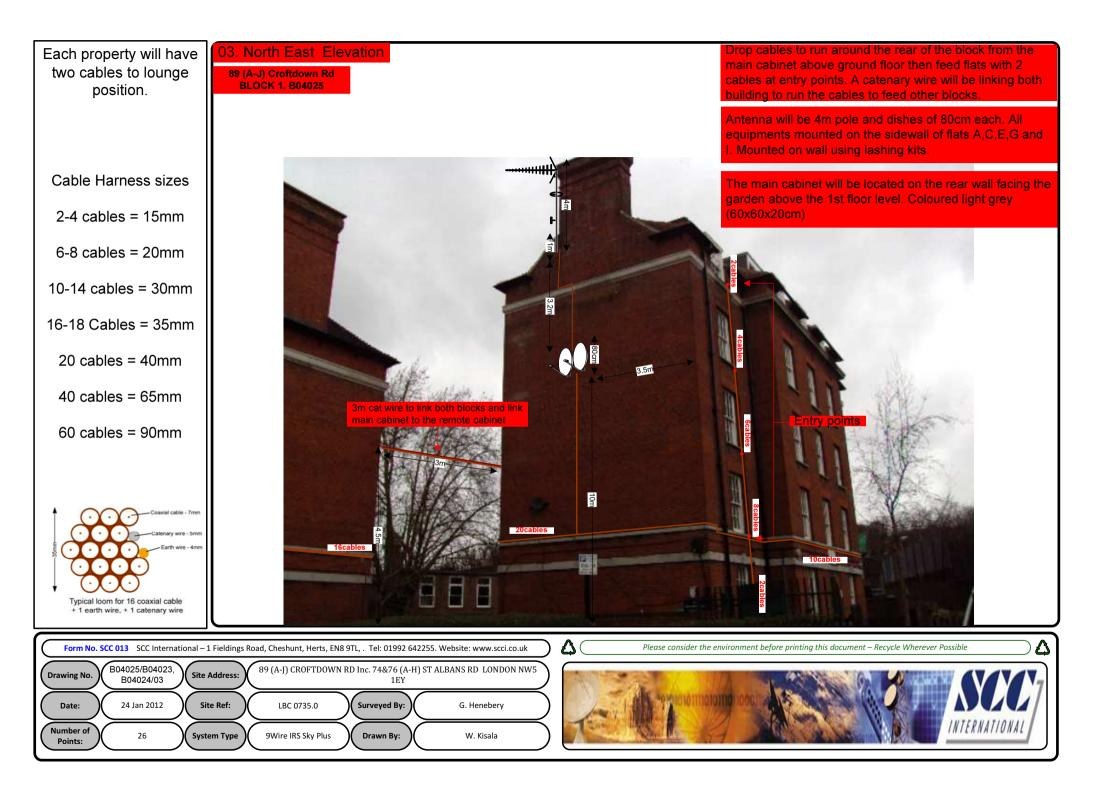
00. INDEX


Drawing Number	Drawing Title	Description
B04025, B04023. B0424/00	Index	Index of Drawings.
B04025, B04023. B0424/01	Location Plan	Scale 1:1250 at A4.
B04025, B04023. B0424/02	Roof Plan	Drawing of block from above, showing equipment positions.
B04025, B04023. B0424/03	North east Elevation	Description and location of the antenna and dishes + mounting and measurements
B04025, B04023. B0424/04	South East Elevation 1	Description of Cable routes, loom sizes and entry points.
B04025, B04023. B0424/05	South East Elevation 2	Description of Cable routes, loom sizes and entry points.
B04025, B04023. B0424/06	South East Elevation 3	Description of Cable routes, loom sizes and entry points.
B04025, B04023. B0424/07	North West Elevations	Description of Cable routes, loom sizes and entry points. Description of both cabinet, mounting and measurements
B04025, B04023. B0424/08	Existing Equipments	Description, location and view of the existing equipment on site before install.
B04025, B04023. B0424/09	Antenna, Dish Sizes & Typical Mounting Heights	Sketch of the Antenna and Dishes + mounting, position and height.

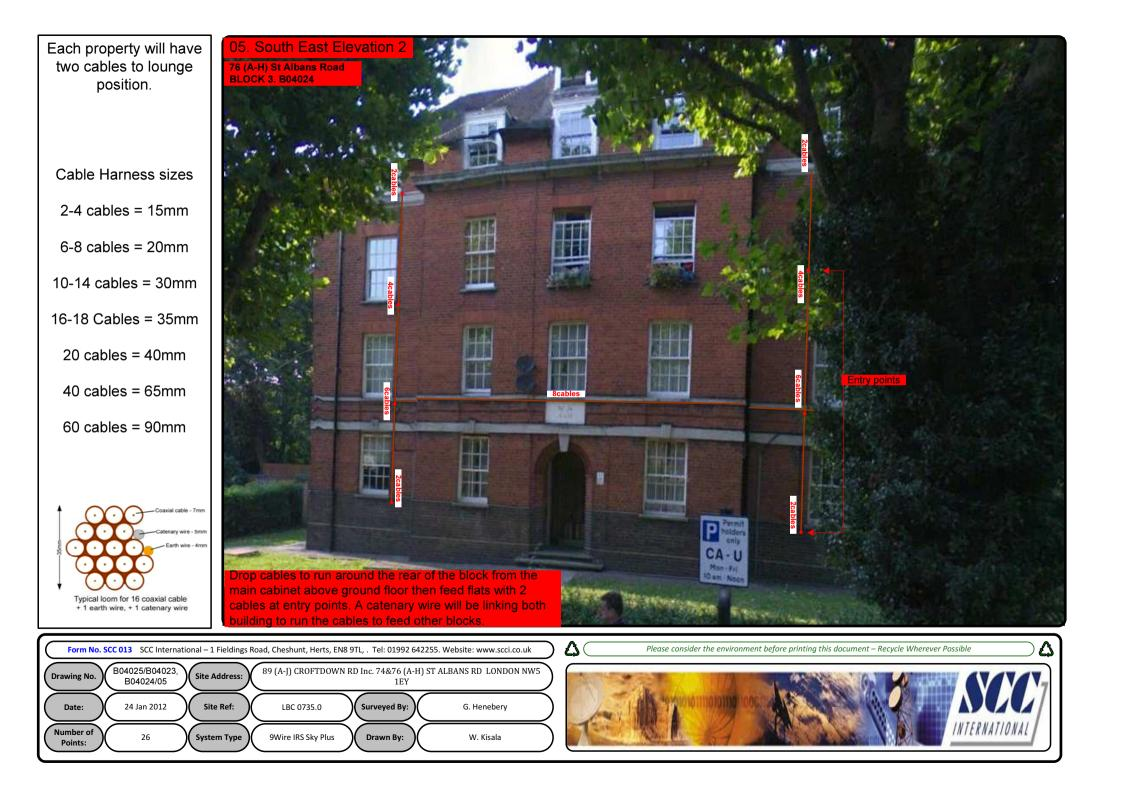



۵

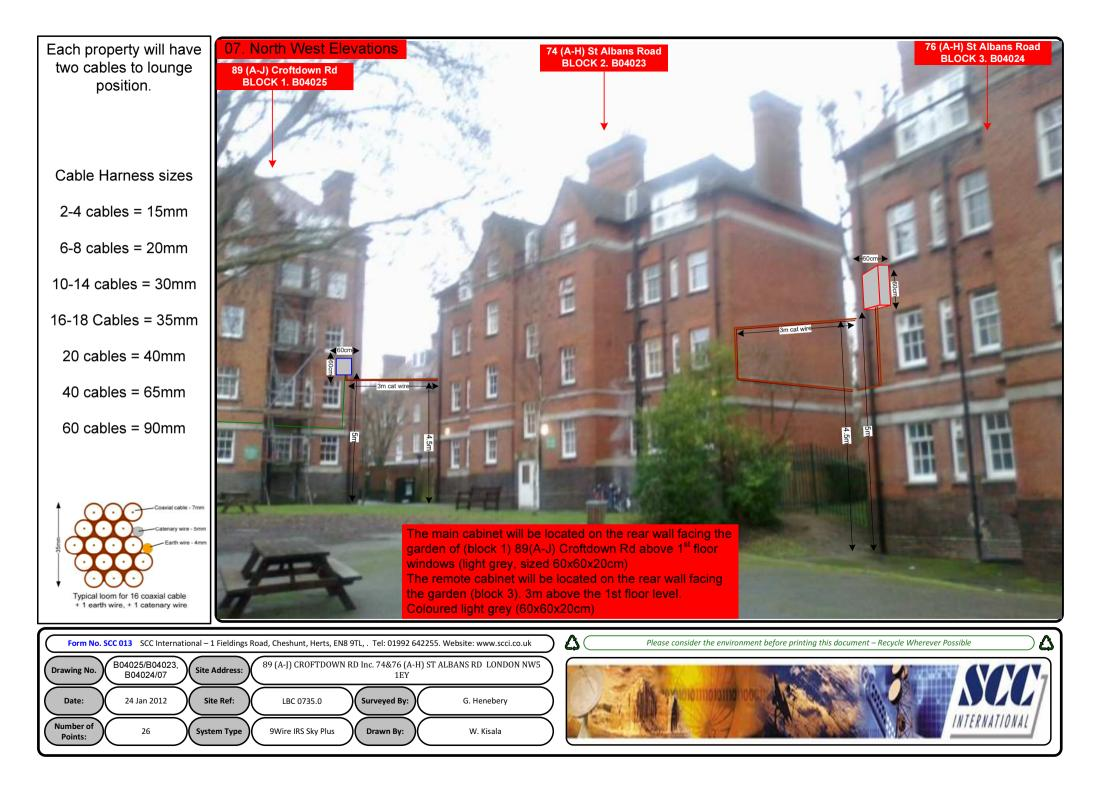
















Antenna will be 4m pole and dishes of 80cm each. All equipments mounted on the sidewall of flats A,C,E,G and I Using lashing kits.

Note that the line of site can only be obtained on the present location (89 [A-J] Croftdown Rd BLOCK 1. B04025) the equipment wont be able to be installed on lolly pop due to trees and length on the blocks.

