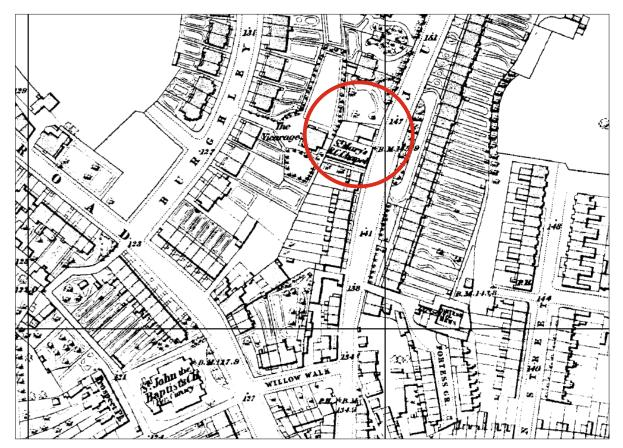
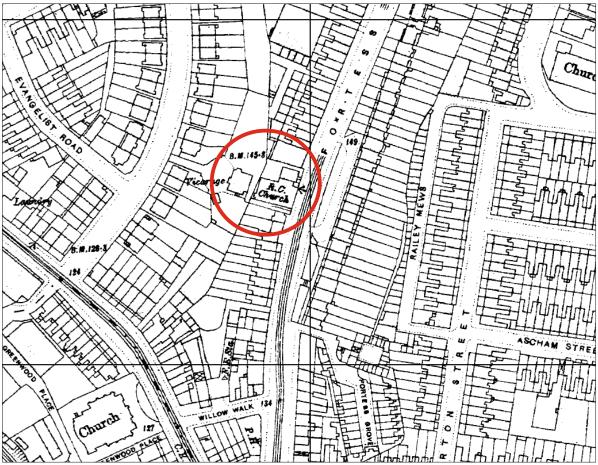
APPENDIX 1: Historic Maps



Appendix 1.1: 1873 Ordnance Survey Map



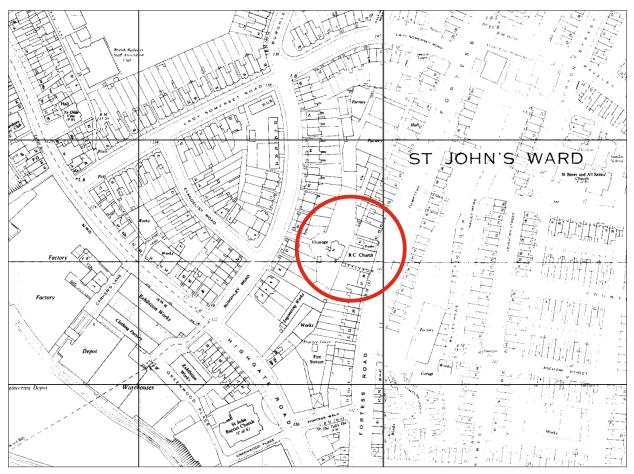
Appendix 1.2: 1916 Ordnance Survey Map

Heritage Statement

41 Fortress Road, Kentish Town,
CamdenOn behalf of Mr. Massoud
Tabarrok



Appendix 1.3: 1936 Ordnance Survey Map



Appendix 1.4: 1970 Ordnance Survey Map

Heritage Statement

41 Fortress Road, Kentish Town, On behalf Camden Tabarrok

On behalf of Mr. Massoud Tabarrok

APPENDIX 2: Photographs October 2012



Appendix 2.1: Front Elevation



Appendix 2.2: Looking south down Fortress Road



Appendix 2.3: No.41 and 43 Fortress Road

41 Fortress Road, Kentish Town, Camden On behalf of Mr. Massoud Tabarrok



Appendix 2.4: Front light well



Appendix 2.6: Rear elevation (west side) with new development replacing church



Appendix 2.5: Existing side in fill



Appendix 2.7: Rear elevation with 1960s and later fenestration



Appendix 2.8: Existing rear elevation of no interest



Appendix 2.9: View to the rear from exiting in fill extension



Appendix 2.10: View from Burghley Road looking towards the rear of buildings on Fortress Road