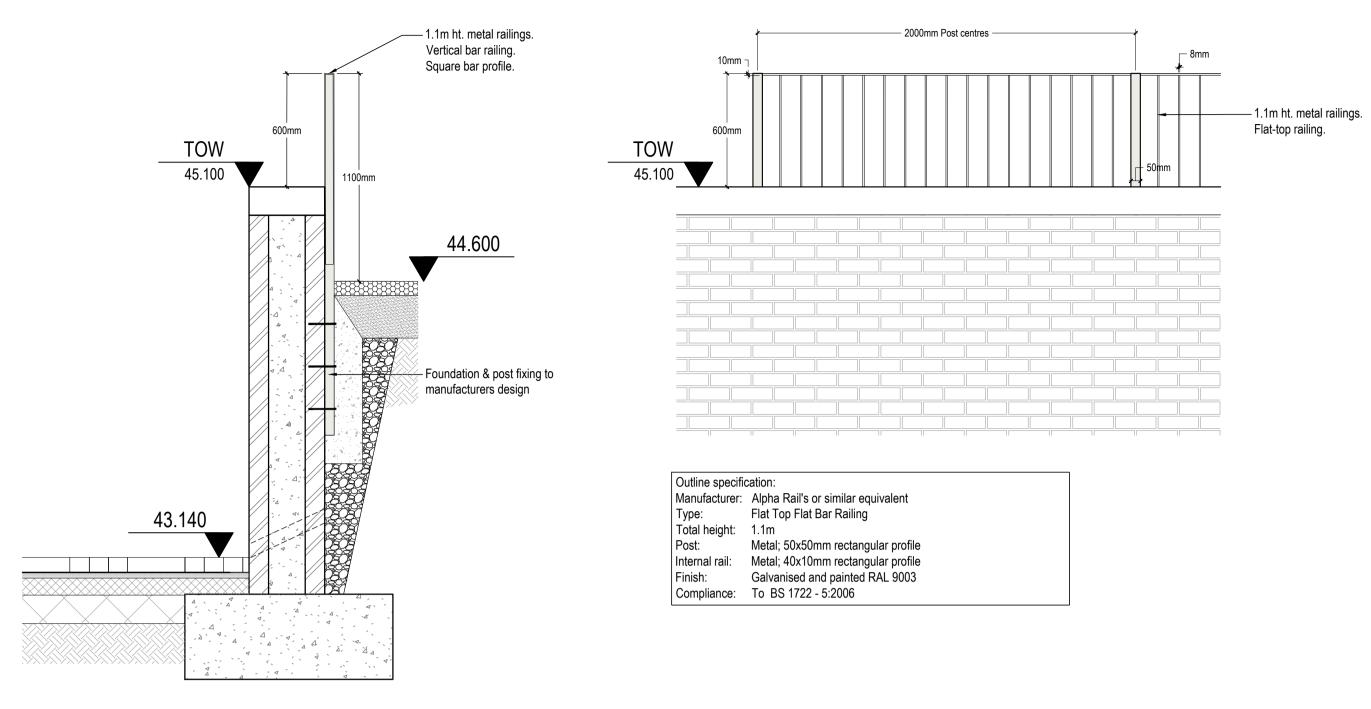
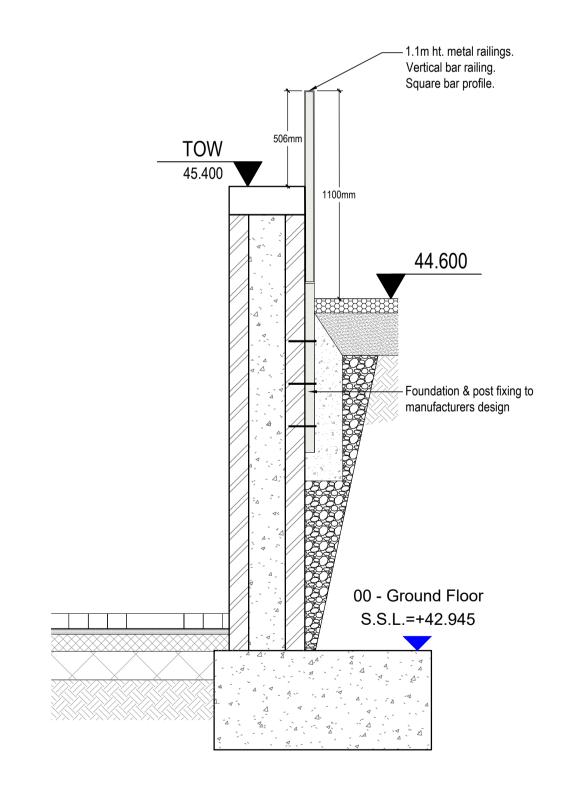
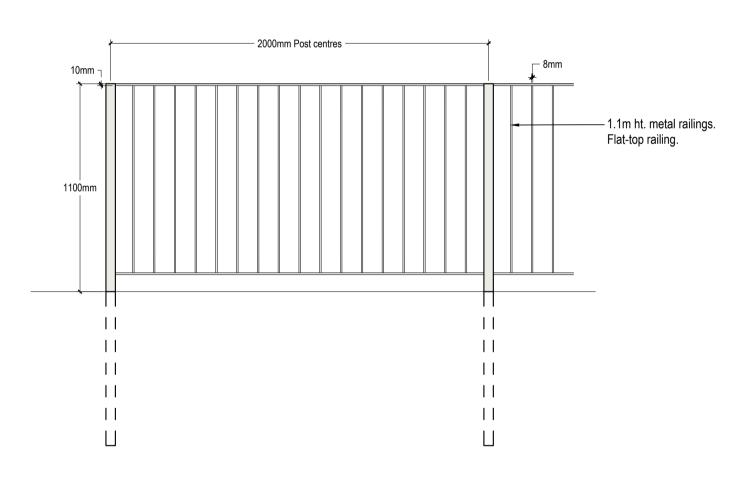


DEPTH SECTION BALUSTRADE TO RETAINING WALL TYPICAL SECTION 1:2



03 BASLUTRADE TO RETAINING WALL TYPICAL SECTION 1:20





0m 1m

 All dimensions in millimetres unless otherwise indicated. All levels in metres relative to Ordnance Datum and are positive (AOD) unless otherwise indicated.

Figure dimensions only to be taken from this drawing, do not scale except for planning purposes. Dimensions to be checked on site.

 For civil and structural matters including existing and proposed services, sub-base construction and site structures (including retaining walls over 900mm height) refer to information by others.

The original version of this drawing was produced in colour - monochrome copies should not be relied upon to accurately reflect all drawing elements.

The limits shown by the drawing, including the height and depth of the works, are not to be interpreted as limiting the obligations of the contractor under contract.

C03 11.03.25 NC AS Titles amended
C02 25.02.25 AS AS Scale bar added
C01 18.12.24 AS AG Stage 5 issue
rev. date by chk notes

Camden Road Hostel

Landscape Details

status Stage 5

no

123007-TFC-CA-XX-DR-L-4004

references

scale @ A1 1:20 & 1:5

suitability

