

March 2025





IR01 - 10766 - VERTEX 10766_Camden_Lock_MASTER.dwg RECEIVED 12.04.16

IR02 - 10766 - BARRATT Floor Plans.pdf RECEIVED 12.04.16

IR03 - 10766 - FINDMAPS MasterMap OS.dwg RECEIVED 12.04.16

IR65 - 10766 - CONSENTED MODELS RECEIVED 15.06.20

IR92 - 107 - ST GEORGE MASSING (Blocks C-D-E1-E2-F) RECEIVED 04.02.2025

ALL INFORMATION DISPLAYED IS SUBJECT TO A COMPLETE VERIFIABLE SITE SURVEY BEING UNDERTAKEN, GIA TAKES NO RESPONSIBILITY ON THE ACCURACY OR RELIABILITY OF THE DISPLAYED DATA SINCE A VERIFIED SITE SURVEY WAS NOT MADE AVAILABLE PRIOR TO THE GENERATION OF SUCH INFORMATION.

PROPOSED SCHEME SHOWN IN TEAL

N.B. DO NOT SCALE OFF THIS DRAWING

PROJECT:

5 CHALK FARM ROAD

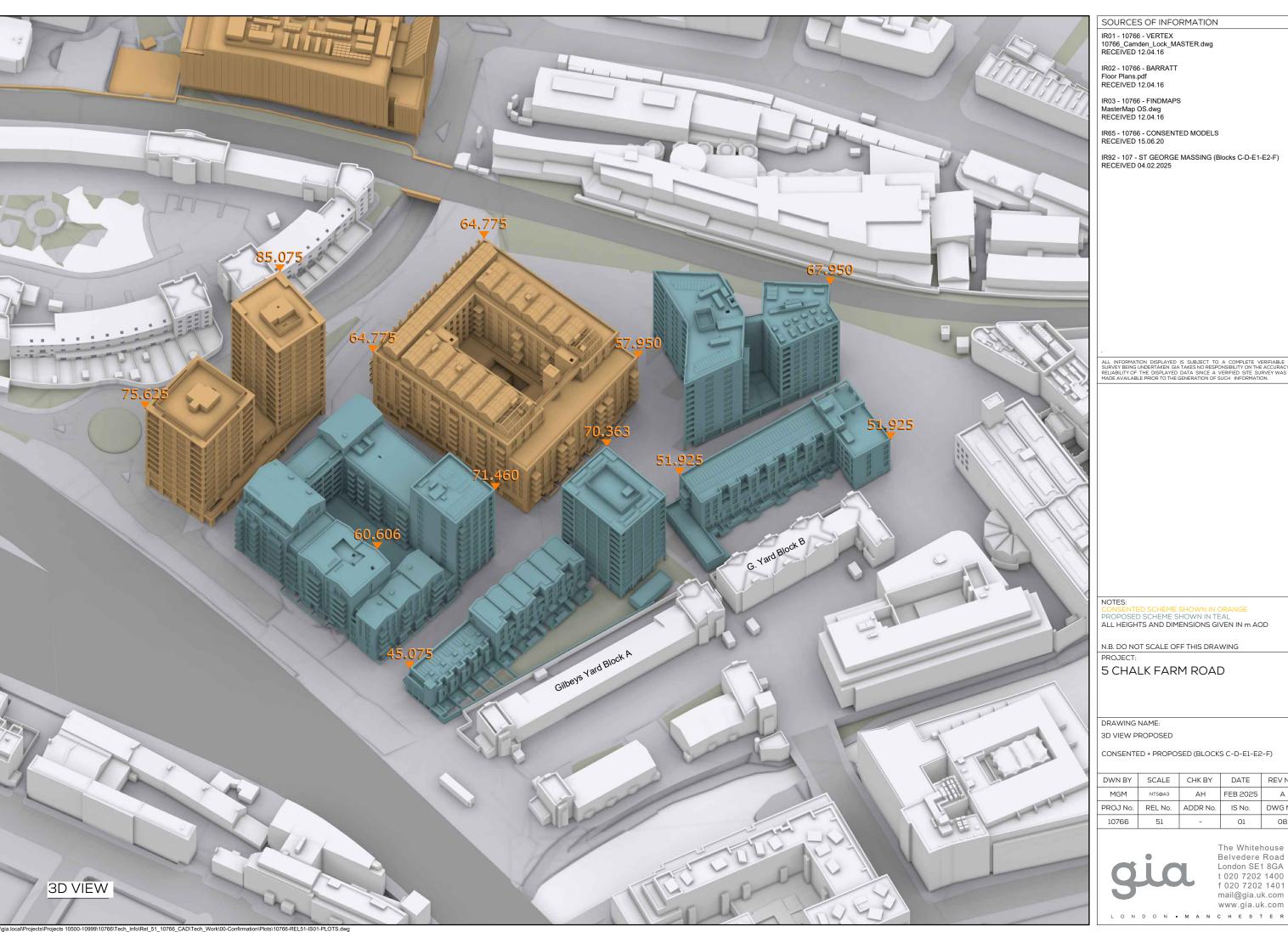
DRAWING NAME:

PLAN VIEW PROPOSED

CONSENTED + PROPOSED (BLOCKS C-D-E1-E2-F)

DWN BY	SCALE	CHK BY	DATE	REV No.
MGM	Custom@A3	АН	FEB 2025	А
PROJ No.	REL No.	ADDR No.	IS No.	DWG No.
10766	51	-	01	07





IR01 - 10766 - VERTEX 10766_Camden_Lock_MASTER.dwg RECEIVED 12.04.16

IR02 - 10766 - BARRATT Floor Plans.pdf RECEIVED 12.04.16

IR03 - 10766 - FINDMAPS MasterMap OS.dwg RECEIVED 12.04.16

IR65 - 10766 - CONSENTED MODELS RECEIVED 15.06.20

IR92 - 107 - ST GEORGE MASSING (Blocks C-D-E1-E2-F) RECEIVED 04.02.2025

ALL INFORMATION DISPLAYED IS SUBJECT TO A COMPLETE VERIFIABLE SITE SURVEY BEING UNDERTAKEN, GIA TAKES NO RESPONSIBILITY ON THE ACCURACY OR RELIABILITY OF THE DISPLAYED DATA SINCE A VERIFIED SITE SURVEY WAS NOT MADE AVAILABLE PRIOR TO THE GENERATION OF SUCH. INFORMATION.

CONSENTED SCHEME SHOWN IN ORANGE
PROPOSED SCHEME SHOWN IN TEAL
ALL HEIGHTS AND DIMENSIONS GIVEN IN m AOD

N.B. DO NOT SCALE OFF THIS DRAWING

PROJECT:

5 CHALK FARM ROAD

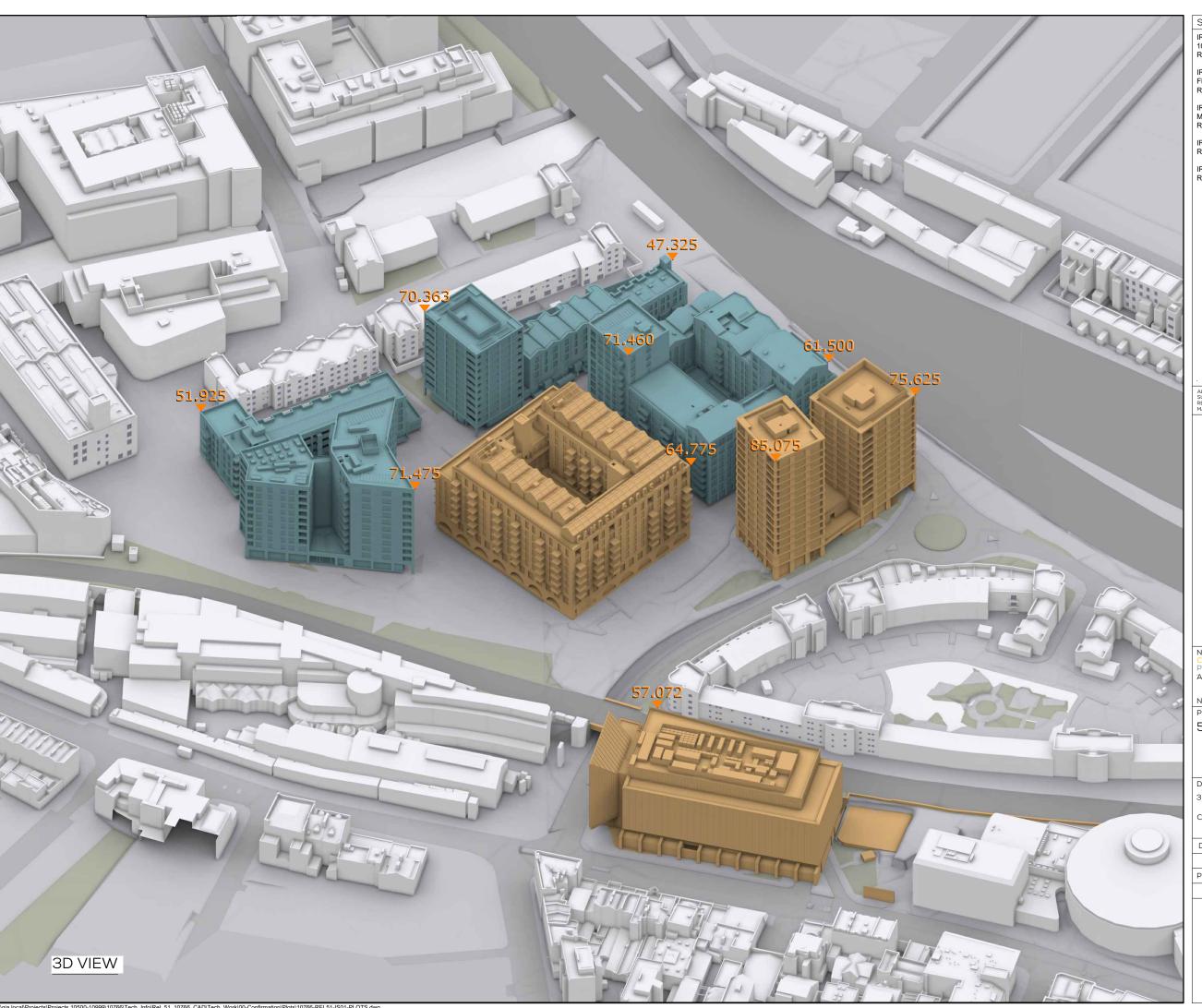
DRAWING NAME:

3D VIEW PROPOSED

CONSENTED + PROPOSED (BLOCKS C-D-E1-E2-F)

DWN BY	SCALE	CHK BY	DATE	REV No.
MGM	NTS@A3	АН	FEB 2025	А
PROJ No.	REL No.	ADDR No.	IS No.	DWG No.
10766	51		01	08





IR01 - 10766 - VERTEX 10766_Camden_Lock_MASTER.dwg RECEIVED 12.04.16

IR02 - 10766 - BARRATT Floor Plans.pdf RECEIVED 12.04.16

IR03 - 10766 - FINDMAPS MasterMap OS.dwg RECEIVED 12.04.16

IR65 - 10766 - CONSENTED MODELS RECEIVED 15.06.20

IR92 - 107 - ST GEORGE MASSING (Blocks C-D-E1-E2-F) RECEIVED 04.02.2025

ALL INFORMATION DISPLAYED IS SUBJECT TO A COMPLETE VERIFIABLE SITE SURVEY BEING UNDERTAKEN, GIA TAKES NO RESPONSIBILITY ON THE ACCURACY OR RELIABILITY OF THE DISPLAYED DATA SINCE A VERIFIED SITE SURVEY WAS NOT MADE AVAILABLE PRIOR TO THE GENERATION OF SUCH. INFORMATION.

NOTES:

NOTES:
CONSENTED SCHEME SHOWN IN ORANGE
PROPOSED SCHEME SHOWN IN TEAL
ALL HEIGHTS AND DIMENSIONS GIVEN IN m AOD

N.B. DO NOT SCALE OFF THIS DRAWING

PROJECT:

5 CHALK FARM ROAD

DRAWING NAME:

3D VIEW PROPOSED

CONSENTED + PROPOSED (BLOCKS C-D-E1-E2-F)

DWN BY	SCALE	CHK BY	DATE	REV No.
MGM	NTS@A3	АН	FEB 2025	А
PROJ No.	REL No.	ADDR No.	IS No.	DWG No.
10766	51	-	01	09

L O N D O N • M A N C H E S T E R







IR01 - 10766 - VERTEX 10766_Camden_Lock_MASTER.dwg RECEIVED 12.04.16

IR02 - 10766 - BARRATT Floor Plans.pdf RECEIVED 12.04.16

IR03 - 10766 - FINDMAPS MasterMap OS.dwg RECEIVED 12.04.16

IR65 - 10766 - CONSENTED MODELS RECEIVED 15.06.20

IR92 - 107 - ST GEORGE MASSING (Blocks C-D-E1-E2-F)

ALL INFORMATION DISPLAYED IS SUBJECT TO A COMPLETE VERIFIABLE SITE SURVEY BEING UNDERTAKEN, GIA TAKES NO RESPONSIBILITY ON THE ACCURACY OR RELIABILITY OF THE DISPLAYED DATA SINCE A VERIFIED SITE SURVEY WAS NOT MADE AVAILABLE PRIOR TO THE GENERATION OF SUCH INFORMATION.

N.B. DO NOT SCALE OFF THIS DRAWING

PROJECT:

5 CHALK FARM ROAD

DRAWING NAME:

PLAN VIEW CONSENTED

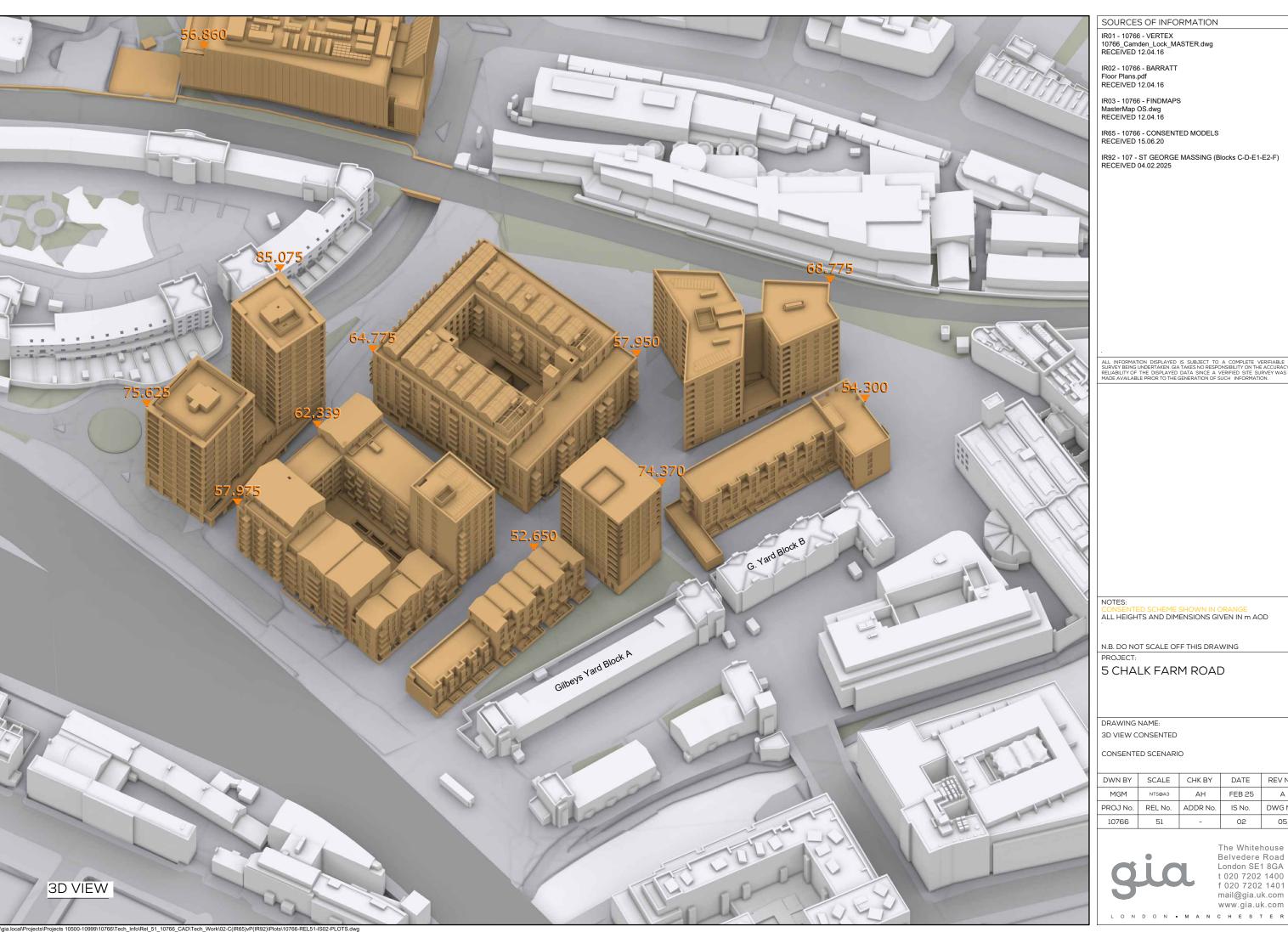
CONSENTED SCENARIO

DWN BY	SCALE	CHK BY	DATE	REV No.
MGM	Custom@A3	AH	FEB 25	А
PROJ No.	REL No.	ADDR No.	IS No.	DWG No.
10766	51	-	02	04



The Whitehouse Belvedere Road London SE1 8GA t 020 7202 1400 f 020 7202 1401 mail@gia.uk.com www.gia.uk.com

L O N D O N • M A N C H E S T E R



IR01 - 10766 - VERTEX 10766_Camden_Lock_MASTER.dwg RECEIVED 12.04.16

IR02 - 10766 - BARRATT Floor Plans.pdf RECEIVED 12.04.16

IR03 - 10766 - FINDMAPS MasterMap OS.dwg RECEIVED 12.04.16

IR65 - 10766 - CONSENTED MODELS RECEIVED 15.06.20

IR92 - 107 - ST GEORGE MASSING (Blocks C-D-E1-E2-F) RECEIVED 04.02.2025

ALL INFORMATION DISPLAYED IS SUBJECT TO A COMPLETE VERIFIABLE SITE SURVEY BEING UNDERTAKEN, GIA TAKES NO RESPONSIBILITY ON THE ACCURACY OR RELIABILITY OF THE DISPLAYED DATA SINCE A VERIFIED SITE SURVEY WAS NOT MADE AVAILABLE PRIOR TO THE GENERATION OF SUCH. INFORMATION.

ALL HEIGHTS AND DIMENSIONS GIVEN IN m AOD

N.B. DO NOT SCALE OFF THIS DRAWING

PROJECT:

5 CHALK FARM ROAD

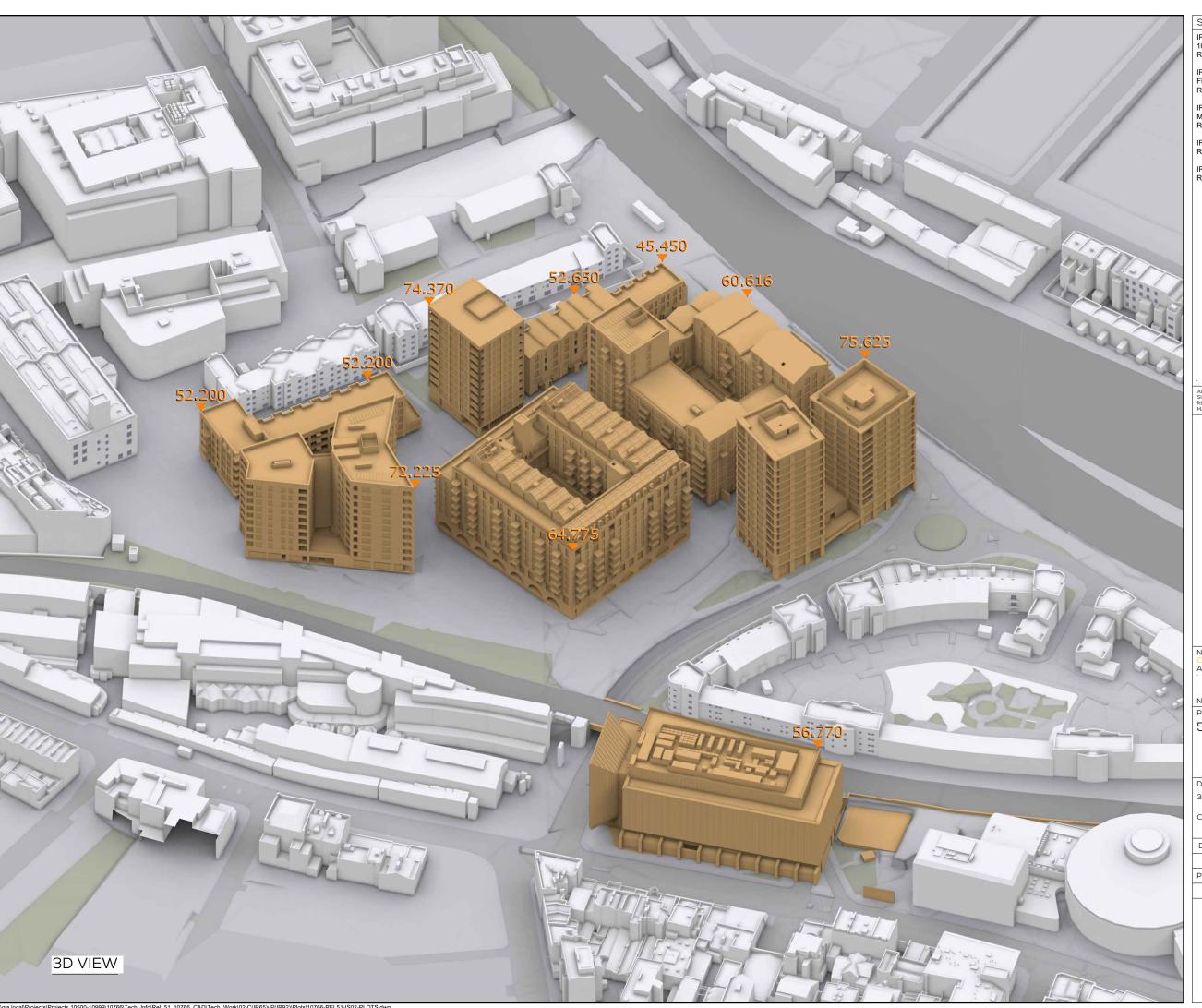
DRAWING NAME:

3D VIEW CONSENTED

CONSENTED SCENARIO

DWN BY	SCALE	CHK BY	DATE	REV No.
MGM	NTS@A3	АН	FEB 25	А
PROJ No.	REL No.	ADDR No.	IS No.	DWG No.
10766	51	-	02	05





IR01 - 10766 - VERTEX 10766_Camden_Lock_MASTER.dwg RECEIVED 12.04.16

IR02 - 10766 - BARRATT Floor Plans.pdf RECEIVED 12.04.16

IR03 - 10766 - FINDMAPS MasterMap OS.dwg RECEIVED 12.04.16

IR65 - 10766 - CONSENTED MODELS RECEIVED 15.06.20

IR92 - 107 - ST GEORGE MASSING (Blocks C-D-E1-E2-F) RECEIVED 04.02.2025

ALL INFORMATION DISPLAYED IS SUBJECT TO A COMPLETE VERIFIABLE SITE SURVEY BEING UNDERTAKEN, GIA TAKES NO RESPONSIBILITY ON THE ACCURACY OR RELIABILITY OF THE DISPLAYED DATA SINCE A VERIFIED SITE SURVEY WAS NOT MADE AVAILABLE PRIOR TO THE GENERATION OF SUCH INFORMATION.

NOTES:

ALL HEIGHTS AND DIMENSIONS GIVEN IN m AOD

N.B. DO NOT SCALE OFF THIS DRAWING

PROJECT:

5 CHALK FARM ROAD

DRAWING NAME:

3D VIEW CONSENTED

CONSENTED SCENARIO

DWN BY	SCALE	CHK BY	DATE	REV No.
MGM	NTS@A3	AH	FEB 25	А
PROJ No.	REL No.	ADDR No.	IS No.	DWG No.
10766	51	-	02	06

L O N D O N • M A N C H E S T E R

