


Existing Ground Floor Hard & Soft Landscaping Plan

This drawing is t time should any or copied withou (Design Copyrig) This drawing mu that for which it liability for any e Drawings only to purposes, all dir drawings subject Notes:	portion ut the pent nt Act 19 ust not b was pro errors or b be scal nension	of this draw rmission of (68) e used for p vided. It is omissions. ed for plan s to be chec	ving be re f the Archi ourposes supplied v ning appli cked on si	produced itect other thar vithout cation te. All	1
1 0	1)	2	3	4	5 m
					\rightarrow

Combined footprint and hard landscaping - 379.02m²





16 lambton place notting hill london w112sh t 02072293125
f 02072293257
e info@wolffarchitects.co.uk

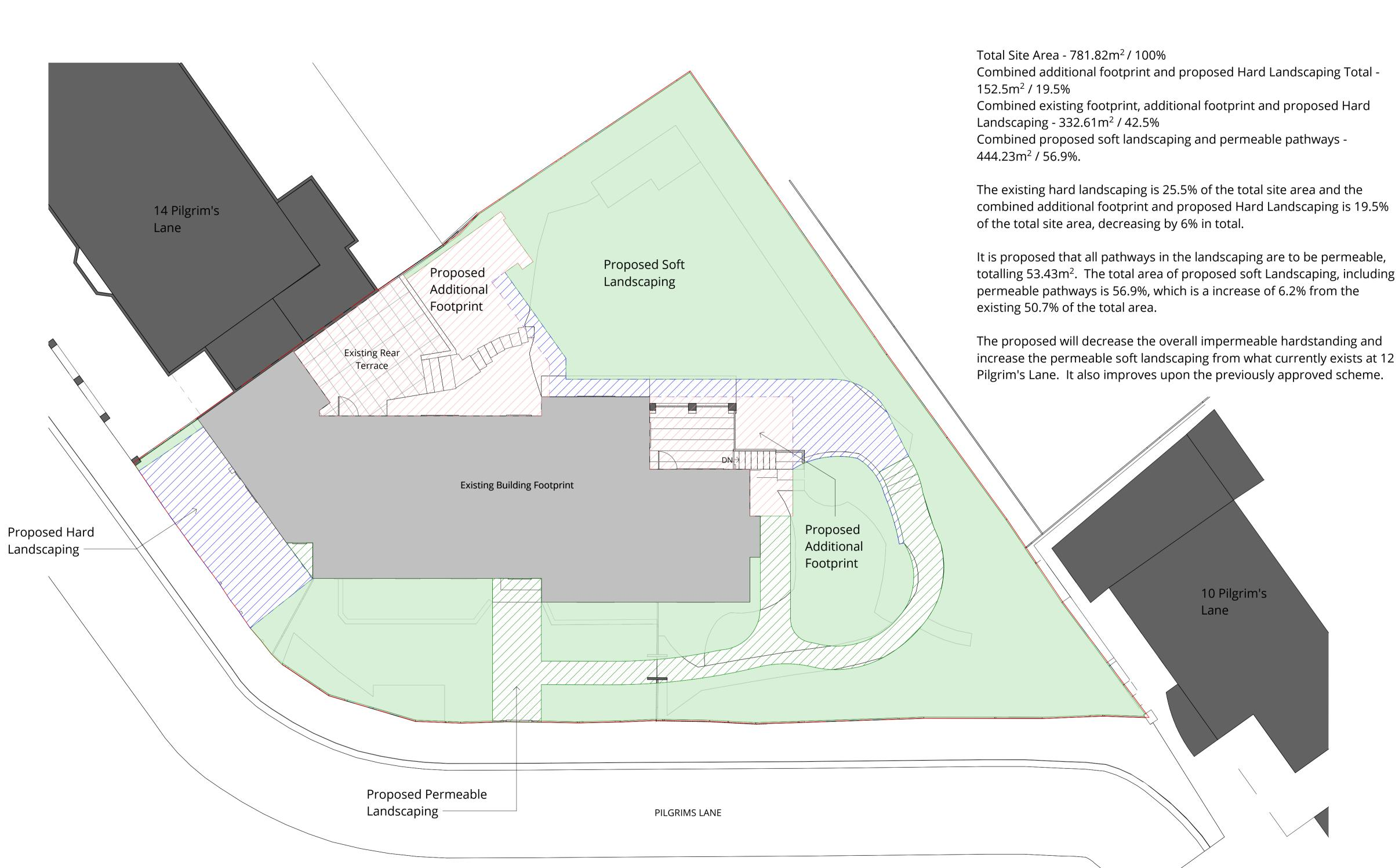
status: CONSTRUCTION

project: 12 Pilgrim's Lane Hampstead, London NW3 1SN

drawing title:

Existing Site Landscaping Plan

scale: date: 1 : 100 11/19/21 dwg no: rev no: 2160-PL1-180 0



Proposed Ground Floor Hard & Soft Landscaping Plan 1:100

This drawing is protected under Copyright and at no time should any portion of this drawing be reproduced or copied without the permission of the Architect (Design Copyright Act 1968) This drawing must not be used for purposes other than that for which it was provided. It is supplied without liability for any errors or omissions. Drawings only to be scaled for planning application purposes, all dimensions to be checked on site. All drawings subject to Statutory Authority Approval. Notes: 1 0 1 2 3 4 5 SCALE 1:100 m

m
)



Extent of 12 Pilgrim's Lane Building Footprint **180.11m²**

Proposed Additional Footprint **91.24m²**

Proposed Hard Landscaping $\overline{}$ Area Total **61.26m²**




Proposed Soft Landscaping Area Total **390.80m²**



Proposed Permeable Landscaping Area Total **53.43m²**







16 lambton place notting hill london w112sh t 02072293125
f 02072293257 e info@wolffarchitects.co.uk

status: CONSTRUCTION

project: **12 Pilgrim's Lane** Hampstead, London NW3 1SN

drawing title:

Extent of Proposed Site Landscaping Plan

date: 09/03/24	scale:
dwg no:	rev no: