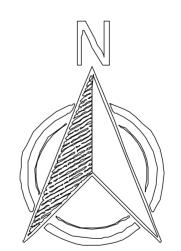


01856 898 022 www.UKPlanningMaps.com



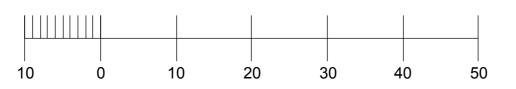



Produced on 17 June 2024 from the Ordnance Survey National Geographic Database and incorporating surveyed revision available at this date.

This map shows the area bounded by 528867 185971,528967 185971,528967 186071,528867 186071,528867 185971

Crown copyright and database rights 2024 OS 100054135. Supplied by copla ltd trading as UKPlanningMaps.com a licensed Ordnance Survey partner (OS 100054135).

Data licence expires 17 June 2025. Unique plan reference: v1f//1113183/1498038





NOTES:

client

SIMON GROSVENOR

29 SPENCER RISE

27 SI EN CENTRISE

drawing title

LOCATION MAP

scale	date
1:500 @A2	15.10.24
drawn by	drawing no.
MB	SG/02

This drawing remains the property of FIXATED LTD and should not be reproduced in part or whole without written permission. This drawing should not be scaled. The contractor is to verify all dimensions and conditions on size. If in doubt ask, Drawing Copyright retained by FIXATED LTD.

All dims in mm unless otherwise stated

FIXATED LTD 3 COSTA STREET LONDON SEI5 4PE T.07776283120 mikail@fixateddesign .co.uk

