View B14 Euston Road, at Old Marylebone Road

D27332x50 / 24mm / 14/02/23 / 14:10

Cumulative



. 24mm – 36.9°

35mm – 27.2°

50mm – 19.8°

TYPE 3 VISUALISATION

1 100

Image scalling factor = 37% at A3, 105% at A0

50mm – 19.8°

35mm – 27.2°







View B15 Russell Square

D27372 / 24mm / 15/02/23 / 11:43

Existing

View location









View B15 Russell Square

D27372 / 24mm / 15/02/23 / 11:43

Proposed



Image scalling factor = 37% at A3, 105% at A0

50mm – 19.8°





View B15 Russell Square

D27372 / 24mm / 15/02/23 / 11:43

Cumulative





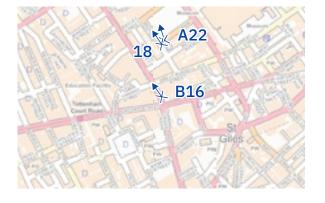


Tottenham Court Road, at The Dominion Theatre

D27381 / 24mm / 19/02/23 / 10:35

Existing









Tottenham Court Road, at The Dominion Theatre

D27381 / 24mm / 19/02/23 / 10:35

Proposed



. 24mm – 36.9° 35mm – 27.2°

50mm – 19.8°



Image scalling factor = 37% at A3, 105% at A0

SNE

50mm – 19.8°

35mm – 27.2°

С





View B16 Tottenham Court Road, at The Dominion Theatre

D27381 / 24mm / 19/02/23 / 10:35

Cumulative



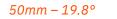
. 24mm – 36.9° 35mm – 27.2°

50mm – 19.8°



Image scalling factor = 37% at A3, 105% at A0

SME



35mm – 27.2°

С






View B17 Tottenham Court Road, at Howland Street

D27376 / 24mm / 15/02/23 / 14:34

Existing







. 24mm – 36.9°

35mm – 27.2°

50mm – 19.8°






View B17 Tottenham Court Road, at Howland Street

D27376 / 24mm / 15/02/23 / 14:34

Proposed








View B17 Tottenham Court Road, at Howland Street

D27376 / 24mm / 15/02/23 / 14:34

Cumulative



. 24mm – 36.9°

35mm – 27.2°

50mm – 19.8°

50mm – 19.8°

35mm – 27.2°





Camden High Street at the Cobden Statue, junction with Hampstead Road - west pavement

D27334 / 24mm / 14/02/23 / 10:15

Existing







Image scalling factor = 37% at A3, 105% at A0

50mm – 19.8°



Camden High Street at the Cobden Statue, junction with Hampstead Road - west pavement

D27334 / 24mm / 14/02/23 / 10:15

Proposed



Image scalling factor = 37% at A3, 105% at A0



Camden High Street at the Cobden Statue, junction with Hampstead Road - west pavement

D27334 / 24mm / 14/02/23 / 10:15

Cumulative



Image scalling factor = 37% at A3, 105% at A0



View B19 Barnard Park, north-east corner

D27346 / 24mm / 15/02/23 / 15:20

Existing







35mm – 27.2°

50mm – 19.8°

Image scalling factor = 37% at A3, 105% at A0

50mm – 19.8°

35mm – 27.2°





24mm – 36.9°

View B19 Barnard Park, north-east corner

D27346 / 24mm / 15/02/23 / 15:20

Proposed



. 24mm – 36.9° 35mm – 27.2°

50mm – 19.8°

Image scalling factor = 37% at A3, 105% at A0

50mm – 19.8°

35mm – 27.2°





24mm – 36.9°

View B19 Barnard Park, north-east corner

D27346 / 24mm / 15/02/23 / 15:20

Cumulative



. 24mm – 36.9° 35mm – 27.2°

50mm – 19.8°

Image scalling factor = 37% at A3, 105% at A0

50mm – 19.8°

35mm – 27.2°





24mm – 36.9°