

Proposal site (Reel Time) seen from the North across Euston Road (A501)



Reel Time (proposal site) - Euston Road/A501 is to the right, with St Pancras International just visible, Birkenhead Street is to the left



View South from pavement outside Kings Cross Station toward the frontage and units adjoining Reel Time (Reel Time is visible at the left end of the frontage)



View East along frontage adjoining the proposal site toward main junction of A501/A5203







## View across main junction (from near McDonald's) toward Reel Time - St Pancras International is visible to the right







View East along Euston Road toward main junction (Kings Cross Station to left, frontage and hotel adjoining the proposal site is to the right)



View from Birkenhead Street to junction and Kings Cross Station (Reel Time visible at left)



## View from pavement outside Reel Time (proposal site) toward main junction



# Kings Cross Station seen from frontage adjoining location site



St Pancras International junction and crossing (Kings Cross Station is to the right)

seen from frontage adjoining location site





View across junction toward Reel Time (proposal site) and St Pancras International


## View toward Kings Cross Station and McDonald's (advertised 24 hours)



## View from Grays Inn Road toward Kings Cross Station



# View along Pentonville Road toward Kings Cross Station



## 24 hour shop nearby along Pentonville Road

