

West Central Street - South West - Proposed Demolition Elevation



West Central Street - South East - Proposed Demolition Elevation

GENERAL NOTES:

NOTES

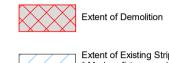
Existing drawings are for reference only - not for approval.

Planning Boundary shown is intended to align with proposed West End

Project kerb extents along High Holborn, and is based on available information as submitted.

Planning Boundary

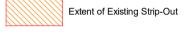




Extent of Existing Strip-out

* Modern fixtures and fittings are to be removed

** Modern floor finishes as part of strip-out, however existing slab structure to be retained except where noted. ***Historic details to be retained



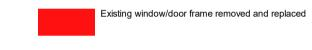
Extent of demolition/strip-out is unclear; further site

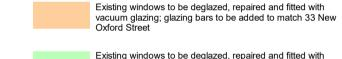


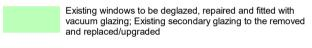
investigations are required











B 24.05.23 IM Issued for Planning
A 01.06.22 IM Issued for Planning Addendum
- 22.03.21 IM Issued for Planning

T 020 7703 3555

F 020 7703 3890

E info@dsdha.co.uk W www.dsdha.co.uk

Museum Street and West Central Street

London, WC1A 1JR

drawing title

WCS - Demolition Elevations - West Central Street

drawn	size	date	scale
Author	A1	22/03/21	1 : 100
drawing number			revision
arawing ma			164131011

295B_P10.401

REPORT DISCREPANCIES DO NOT SCALE FROM THIS DRAWING COPYRIGHT DSDHA USE LATEST REVISION CHECK DIMENSIONS ON SITE